#### PUBLIC NOTICE

#### AGENDA

#### LOCKHART CITY COUNCIL

#### TUESDAY, APRIL 7, 2020

#### CLARK LIBRARY ANNEX-COUNCIL CHAMBERS 217 SOUTH MAIN STREET, 3<sup>rd</sup> FLOOR LOCKHART, TEXAS

#### COUNCILMEMBER VIDEO AND AUDIO CONFERENCE PARTICIPATION

Pursuant to Section 551.127 of the Texas Government Code, one or more members of the Lockhart City Council may participate in a meeting remotely, following certain guidelines and notice requirements. The member of the Council presiding over the meeting will be physically present at the above public location. Video and audio conference equipment providing two-way video/audio communication with each member participating remotely will be made available, and each portion of the meeting held by video/audio conference that is required to be open to the public can be heard by the public at the location specified.

#### CITIZEN AND COUNCILMEMBER VIDEO/AUDIO CONFERENCE PARTICIPATION

- Call-in number 1-408-418-9388 Attendee Access Code 626-304-323
- Citizens wishing to address the Council through video or audio conference, must call 512.398.3461 ext. 235 no later than Monday, April 6, 2020 by 4:00 p.m. to register to speak.
- Citizens registered to speak must connect to the video/audio conference meeting no later than 6:15 p.m. on April 7, 2020.
- Mayor will call upon each citizen registered to address the Council during the agenda item.
- · Attendees may also call in to listen only.
- · Council agenda packets can be reviewed at http://www.lockhart-tx.org/page/gov agendas minutes
- Individuals may watch the Council meeting online at <u>http://www.lockhart-tx.org/page/gov\_meeting\_videos</u>

#### 6:30 P.M.

#### WORK SESSION (No Action)

Work session will be held to receive briefings and to initially discuss all items contained on the Agenda posted for 7:30 p.m. Generally, this work session is to simplify issues as it relates to the agenda items. No vote will be taken on any issue discussed or reviewed during the work session.

#### PRESENTATION ONLY

A. Reading of a proclamation declaring April 2020 as Child Abuse Prevention and Awareness Month.

#### DISCUSSION ONLY

- A. Discuss Preliminary Budget and Tax Rate Calendar for Fiscal Year 2020-2021. 67-68
- B. Discuss Resolution 2020-11 denying Texas Gas Service Company's requested rate increase; requiring the Company to reimburse the City's reasonable ratemaking expenses; finding that the meeting at which this Resolution is passed is open to the public as required by law; requiring notice of this Resolution to the Company and the City's legal counsel.
- C. Discuss Resolution 2020-10 approving a new Municipal Maintenance Agreement (MMA) between the State of Texas and the City of Lockhart for the maintenance, control, supervision and regulation of certain State highways and/or portions of State highways in the City; and providing the execution of said agreement.
- D. Discuss Ordinance 2020-08 creating the Lockhart COVID-19 Economic Recovery Fund; amending Section 2-207 of the Lockhart Code of Ordinances to dissolve the Economic Development Loan Commission; Transferring funds in the Lockhart Revolving Loan Fund Program to the General Fund and appropriating the same for use in the Lockhart COVID-19 Economic Recovery Fund.
- E. Discuss Release of Lis Pendens on file for property located at 715 East Live Oak Street.
- F. Discussion and presentation regarding implementation of additional safety measures at Summerside Subdivision along South Highway 183.
- G. Discuss Resolution 2020-12 extending the City's Local Disaster Declaration, incorporating the Governor's Executive Order GA-14 and the Caldwell County Judge's Order of March 24, 2020, and addressing other matters related to COVID-19.

120-126

## 7:30 P.M. REGULAR MEETING

1. CALL TO ORDER

Mayor Lew White

2. <u>INVOCATION, PLEDGE OF ALLEGIANCE</u> Invocation. Pledge of Allegiance to the United States and Texas flags.

## 3. PUBLIC COMMENT

(The purpose of this item is to allow the public an opportunity to address the City Council on issues that are or are not on the agenda. No discussion can be carried out on the citizen/visitor comment about items not on the agenda.)

## 4. PUBLIC HEARING/COUNCIL ACTION

A. Hold a public hearing on application ZC-20-05 by Edgar Gutierrez on behalf of Maria G. Moreno for a Zoning Change from RMD Residential Medium Density District to CHB Commercial Heavy Business District on Lot 7, Block 2, South Heights Addition, including the south 7.5 feet of an abandoned alley along the north boundary, and the west 7.5 feet of an abandoned alley along the east boundary, located at 1012 South Main Street.

5-16

#### PUBLIC HEARING/COUNCIL ACTION continued....

- B. Discussion and/or action to consider Ordinance 2020-06 amending the Official Zoning Map of the City of Lockhart, Texas, to reclassify the property known as Lot 7, Block 2, South Heights Addition, including the South 7.5 feet of an abandoned alley along the north boundary, and the west 7.5 feet of an abandoned alley along the east boundary, located at 1012 South Main Street, from RMD Residential Medium Density District to CHB Commercial Heavy **Business District.**
- C. Hold a public hearing on application ZC-20-06 by Balser Custom Homes on behalf of Alan Balser for a Zoning Change from AO Agricultural-Open Space District and RLD Residential Low Density District to RMD Residential Medium Density District on 17.228 acres in the Byrd Lockhart Survey, Abstract No. 17, located at 1107 Silent Valley Road (FM 2001). 17-46
- D. Discussion and/or action to consider Ordinance 2020-07 amending the Official Zoning Map of the City of Lockhart, Texas, to reclassify the property known as 17.228 acres in the Byrd Lockhart Survey, Abstract No. 17, located at 1107 Silent Valley Road (FM 2001), from AO Agricultural-Open Space District and RLD Residential Low Density District to RMD Residential Medium Density District.

#### 5. CONSENT AGENDA

- 67-68 A. Approve Preliminary Budget and Tax Rate Calendar for Fiscal Year 2020-2021.
- B. Approve Resolution 2020-11 denying Texas Gas Service Company's requested rate increase; requiring the Company to reimburse the City's reasonable ratemaking expenses; finding that the meeting at which this Resolution is passed is open to the public as required by law; requiring notice of this Resolution to the Company and the City's legal counsel. 109-73
- C. Approve Resolution 2020-10 approving a new Municipal Maintenance Agreement (MMA) between the State of Texas and the City of Lockhart for the maintenance, control, supervision and regulation of certain State highways and/or portions of State highways in the City; and providing the execution of said agreement.

74-99

#### 6. DISCUSSION/ACTION ITEMS

- A. Discussion and/or to consider Ordinance 2020-08 creating the Lockhart COVID-19 Economic Recovery Fund; amending Section 2-207 of the Lockhart Code of Ordinances to dissolve the Economic Development Loan Commission; Transferring funds in the Lockhart Revolving Loan Fund Program to the General Fund and appropriating the same for use in the Lockhart COVID-19 Economic Recovery Fund. 100-105
- B. Discussion and/or action to consider Release of Lis Pendens on file for property located at 715 East Live Oak Street. 106-113
- C. Discussion and presentation regarding implementation of additional safety measures at Summerside Subdivision along South Highway 183. 114-119

#### DISCUSSION/ACTION ITEMS continued....

- D. Discuss, consider, and take appropriate action on Resolution 2020-12 extending the City's Local Disaster Declaration, incorporating the Governor's Executive Order GA-14 and the Caldwell County Judge's Order of March 24, 2020, and addressing other matters related to COVID-19.
- E. Discussion and/or action regarding appointments to various boards, commissions or committees.

#### 7. CITY MANAGER'S REPORT, PRESENTATION AND POSSIBLE DISCUSSION

- Contractors are 25% complete on the ground phase of the SH 130 Elevated Water Stage Tank Project. Project is scheduled to be completed in November of 2020.
- The Public Utility Commission has issued the City a Docket Number in regards to the application filed to obtain additional water CCN. The status of our application will be available in late April to May.
- Update on events cancelations the next few months.
- City-Wide Cleanup Program scheduled for April has been postponed.
- Update on community COVID-19 responses.
- Update on the City financial condition.
- Update on Federal Census efforts.

#### 8. <u>COUNCIL AND STAFF COMMENTS – ITEMS OF COMMUNITY INTEREST</u> (\*\*Items of Community Interest defined below)

## 9. ADJOURNMENT

\*\* Items of <u>Community Interest</u> includes: 1)expressions of thanks, congratulations or condolence; 2) information regarding holiday schedules; 3) an honorary or salutary recognition of a public official, public employee, or other citizen, except that a discussion regarding a change in the status of a person's public office or public employment is not an honorary or salutary recognition for purposes of this subdivision; 4) a reminder about an upcoming event organized or sponsored by the governing body; 5) information regarding a social, ceremonial, or community event organized or sponsored by an entity other than the governing body that was attended or is scheduled to be attended by a member of the governing body or an official employee of the municipality; and 6) announcements involving an imminent threat to the public health and safety of people in the municipality that has arisen after the posting of the agenda. (SB 1182 - effective 09/01/2009)

City Council shall have the right at anytime to seek legal advice in Executive Session from its Attorney on any agenda item, whether posted for Executive Session or not.

Posted on the bulletin board in the Municipal Building, 308 West San Antonio Street, Lockhart, Texas, on the <u>3rd</u> day of <u>Aperil</u> 2020 at <u>4'20 peril</u>.

# City of Lockhart, Texas

#### Council Agenda Item Briefing Data

#### COUNCIL MEETING DATE: April 7, 2020

#### AGENDA ITEM CAPTION:

Hold a PUBLIC HEARING on application ZC-20-05 by Edgar Gutierrez on behalf of Maria G. Moreno and discussion and/or action to consider Ordinance 2020-06, for a Zoning Change from RMD Residential Medium Density District to CHB Commercial Heavy Business District on Lot 7, Block 2, South Heights Addition, including the south 7.5 feet of an abandoned alley along the north boundary, and the west 7.5 feet of an abandoned alley along the north Boundary, and the west 7.5 feet of an abandoned alley along the total 2000 and 20000

ORIGINATING DEPARTMENT AND CONTACT: Planning Department – Dan Gibson, City Planner

#### ACTION REQUESTED:

X ORDINANCE	□ RESOLUTION	CHANGE ORDER	□ AGREEMENT
APPROVAL OF BID	□ AWARD OF CONTRACT		

#### BACKGROUND/SUMMARY/DISCUSSION:

The applicant plans to remove the existing manufactured home, and wishes to combine the subject lot with the adjacent property behind it that faces Colorado Street. The manufactured home would likely be replaced with a parking lot associated with redevelopment of the Colorado Street property. Existing CHB zoning abuts the subject property on the east and south sides, so this zoning change would simply be a one-lot expansion of the existing area zoned CHB. The resulting transitions to RMD on the north side and to RLD on the west side are not ideal, but those transitions already exist, and the zoning change simply moves the line. The proposed CHB zoning classification is not consistent with the Low Density Residential land use designation of the future land use plan map. However, it appears that the Low Density Residential land use designation is an anomaly, and perhaps should have been something else because it is just along a single row of lots on the east side of South Main Street, sandwiched between Light-Medium Commercial and Medium Density Residential land use designations. That would generally not be considered an appropriate transition. *Additional information is contained in the attached staff report.* 

## COMMITTEE/BOARD/COMMISSION ACTION:

At their March 25<sup>th</sup> meeting, the Planning and Zoning Commission voted unanimously to recommend *APPROVAL*.

## STAFF RECOMMENDATION/REQUESTED MOTION: APPROVAL

#### LIST OF SUPPORTING DOCUMENTS:

1) Ordinance 2020-06. 2) Maps. 3) Staff report. 4) Application form.

Department Head initials:



1. 5.

#### ORDINANCE 2020-06

AN ORDINANCE OF THE CITY OF LOCKHART, TEXAS, AMENDING THE OFFICIAL ZONING MAP OF THE CITY OF LOCKHART, TEXAS, TO RECLASSIFY THE PROPERTY KNOWN AS LOT 7, BLOCK 2, SOUTH HEIGHTS ADDITION, INCLUDING THE SOUTH 7.5 FEET OF AN ABANDONED ALLEY ALONG THE NORTH BOUNDARY, AND THE WEST 7.5 FEET OF AN ABANDONED ALLEY ALONG THE EAST BOUNDARY, LOCATED AT 1012 SOUTH MAIN STREET, FROM RMD RESIDENTIAL MEDIUM DENSITY DISTRICT TO CHB COMMERCIAL HEAVY BUSINESS DISTRICT.

WHEREAS, on March 25, 2020, the Planning and Zoning Commission held a public hearing and voted to recommend approval of said change; and,

WHEREAS, the City Council desires to amend the zoning map as provided in Section 64-128 of the Code of Ordinances; and,

WHEREAS, a public hearing was held in conformance with applicable law;

#### NOW, THEREFORE, BE IT ORDAINED BY THE CITY COUNCIL OF THE CITY OF LOCKHART, TEXAS, THAT:

I. The foregoing recitals are approved and adopted herein for all purposes.

II. The above-referenced property described in Zoning Change request ZC-20-05 as Lot 7, Block 2, South Heights Addition, including the south 7.5 feet of an abandoned alley along the north boundary, and the west 7.5 feet of an abandoned alley along the east boundary, more particularly described in Exhibit "A" and located at 1012 South Main Street, will be reclassified from RMD Residential Medium Density District to CHB Commercial Heavy Business District.

III. Severability: If any provision, section, clause, sentence, or phrase of this ordinance is for any reason held to be unconstitutional, void, invalid, or unenforced, the validity of the remainder of this ordinance or its application shall not be affected, it being the intent of the City Council in adopting and of the Mayor in approving this ordinance that no portion, provision, or regulation contained herein shall become inoperative or fail by way of reasons of any unconstitutionality or invalidity of any other portion, provision or regulation.

IV. Repealer: That all other ordinances, sections, or parts of ordinances heretofore adopted by the City of Lockhart in conflict with the provisions set out above in this ordinance are hereby repealed or amended as indicated.

V. Publication: That the City Secretary is directed to cause this ordinance caption to be published in a newspaper of general circulation according to law.

VI. Effective Date: That this ordinance shall become effective and be in full force immediately upon and from the date of its passage.

PASSED, APPROVED, AND ADOPTED AT A REGULAR MEETING OF THE LOCKHART CITY COUNCIL ON THIS THE 7<sup>th</sup> DAY OF APRIL, 2020.

CITY OF LOCKHART

Lew White, Mayor

ATTEST:

APPROVED AS TO FORM:

Connie Constancio, TRMC, City Secretary

Monte Akers, City Attorney



All of a certain tract or parcel of land situated in the City of Lockhart, Caldwell County, Texas and being all of Lot 7 in Block 2 and part of the adjoining 15' wide alleys as recorded in Volume 59 Page 59 of the Deed Records of Caldwell County, Texas and being also all of a tract of land conveyed to Maria G. Moreno by deed recorded in Instrument #2018-000834 of the Official Records of Caldwell County, Texas and being more particularly described as follows:

**BEGINNING** at an "X" in concrete found used for basis of bearing in the SW corner of the said Lot 7 and the NW corner of Lot 8 in the said Block 2 and the East line of S. Main Street for the SW corner this tract.

**THENCE N 10 degrees 00 minutes 00 seconds W** with the West line of the said Lot 7 and the East line of S. Main Street and entering the said 15' wide alley **58.58 feet** to a capped ½" iron pin set stamped "HINKLE SURVEYORS" for the NW corner this tract and from which point a ½" iron pin found used for basis of bearing bears N 10 degrees 00 minutes 00 seconds W 256.27 feet.

**THENCE N 80 degrees 00 minutes 00 seconds E** along the interior of the said 15' wide alley **157.24 feet** to a ½" iron pin found in the intersection of the said 15' wide alley and a second 15' wide abandoned alley running North and South for the NE corner this tract.

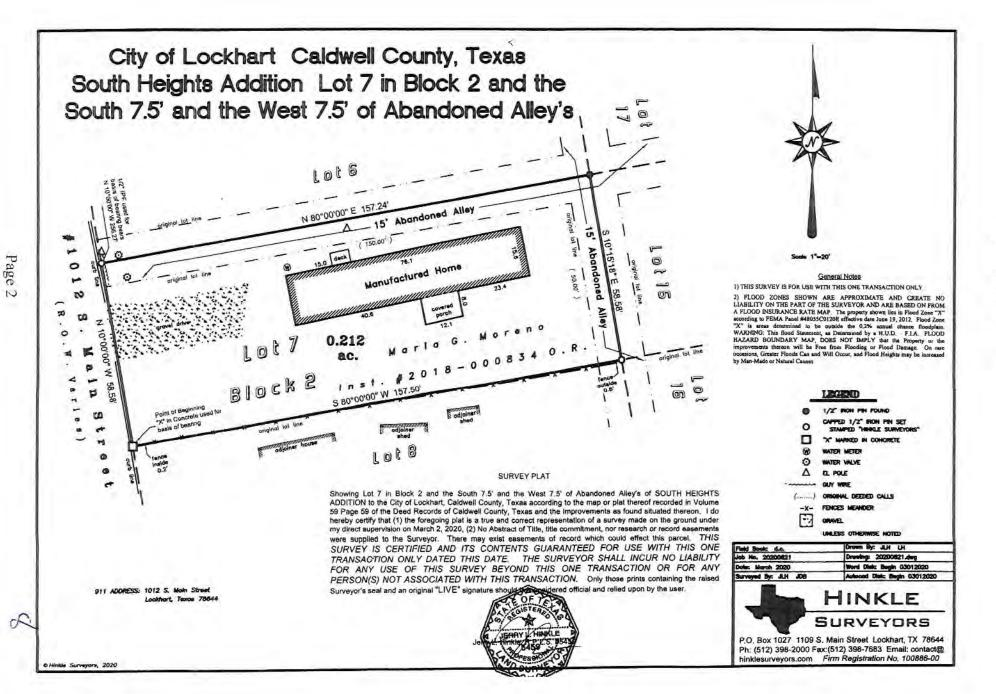
**THENCE S 10 degrees 15 minutes 18 seconds E** along the interior of the said 15' abandoned alley **58.58 feet** to a capped ½" iron pin set stamped "HINKLE SURVEYORS" in the extension the centerline of the said 15' abandoned alley and the intersection of the extension of the South line of the said Lot 7 for the SE corner this tract.

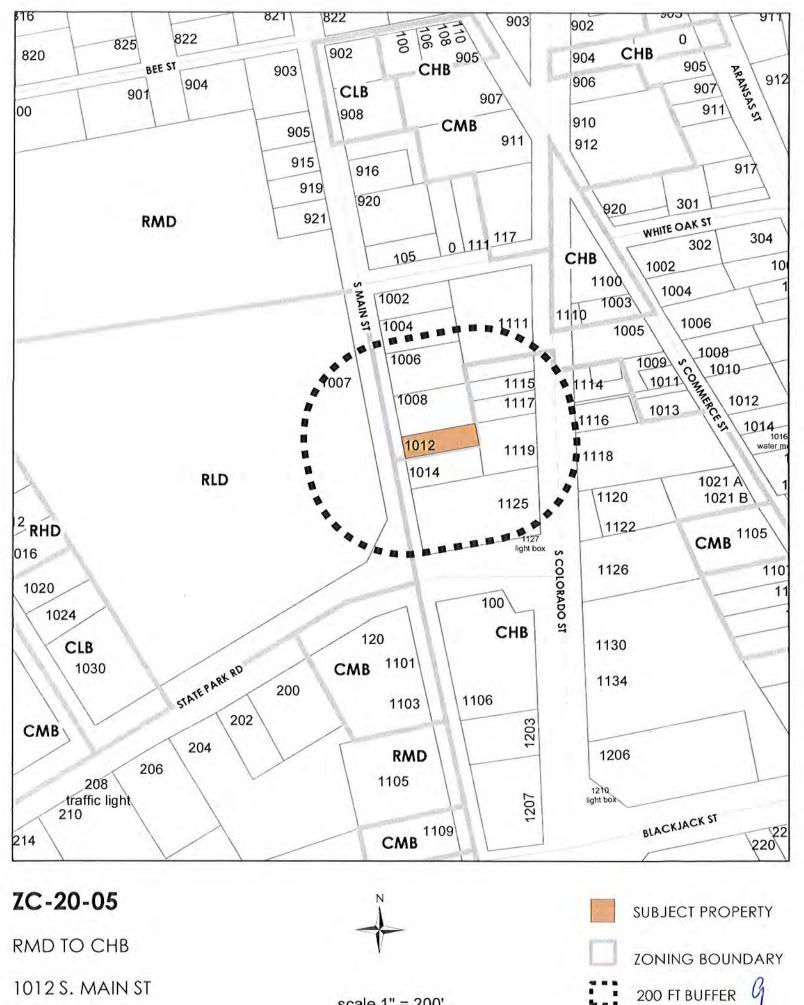
**THENCE S 80 degrees 00 minutes 00 seconds W** partially along the South line of the said Lot 7 and the North line of the said Lot 8 **157.50 feet** to the place of beginning containing **0.212 acres** of land more or less.

I hereby certify that the foregoing field notes are a true and correct description of a survey made under my direct supervision on March 2, 2020. *THESE FIELD NOTES ARE CERTIFIED AND ITS CONTENTS GUARANTEED FOR USE WITH THIS ONE TRANSACTION ONLY DATED THIS DATE.* Only those prints containing the raised Surveyor's seal and an original "LIVE" signature should be considered official and relied upon by the user.

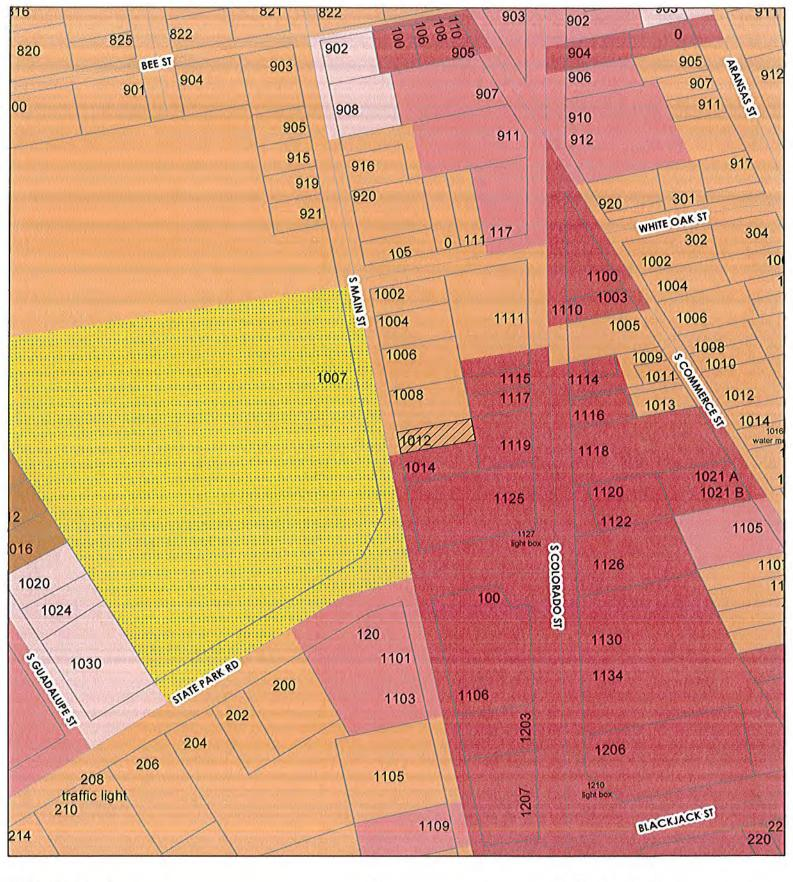


©Hinkle Surveyors 2020 Firm Registration No. 100866-00 P.O. BOX 1027 LOCKHART, TEXAS 78644 PHONE (512) 398-2000 EMAIL: CONTACT@HINKLESURVEYORS.COM





scale 1" = 200'



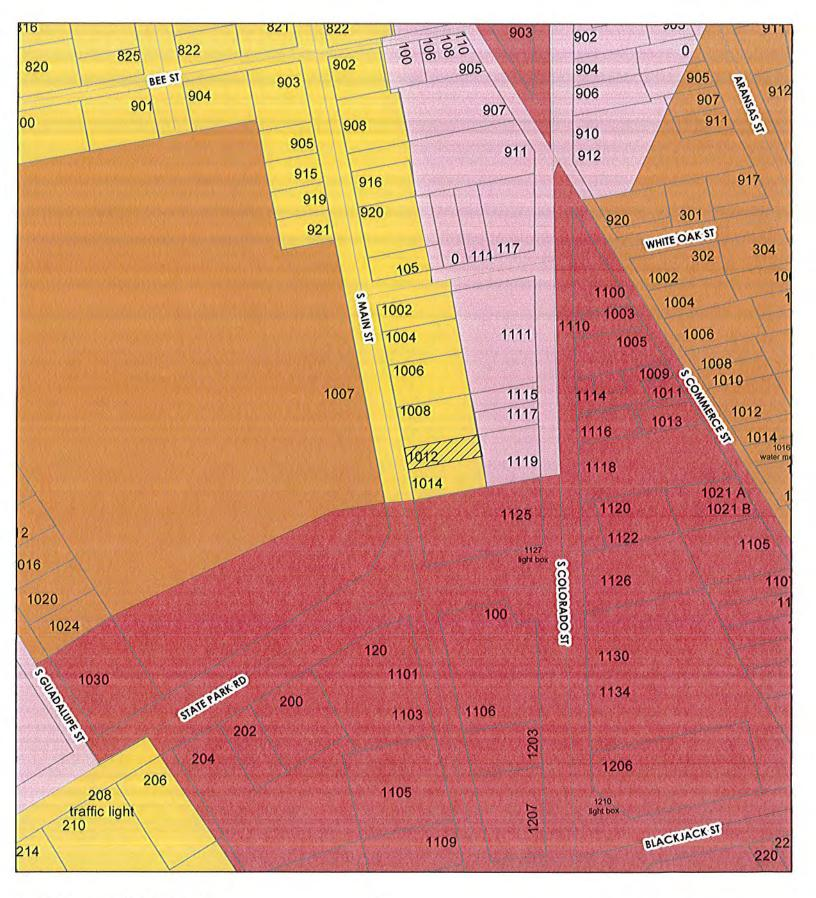
ZC-20-05

RMD TO CHB

1012 S. MAIN ST

ZONING DISTRICTS COMMERCIAL HEAVY BUSINESS COMMERCIAL LIGHT BUSINESS COMMERCIAL MEDIUM BUSINESS RESIDENTIAL HIGH DENSITY RESIDENTIAL LOW DENSITY RESIDENTIAL MEDIUM DENSITY

10



# **FUTURE LANDUSE**

RMD TO CHB

1012 S. MAIN ST





# PLANNING DEPARTMENT REPORT

# **ZONING CHANGE**

CASE NUMBER: ZC-20-05

#### CASE SUMMARY

STAFF: Dan Gibson, City Planner REPORT DATE: March 19, 2020 [Updated 3-30-20] PLANNING AND ZONING COMMISSION HEARING DATE: March 25, 2020 CITY COUNCIL HEARING DATE: April 7, 2020 REQUESTED CHANGE: RMD to CHB STAFF RECOMMENDATION: *Approval* PLANNING AND ZONING COMMISSION RECOMMENDATION: *Approval* 

#### BACKGROUND DATA

APPLICANT: Edgar Gutierrez OWNER: Maria G. Moreno SITE LOCATION: 1012 S. Main St. LEGAL DESCRIPTION: Lot 7, Block 2, South Heights Addition, plus parts of two abandoned alleys SIZE OF PROPERTY: 0.212 acre EXISTING USE OF PROPERTY: Manufactured home LAND USE PLAN DESIGNATION: Low Density Residential

#### ANALYSIS OF ISSUES

REASON FOR REQUESTED ZONING CHANGE: The applicant plans to remove the existing manufactured home, and wishes to combine the subject lot with the adjacent property behind it that faces Colorado Street. The manufactured home would likely be replaced with a parking lot associated with redevelopment of the Colorado Street property.

AREA CHARACTERISTICS:

	Existing Use	Zoning	Future Land Use Plan
North	single-family dwellings	RMD	Low Density Residential
East	commercial, single-family dwelling	СНВ	Light-Medium Commercial
South	single-family dwelling, commercial	СНВ	General-Heavy Commercial, Low Density Residential
West	vacant land	RLD	Medium Density Residential, General-Heavy Commercial

TRANSITION OF ZONING DISTRICTS: Existing CHB zoning abuts the subject property on the east and south sides, so this zoning change would simply be an expansion of the existing area zoned CHB. The resulting transitions to RMD on the north side and to RLD on the west side are not ideal, but those transitions already exist, and the zoning change simply moves the line.

ADEQUACY OF INFRASTRUCTURE: The property abuts Main Street for vehicular access, and all utilities are available and adequate.

POTENTIAL NEIGHBORHOOD IMPACT: The zoning change will promote removal of a nonconforming manufactured home, but the new CHB zoning could allow a commercial use with potentially greater traffic generation, which would perhaps be the most significant impact.

CONSISTENCY WITH COMPREHENSIVE PLAN: The proposed CHB zoning classification is not consistent with the Low Density Residential land use designation of the future land use plan map. However, it appears that the Low Density Residential land use designation is an anomaly, and perhaps should have been something else because it is just along a single row of lots on the east side of South Main Street, sandwiched between Light-Medium Commercial and Medium Density Residential land use designations. That would generally not be considered an appropriate transition.

ALTERNATIVE CLASSIFICATIONS: Either the CLB Commercial Light Business District or CMB Commercial Medium Business District would be less restrictive and, therefore, look like a better transition from the existing CHB zoning to the abutting residential classifications. However, because there is no CLB or CMB zoning nearby, rezoning just this one small lot to either classification might be considered spot zoning. The requested CHB district is the same as the abutting CHB zoning on two sides of the subject lot, including the adjacent lot that it will be combined with to be redeveloped together. There is a single-family residence on the lot abutting to the south, but it is already zoned CHB so the house is nonconforming.

RESPONSE TO NOTIFICATION: None as of the date of this report.



**ZONING CHANGE APPLICATION** 

/512| 398-3461 • FAX /512| 398-3833 P.O. Box 239 • Lockhart, Texas 78644 308 West San Antonio Street

0

# APPLICANT/OWNER

ADDRESS 273 Old Luling Rd Lockhart, TX 78644
m
ADDRESS 273 Old Luling Rd
Lockhart, TX 78644
,

# PROPERTY

1

ADDRESS OR GENERAL LOCAT	TION 1012 S Main St Lockhart, TX
LEGAL DESCRIPTION (IF PLATT	ED) South Heights, Block 2, Lot 7
SIZE Q. 212 ACRE(S)	LAND USE PLAN DESIGNATION / OWN Density Paridantin
EXISTING USE OF LAND AND/O	R BUILDING(S) <u>Residential</u> - Monufactured home
PROPOSED NEW USE, IF ANY _	Commercial lot

# **REQUESTED CHANGE**

FROM CURRENT ZONING CLASSIFIC					
TO PROPOSED ZONING CLASSIFICA	TION C	HB			
REASON FOR REQUEST _ WOULD	like	to	make	into	commercial
10+					

SUBMITTAL REQUIREMENTS

IF THE APPLICANT IS NOT THE OWNER, A LETTER SIGNED AND DATED BY THE OWNER CERTIFYING THEIR OWNERSHIP OF THE PROPERTY AND AUTHORIZING THE APPLICANT TO REPRESENT THE PERSON, ORGANIZATION, OR BUSINESS THAT OWNS THE PROPERTY.

NAME(S) AND ADDRESS(ES) OF PROPERTY LIEN-HOLDER(S), IF ANY.

IF NOT PLATTED, A METES AND BOUNDS LEGAL DESCRIPTION OF THE PROPERTY.

APPLICATION FEE OF \$ 125 PAYABLE TO THE CITY OF LOCKHART AS FOLLOWS:

1/4 acre or less Between 1/4 and one acre One acre or greater

\$125 \$150 \$170 plus \$20.00 per each acre over one acre

TO THE BEST OF MY KNOWLEDGE, THIS APPLICATION AND ASSOCIATED DOCUMENTS ARE COMPLETE AND CORRECT, AND IT IS UNDERSTOOD THAT I OR ANOTHER REPRESENTATIVE SHOULD BE PRESENT AT ALL PUBLIC MEETINGS CONCERNING THIS APPLICATION.

OFFICE USE ONLY

SIGNATURE Mania D. Muenna

DATE 01/29/2020

OT HOL OOL ONLI	
ACCEPTED BY Kerin Waller	RECEIPT NUMBER 924459
DATE SUBMITTED 313120	CASE NUMBER ZC _ 20 _ 05
DATE NOTICES MAILED 3-9-2020	DATE NOTICE PUBLISHED 3-17-2020
PLANNING AND ZONING COMMISSION MEETIN	
PLANNING AND ZONING COMMISSION RECOM	MENDATION ADDWOVZ
CITY COUNCIL MEETING DATE	20
DECISION	

# City of Lockhart, Texas

#### Council Agenda Item Briefing Data

#### COUNCIL MEETING DATE: April 7, 2020

## AGENDA ITEM CAPTION:

Hold a PUBLIC HEARING on application ZC-20-06 by Balser Custom Homes on behalf of Alan Balser and discussion and/or action to consider Ordinance 2020-07, for a Zoning Change from AO Agricultural-Open Space District and RLD Residential Low Density District to RMD Residential Medium Density District on 17.228 acres in the Byrd Lockhart Survey, Abstract No. 17, located at 1107 Silent Valley Road (FM 2001).

#### ORIGINATING DEPARTMENT AND CONTACT: Planning Department – Dan Gibson, City Planner

#### ACTION REQUESTED:

X ORDINANCE	RESOLUTION	CHANGE ORDER	□ AGREEMENT
APPROVAL OF BID	□ AWARD OF CONTRACT		

#### BACKGROUND/SUMMARY/DISCUSSION:

The applicant proposes to develop the subject property as a subdivision for duplexes. The property currently includes a private gravel road (unofficially named Meadow Lake Drive) leading to a house on the property, as well as to three other single-family dwellings and a duplex that are on abutting nonconforming land-locked lots. When this tract is subdivided, the private driveway could possibly be replaced with or supplemented by a public street in a new right-of-way that would be part of the new internal street network in the subdivision. There is no abutting area zoned RMD, although the land use plan map shows the area adjacent to the west having a future land use designation of Medium Density Residential, which corresponds to the requested RMD classification. The RMD district is just one step up in density from the RLD zoning of the area, and such transitions are very common throughout the city. The proposed RMD zoning is not consistent with the Low Density Residential land use designation of the future land use plan map, although the actual development can be low density depending on the lot sizes, which are not yet determined. A total of eight property owners have submitted written opposition to the proposed zoning change. Five of the properties are wholly or partially within 200 feet of the subject property and, collectively, constitute 37 percent of the 200-foot buffer. Because the protesting area exceeds 20 percent of the buffer, the requested zoning change to RMD can be approved only with least six affirmative votes of the Council. The petition and map illustrating the protesting properties are attached. The possibility of rezoning to RLD was discussed as an option by the Planning and Zoning Commission, and seemed to be more acceptable to citizens present who opposed RMD. Additional important information is contained in the attached staff report.

#### COMMITTEE/BOARD/COMMISSION ACTION:

At their March 25<sup>th</sup> meeting, the Planning and Zoning Commission voted 4-1 to recommend APPROVAL of RMD.


## STAFF RECOMMENDATION/REQUESTED MOTION: APPROVAL of either RLD or RMD

## LIST OF SUPPORTING DOCUMENTS:

1) Ordinance 2020-07. 2) Maps. 3) Staff report. 4) Protest petition and map. 5) Application form and owner's letter of authorization.

Department Head initials:

7.6.



#### ORDINANCE 2020-07

AN ORDINANCE OF THE CITY OF LOCKHART, TEXAS, AMENDING THE OFFICIAL ZONING MAP OF THE CITY OF LOCKHART, TEXAS, TO RECLASSIFY THE PROPERTY KNOWN AS 17.228 ACRES IN THE BYRD LOCKHART SURVEY, ABSTRACT NO. 17, LOCATED AT 1107 SILENT VALLEY ROAD (FM 2001), FROM AO AGRICULTURAL-OPEN SPACE DISTRICT AND RLD RESIDENTIAL LOW DENSITY DISTRICT TO RMD RESIDENTIAL MEDIUM DENSITY DISTRICT.

WHEREAS, on March 25, 2020, the Planning and Zoning Commission held a public hearing and voted to recommend approval of said change; and,

WHEREAS, the City Council desires to amend the zoning map as provided in Section 64-128 of the Code of Ordinances; and,

WHEREAS, a public hearing was held in conformance with applicable law;

#### NOW, THEREFORE, BE IT ORDAINED BY THE CITY COUNCIL OF THE CITY OF LOCKHART, TEXAS, THAT:

I. The foregoing recitals are approved and adopted herein for all purposes.

II. The above-referenced property described in Zoning Change request ZC-20-06 as 17.228 acres in the Byrd Lockhart Survey, Abstract No. 17, more particularly described in Exhibit "A" and located at 1107 Silent Valley Road (FM 2001), will be reclassified from AO Agricultural-Open Space District and RLD Residential Low Density District to RMD Residential Medium Density District.

III. Severability: If any provision, section, clause, sentence, or phrase of this ordinance is for any reason held to be unconstitutional, void, invalid, or unenforced, the validity of the remainder of this ordinance or its application shall not be affected, it being the intent of the City Council in adopting and of the Mayor in approving this ordinance that no portion, provision, or regulation contained herein shall become inoperative or fail by way of reasons of any unconstitutionality or invalidity of any other portion, provision or regulation.

IV. Repealer: That all other ordinances, sections, or parts of ordinances heretofore adopted by the City of Lockhart in conflict with the provisions set out above in this ordinance are hereby repealed or amended as indicated.

V. Publication: That the City Secretary is directed to cause this ordinance caption to be published in a newspaper of general circulation according to law.

VI. Effective Date: That this ordinance shall become effective and be in full force immediately upon and from the date of its passage.

PASSED, APPROVED, AND ADOPTED AT A REGULAR MEETING OF THE LOCKHART CITY COUNCIL ON THIS THE 7<sup>th</sup> DAY OF APRIL, 2020.

CITY OF LOCKHART

Lew White, Mayor

ATTEST:

APPROVED AS TO FORM:

#### EXHIBIT "A"



Page 1 of 2 Job #20183311

All of a certain tract or parcel of land situated in the City of Lockhart, Caldwell County, Texas and being a part of the Byrd Lockhart A-17 and being also all of a tract of land called 17.296 acres and conveyed to The Warren Family Trust by deed recorded in Instrument #115542 of the Official Records of Caldwell County, Texas and being more particularly described as follows:

**BEGINNING** at a capped 1/2" iron pin set stamped "HINKLE SURVEYORS" in the SE corner of the above mentioned 17.296 acre tract and in the apparent SW corner of a tract of land called 38.920 acres and conveyed to Joel Garcia et al by deed recorded in Instrument #2016-0001048 of the said Official Records and in the intersection of the North line of an Old Public Road and the curving North line of F.M. #2001 for the SE corner this tract.

**THENCE S 80 degrees 09 minutes 16 seconds W** with the South line of the said 17.296 acre tract and the North line of the Old Public Road **595.70 feet** to a capped  $V_2$ " iron pin set stamped "HINKLE SURVEYORS" in the SW corner of the said 17.296 acre tract and the East line of a tract of land called 228.120 acres and conveyed to Alan Wayne Balser et al by deed recorded in Instrument #2017-005439 of the said Official Records for the SW corner this tract and from which point a capped iron pin found bears 5 09 degrees 50 minutes 26 seconds E 82.52 feet.

THENCE with the West line of the said 17.296 acre tract and the East line of the above mentioned 228,120 acre tract for the following two (2) courses:

(1) N 09 degrees 50 minutes 26 seconds W 1200.50 feet to a 8" treated fence post found for an angle point this tract.

(2) N 10 degrees 51 minutes 18 seconds W 257.49 feet to a 8" treated fence corner post found used for basis of bearing in the NW corner of the said 17.296 acre tract and an ell corner of the said 228.120 acre tract for the NW corner this tract.

**THENCE N 80 degrees 00 minutes 00 seconds E** with the North line of the said 17.296 acre tract and the South line of the said 228.120 acre tract **462.73 feet** to a  $V_2$ " iron pin found used for basis of bearing in the most Northerly NE corner of the said 17.296 acre tract and the apparent NW corner of a tract of land called 1.622 acres and conveyed to Donald L. Schafer et ux by deed recorded in Volume 459 Page 797 of the said Official Records for the most Northerly NE corner this tract.

**THENCE S 09 degrees 46 minutes 55 seconds E** with the most Northerly East line of the said 17.296 acre tract **863.12 feet** to a capped ½" iron pin set stamped "HINKLE SURVEYORS" in the apparent SW corner of a tract of land called 0.5549 acres and conveyed to Anna M. Kieler by deed recorded in Volume 75 Page 482 of the said Official Records and in an ell corner of the said 17.296 acre tract for an ell corner this tract.

**THENCE N 80 degrees 13 minutes 10 seconds E** with a North line of the said 17.296 acre tract and with the apparent South line of the above mentioned Kieler tract **138.36 feet** to a capped  $\frac{1}{2}$ " iron pin set stamped "HINKLE SURVEYORS" in the most Easterly NE corner of the said 17.296 acre tract and the West line of the above mentioned Garcia 38.920 acre tract for the most Easterly NE corner this tract.

©Hinkle Surveyors 2018 Firm Registration No. 100866-00 P.D. BOX 1027 LOCKHART, TEXAS 78644 PHONE (512) 398-2000 FAX (512) 398-7683 EMAIL: CONTACT@HINKLESURVEYORS.COM

## EXHIBIT "A"



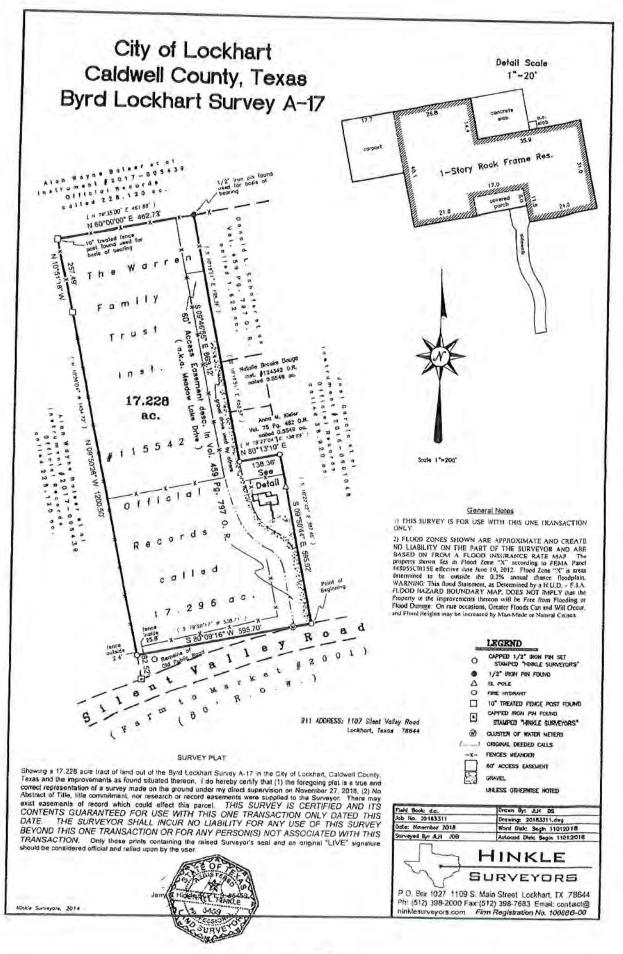
Page 2 of 2 Job #20183311

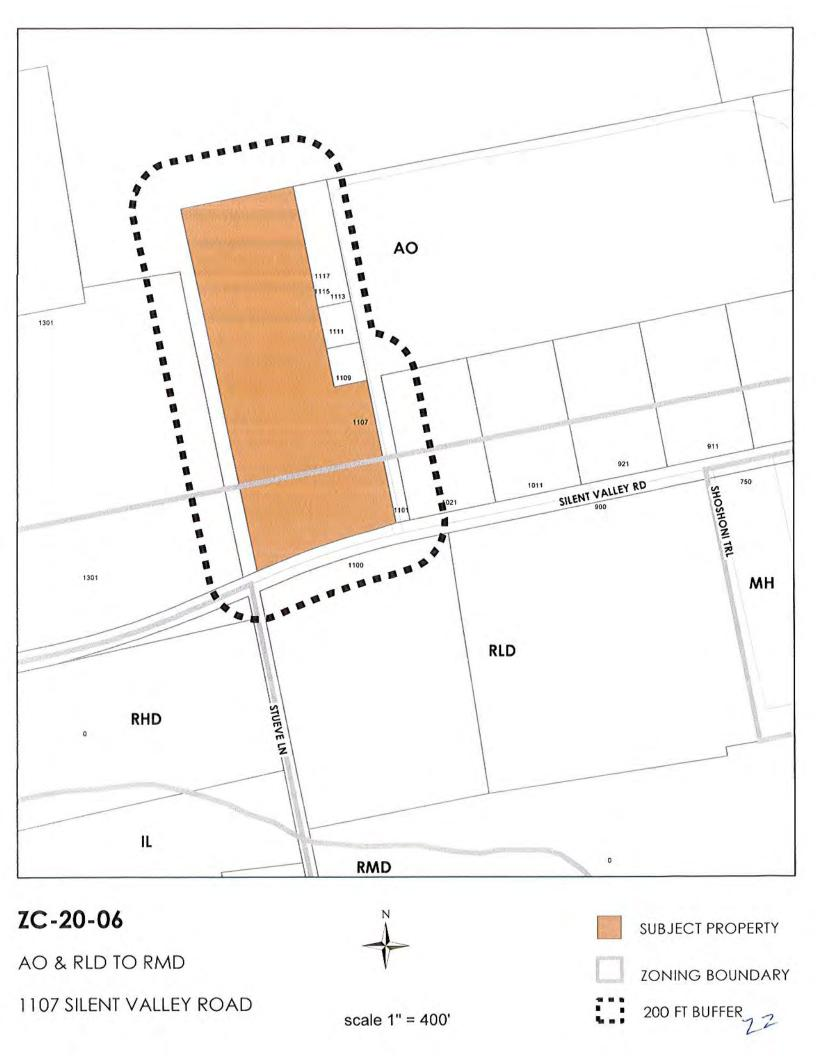
**THENCE S 09 degrees 50 minutes 44 seconds E** with the East line of the said 17.296 acre tract and the West line of the said Garcia 38.920 acre tract **595.92 feet** to the place of beginning containing **17.228 acres** of land more or less.

I hereby certify, that the foregoing field notes are a true and correct description of a survey made under my direct supervision on November 27, 2018. THESE FIELD NOTES ARE CERTIFIED AND ITS CONTENTS GUARANTEED FOR USE WITH THIS ONE TRANSACTION ONLY DATED THIS DATE. Only those prints containing the raised Surveyor's seal and an original "LIVE" signature should be considered official and relied upon by the user.



EXHIBIT "A"







# ZC-20-06

AO & RLD TO RMD

1107 SILENT VALLEY ROAD



ZONING DISTRICTS AGRICULTURAL-OPEN SPACE INDUSTRIAL LIGHT MANUFACTURED HOME RESIDENTIAL HIGH DENSITY RESIDENTIAL LOW DENSITY RESIDENTIAL MEDIUM DENSITY



# **FUTURE LANDUSE**

AO & RLD TO RMD

1107 SILENT VALLEY ROAD



RESIDENTIAL, HIGH DENSITY RESIDENTIAL, LOW DENSITY RESIDENTIAL, MEDIUM DENSITY



# PLANNING DEPARTMENT REPORT

# **ZONING CHANGE**

CASE NUMBER: ZC-20-06

#### CASE SUMMARY

STAFF: Dan Gibson, City Planner ( REPORT DATE: March 19, 2020 [Updated 3-30-20] PLANNING AND ZONING COMMISSION HEARING DATE: March 25, 2020 CITY COUNCIL HEARING DATE: April 7, 2020 REQUESTED CHANGE: RLD & AO to RMD STAFF RECOMMENDATION: *Approval of RLD or RMD* PLANNING AND ZONING COMMISSION RECOMMENDATION: *Approval of RMD* 

#### **BACKGROUND DATA**

APPLICANT: Balser Custom Homes OWNER: Alan Balser SITE LOCATION: 1107 Silent Valley Rd. (FM 2001) LEGAL DESCRIPTION: Metes and bounds SIZE OF PROPERTY: 17.228 acres EXISTING USE OF PROPERTY: Agriculture, one single-family dwelling LAND USE PLAN DESIGNATION: Low Density Residential

#### ANALYSIS OF ISSUES

REASON FOR REQUESTED ZONING CHANGE: The applicant proposes to develop the subject property as a subdivision for duplexes. The property currently includes a private gravel road (unofficially named Meadow Lake Drive) leading to a house on the property, as well as to three other single-family dwellings and a duplex that are on abutting nonconforming land-locked lots. When this tract is subdivided, the private driveway could possibly be replaced with or supplemented by a public street in a new right-of-way that would be part of the new internal street network in the subdivision.

AREA CHARACTERISTICS:

	Existing Use	Zoning	Future Land Use Plan
North	vacant land	AO	Low Density Residential
East	vacant land, single-family dwelling	AO, RLD	Low Density Residential
South	vacant land, single-family dwelling	RLD	Low Density Residential
West	vacant land, single-family dwelling	AO, RLD	Medium Density Residential

TRANSITION OF ZONING DISTRICTS: There is no abutting area zoned RMD, although the land use plan map shows the area adjacent to the west having a future land use designation of Medium Density Residential, which corresponds to the requested RMD classification. The RMD district is just one step up in density from the RLD zoning of the area, and such transitions are very common throughout the city.

ADEQUACY OF INFRASTRUCTURE: The property abuts Silent Valley Road, and will have new internal streets for vehicular access. The is a 12-inch water main along Silent Valley Road, which is adequate, but there is no wastewater line nearby. An off-site extension to the nearest suitable wastewater main would have to be constructed at the subdivider's or developer's expense.

POTENTIAL NEIGHBORHOOD IMPACT: The zoning change will allow medium density residential development in the form of duplexes in an area that is currently sparsely developed, although there is a duplex on one of the adjacent nonconforming land-locked lots. The primary impact will obviously be additional traffic generated by residents of the new subdivision, but the number of lots and associated dwelling units is unknown until a subdivision plat is submitted.

CONSISTENCY WITH COMPREHENSIVE PLAN: The proposed RMD zoning is not consistent with the Low Density Residential land use designation of the future land use plan map, although the actual development can be low density depending on the lot sizes, which are not yet determined.

ALTERNATIVE CLASSIFICATIONS: The RLD zoning classification would be the most consistent with the future land use plan map. However, it would not allow duplexes. It's possible that duplexes in the RMD district would not use the maximum allowable density of ten units per gross acre to its fullest extent, considering the subdivision area required for streets, storm-water detention, and parkland, if any.

RESPONSE TO NOTIFICATION: A total of eight property owners have submitted written opposition to the proposed zoning change. Five of the properties are wholly or partially within 200 feet of the subject property and, collectively, constitute 37 percent of the 200-foot buffer. Because the protesting area exceeds 20 percent of the buffer, the requested zoning change to RMD can be approved only with least six affirmative votes of the Council. The petition and map illustrating the protesting properties are attached.

STAFF RECOMMENDATION: Obviously, RLD zoning would be the easiest classification to approve because a portion of the subject property is already zoned RLD, and it would be most consistent with the future land use plan map. However, any redevelopment of this tract will benefit the area because it could potentially provide public street to access to otherwise nonconforming land-locked lots. In addition, no development can occur without extension of wastewater service to the area which, with participation of the developer of this tract, can also facilitate development of other vacant land along the wastewater line. Another consideration is that although RMD is a medium density residential classification, it doesn't mean that the eventual development will use the allowable density to its fullest extent. The lot size required for duplexes is larger than for single-family dwellings. And finally, the tract is adjacent to an area designated on the future land use plan map as Medium Density Residential. If that area is zoned to RMD and developed consistent with the medium density designation, the proposed RMD zoning of the subject tract would be compatible. Therefore, there are both pros and cons for approving the applicant's request. An alternative would be to approve RLD zoning instead of RMD zoning, which can be done without further public hearing notification because RLD is a more restrictive residential zoning classification. Approval of RLD would require only a simple-majority affirmative vote, instead of the super-majority vote that is required to approve the RMD classification.

DATE: March 26, 2020

FROM: Silent Valley Road Homeowners

RE: 2C-20-06 Rezoning Proposal, 1107 Silent Valley Road

Dear Honorable Members:

We, the following resident homeowners of Silent Valley Road, oppose and protest the proposed rezoning (ZC-20-06) of the property located at 1107 Silent Valley Road. Sincerely,

Breanne Schafer

1117 Silent Valley Road

Lockhart, TX

Anna M. Kieler 1109 Silent Valley Road Lockhart, TX

Natalie Douga

1111 Silent Valley Road

Lockhart, TX

Mary Alice Rendon 821 Silent Valley Road Lockhart, TX

ny Kaschle David & Mary Raschke

1100 Silent Valley Road Lockhart, TX

David Jevas /

900 Silent Valley Road

Lockhart, TX

Elvira Saldierna 1011 Silent Valley Road Lockhart, TX

(Continued From Page 1)

ZONING PROTEST PETITION

DATE: March 26,2020

FROM: Silent Valley Road Homeowners

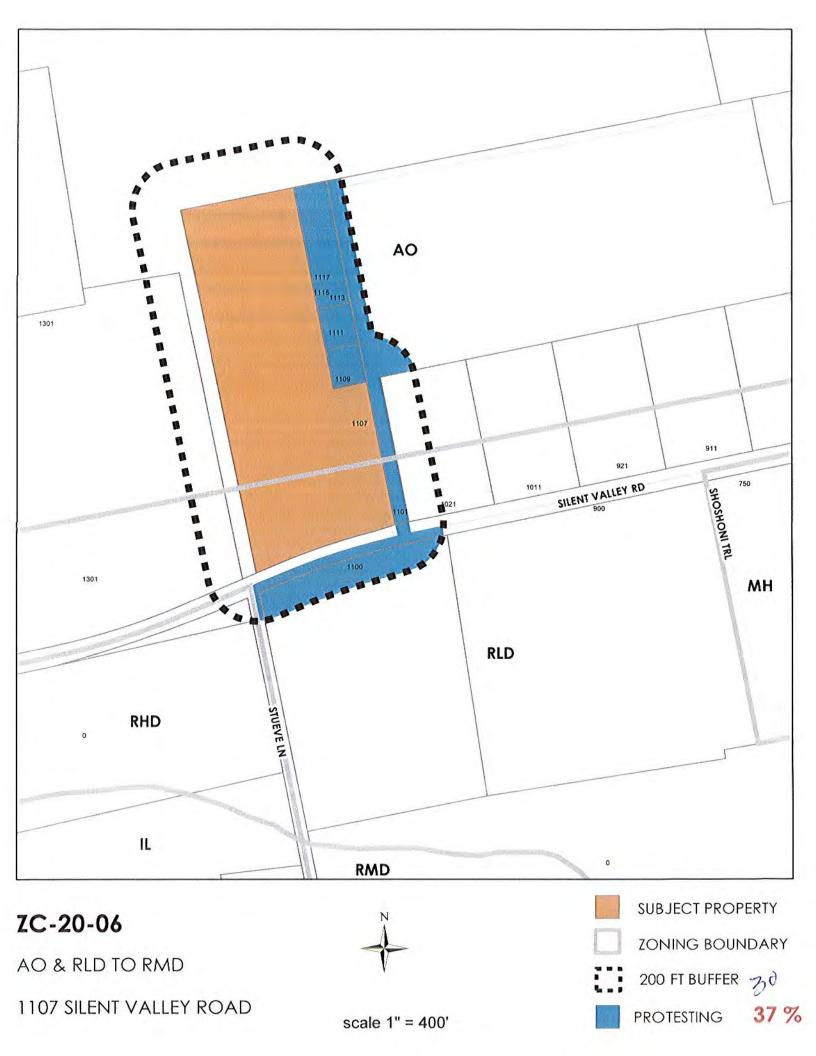
RE: ZC-20-06 Rezoning Proposal, 1107 Silent Valley Road

Dear Honorable Members:

We, the following resident homeowners of Silent Valley Road, oppose and protest the proposed rezoning (ZC-20-06) of the property located at 1107 Silent Valley Road.

Sincerely,

Joel Garcia 300 Niederwald Drive Kyle, TX 78640



djibson Glockhart - th. or g



# **ZONING CHANGE APPLICATION**

(512) 398-3461 • FAX (512) 398-3833 P.O. Box 239 • Lockhart, Texas 78644 308 West San Antonio Street

# **APPLICANT/OWNER**

APPLICANT NAME Balser Custom Homes	ADDRESS	724-H WSW Loop 323
DAY-TIME TELEPHONE 903-7-52-3837		Tyler, TX. 75701
E-MAIL Balser Homes & Suddenlink	net	
OWNER NAME Alan Balser	ADDRESS	
DAY-TIME TELEPHONE 214-368-8025		
E-MAIL AWBO Palaura, Com	3	
BBOBERTI		

# PROPERTY

ADDRESS OR GENERAL LOCAT	ION 1107 Silent VALLEY ROAD
LEGAL DESCRIPTION (IF PLATT	
SIZE 17, 228 ACRE(S)	LAND USE PLAN DESIGNATION Low Density Residential
EXISTING USE OF LAND AND/OF	R BUILDING(S) AG-OPEN SPACE and single-Family duely
PROPOSED NEW USE, IF ANY _	Pupler SUBDIVISIAN

# **REQUESTED CHANGE**

FROM CURRENT ZONING	CLASSIFICATION	46- 01	PEN SI	PACE	ADERLD
TO PROPOSED ZONING CL		ESIDENT	AL-MEI	num D	ENSITY RMD
REASON FOR REQUEST					
Puplex	SUBPIV	1SIGNI			

# SUBMITTAL REQUIREMENTS

IF THE APPLICANT IS NOT THE OWNER, A LETTER SIGNED AND DATED BY THE OWNER CERTIFYING THEIR OWNERSHIP OF THE PROPERTY AND AUTHORIZING THE APPLICANT TO REPRESENT THE PERSON, ORGANIZATION, OR BUSINESS THAT OWNS THE PROPERTY.

NAME(S) AND ADDRESS(ES) OF PROPERTY LIEN-HOLDER(S), IF ANY.

IF NOT PLATTED, A METES AND BOUNDS LEGAL DESCRIPTION OF THE PROPERTY.

APPLICATION FEE OF \$ 494, 56 PAYABLE TO THE CITY OF LOCKHART AS FOLLOWS:

1/4 acre or less Between 1/4 and one acre One acre or greater \$125 \$150 \$170 plus \$20.00 per each acre over one acre

TO THE BEST OF MY KNOWLEDGE, THIS APPLICATION AND ASSOCIATED DOCUMENTS ARE COMPLETE AND CORRECT, AND IT IS UNDERSTOOD THAT I OR ANOTHER REPRESENTATIVE SHOULD BE PRESENT AT ALL PUBLIC MEETINGS CONCERNING THIS APPLICATION.

	DATE 2/24/2020
OFFICE USE ONLY	
ACCEPTED BY Dan Gibson	RECEIPT NUMBER 924857
DATE SUBMITTED 3-5-20	CASE NUMBER ZC - 20 - 06
DATE NOTICES MAILED 3-9-20	DATE NOTICE PUBLISHED 3-12-20
PLANNING AND ZONING COMMISSION MEET	ING DATE 3-25-26
PLANNING AND ZONING COMMISSION RECO	MMENDATION APPROVA
CITY COUNCIL MEETING DATE	-20
DECISION	

## February 26, 2020

Re: Re-Zoning of 1107 Silent Valley Road

To whom it may concern,

I Alan Wayne Balser, do seek to change the zoning of my property at 1107 Silent Valley Road from Agricultural to Residential Medium Density. Jason Balser will be acting as my authorized representative for contact with the city of Lockhart. I propose to construct a small luxury duplex subdivision that will complement our community. I believe it to be complementary and consistent with Lockhart's Planned Growth projections.

I look forward to helping to contribute to the growth and improvement of our community.

Thank you,

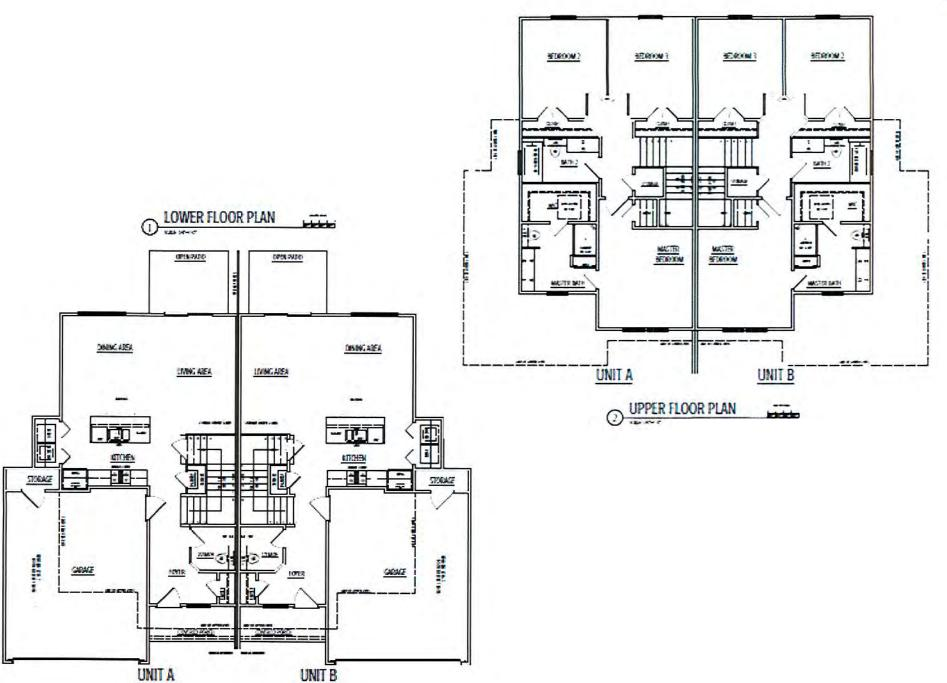
aln bed

Alan Wayne Balser

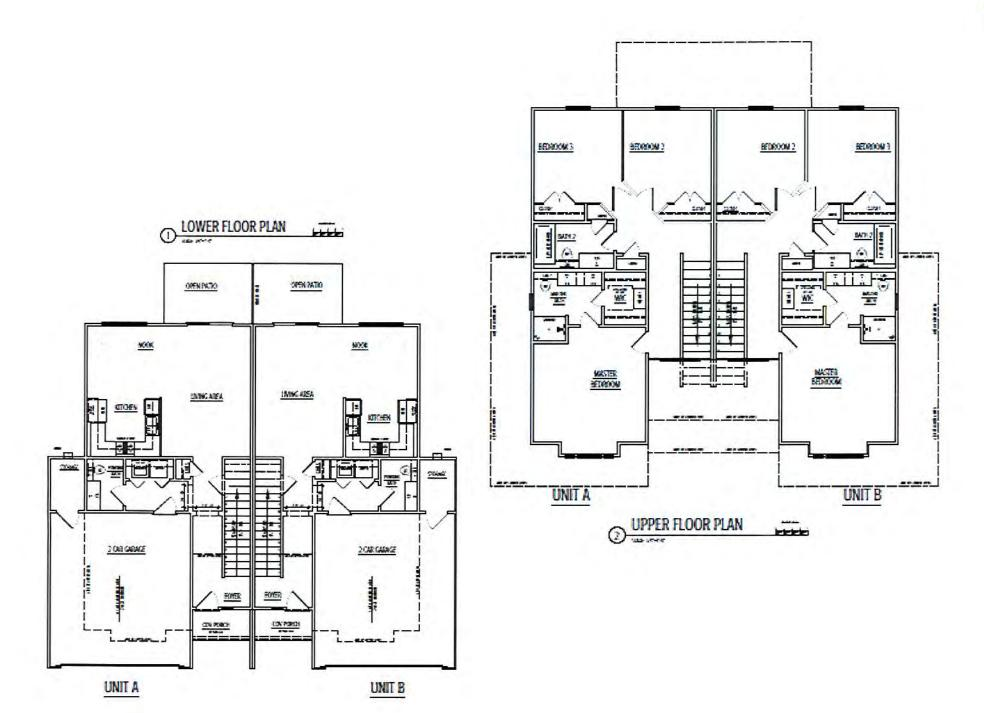
# Lockhart Village

ZC-20-06 Applicant's Presentations













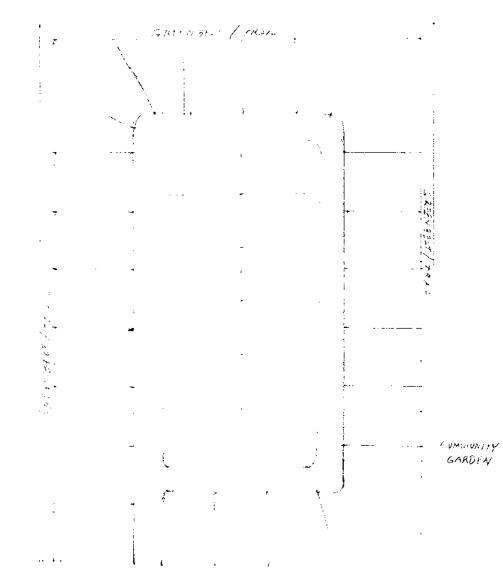




## Lockhart Village

## **Benefits for Lockhart**

- Local Family that respects and appreciates Lockhart's History
- Modern Concept that honors Lockhart's Architecture
- Community concept that will fill a need for Lockhart
- Local employment for residents
- Additional residences to fill a desperate need for housing
- Massive increase in tax revenue for the city and schools. (approximately \$500,000/year in tax revenue upon completion)



SILENT VALLEY ROAD

## Protester's Presentation

ZC-20-06

## Flooding 1107 Silent Valley RD.






CJ

## Flooding 1107 Silent Valley RD



## Flooding 1107 Silent Valley RD/ North



## Balser Duplex Drainage/Engineered





## Balser Duplex Unfinished Subdivision Front Yard view 10 Duplex Units Unoccupied 3



## Balser Duplex Front Yard



## Balser Duplex Backyard 12'x12'




## Balser Duplex Backyard

Sy



## Balser Violations of City Ordnances





## Balser Violations of City Ordnances



## Balser Violations of City Ordnances




## Balser 200+ Acers Adjacent Drainage & Access Already Established FM 2001 & SH130



# Balser 200+ Acers Adjacent Drainage & Access Already Established FM 2001 & SH130





# Easement

#### INVER PLAT Strawing a 1,000 acre tract of tand out of the Byrd Lockhart Survey & 17 in Coldwoll Crouty, Texas and the improvements as found situated thermon. I do iweeby pertify to Jackie 9, Hill and Bowarly R. Hill, G.F. #0036300, that (1) the foregoing plat is a true and correct representation of a playery made on the ground under my direct a periminal and speeplined on December 20 2000, 021 1 have speak or noted all recorded secondents or right of ways listed in the title report, and shown all observable evidence of ensemboth on the These are no encrosonments protrusions. ground conflicts nor any charages in wear nor boundary other than shown tweeds. The presenty shows lies in Flood Zone "X" according to F166 Panel (180094-0100-C dated July 21, 1939. This - way is fee was with this one transaction only. Only mass prints containing the pased Surveyor's seal and an original "LaVE" signature should be considered official en 1 alies upon by the user 11612 3- 2.9 15 Searches monthadas

a. ∓ ∦003630.. BUYE5: Jooke R. Hill and Bevery R. Hill

Seate 1"-100"

PROPERTY ADDRESS. \$205 Mecocylose Orive Locktert, TX 78844

#### LEGEND

- DO THE COMMER POST
- 1/2" INSH PHI FOUND
- 104 2 4
- IN STALL BREAM
- · DADADE POR
- ---
- HU DHIDLE CARHON -3-
  - CITCH SOWNERTE SELLING

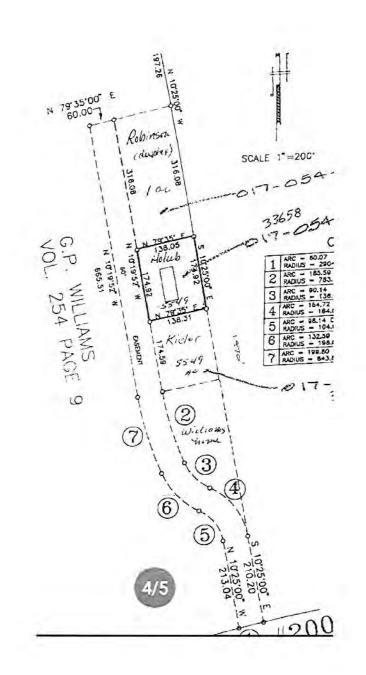
a di Box 1027 Leochari, Taxat 78644

man itse timpe 120100

street that they contra

9

(312) 308-2000



# Zoning



hon



## Two of Four Resident Endangered Species



## City of Lockhart, Tx

Council Agenda Item Briefing Data

#### COUNCIL MEETING DATE: April 7, 2020

**AGENDA ITEM CAPTION:** Discussion and/or Action for City Council to Consider the Preliminary Budget & Tax Rate Calendar for Fiscal Year 2020-2021.

#### **ORIGINATING DEPARTMENT AND CONTACT:** Finance – Pam Larison

#### ACTION REQUESTED:

	RESOLUTION	CHANGE ORDER	□ AGREEMENT
APPROVAL OF BID	AWARD OF CONTRACT	CONSENSUS	X OTHER

**BACKGROUND/SUMMARY/DISCUSSION:** This document is the preliminary budget and property tax calendar for the fiscal year 2020-2021. Tentative dates are subject to Council acceptance of Council workshops. This year budget workshops will have two dedicated days for management to present and discuss the City Manager's proposed budget for fiscal year 2020-2021 and two additional dates as needed.

#### PROJECT SCHEDULE (if applicable):

AMOUNT & SOURCE OF FUNDING: (to be completed by Finance)

Funds Required:	0
Account Number:	n/a
Funds Available:	n/a
Account Name:	n/a

FISCAL NOTE (if applicable): Previous Council Action:

#### COMMITTEE/BOARD/COMMISSION ACTION:

**STAFF RECOMMENDATION/REQUESTED MOTION:** Staff respectfully request a motion to accept the 2019-2020 Budget and Tax Rate Calendar for Fiscal year 2020-2021.

LIST OF SUPPORTING DOCUMENTS: Budget Calendar FY 2020-2021.

Department Head initials:

City Manager's Review:

## CITY OF LOCKHART

### BUDGET CALENDAR

April 20	Budget kick-off - Departmental operating budget requests; justifications with written quotes due to the Finance department and City Manager.	
April 30	Chief appraiser certifies estimate of taxable values.	
May 11-15	Meetings with Department Heads to discuss needs.	
May 22	Revised Budgets due to Finance Director from departments.	
June 8	LEDC meeting and Budget workshop	
June 16	Distribution of City Manager's Proposed Budget – no action Non-Profits Presentation to Council	
June 22 & 23 (tentative)	Budget Workshops to discuss budget with Council Presentation of GBRA & CCAD Budget.	
June 30	Budget Workshop to discuss budget with Council (if needed)	
July I	Appointment of Caldwell County Tax Assessor/Collector to calculate and prepare the 2020 Effective and Rollback Tax rates	
July 3	File City Manager's Proposed Budget with City Secretary	
July 13	LEDC meeting to approve budget	
July 28	Budget Workshop to discuss budget with Council (if needed)	
August 1	Chief Appraiser certifies the appraised roll to taxing units	
August 7	Calculation of Effective Tax Rates by Caldwell County Tax Office	
August 10	Publish notice of Effective and Rollback Tax Rates	
August 18	Public hearing on Budget #1; Public hearing on tax rate #1; City Manager presents Proposed Budget to Council: LEDC presents budget to Council; <u>City Council sets proposed tax rate; record vote; schedule</u> <u>Public hearing #2.</u>	
September 1	Public hearing on Budget #2; Public hearing on tax rate #2.	
September 15	City Council to adopt Budget, approve LEDC Budget; and set Tax Rate	
October 1	New Fiscal Year	
November 30	Deadline for Budget distribution to City Council, Caldwell County Clerk, City Hall, Municipal Library, and post to City's website.	

## City of Lockhart, Texas

#### Council Agenda Item Briefing Data

#### COUNCIL MEETING DATE: April 7, 2020

#### AGENDA ITEM CAPTION:

Discussion and/or action to consider Resolution 2020-11 denying Texas Gas Service Company's requested rate increase; requiring the Company to reimburse the City's reasonable ratemaking expenses; finding that the meeting at which this Resolution is passed is open to the public as required by law; requiring notice of this Resolution to the Company and the City's legal counsel.

#### **ORIGINATING DEPARTMENT AND CONTACT:** Steve Lewis, City Manager

#### ACTION REQUESTED:

 □ ORDINANCE
 X RESOLUTION
 □ CHANGE ORDER
 □ AGREEMENT

 □ APPROVAL OF BID
 □ AWARD OF CONTRACT
 □ CONSENSUS
 □ OTHER

#### BACKGROUND/SUMMARY/DISCUSSION:

On December 20, 2019, Texas Gas Service Company, a Division of ONE Gas, Inc., ("TGS" or "Company"), pursuant to Gas Utility Regulatory Act § 104.102, filed its Statement of Intent to change gas rates in all municipalities exercising original jurisdiction within the City of Beaumont, the Central Texas Service Area (CTSA), and Gulf Coast Service Area (GCSA) and to consolidate these Service Areas into the proposed Central-Gulf Coast Service Area, effective February 6, 2020.

The City Council adopted Resolution 2020-01 that suspended TGS's rate request from taking effect for 90 days, the fullest extent permissible under the law, until May 6, 2020. Thomas Brocato of the law firm of Lloyd Gosselink indicates that this time period has permitted the City, through its participation in the CTSA Cities and GCSA Cities, to determine that the proposed rate increase and consolidation are unreasonable. Consistent with the recommendations of experts engaged by CTSA Cities and GCSA Cities, TGS's request for a rate increase and consolidation of service areas should be denied.

Accordingly, the purpose of the Resolution is to deny the rate change application proposed by TGS.

Thomas Brocato of the law firm of Lloyd Gosselink assists cities with the proposed gas rate increase and he will continue to update the City about the process.

AMOUNT & SOURCE OF FUNDING:Funds Required:N/AAccount Number:N/AFunds Available:N/AAccount Name:N/A

Finance Review initials

**Previous Council Action:** On January 7, 2020, Council adopted a Resolution suspending the February 6, 2020 Texas Gas Service rate increase.

**STAFF RECOMMENDATION/REQUESTED MOTION:** Staff recommends approval of Resolution 2020-11, as presented.

LIST OF SUPPORTING DOCUMENTS: Resolution 2020-11 and Resolution 2020-01 adopted on January 7, 2020.

Department Head initials:

ader's Review

#### **RESOLUTION NO. 2020-11**

**RESOLUTION OF THE CITY OF LOCKHART, TEXAS** DENYING TEXAS GAS SERVICE **COMPANY'S** REQUESTED RATE INCREASE; REQUIRING THE COMPANY TO REIMBURSE THE CITY'S REASONABLE RATEMAKING EXPENSES; FINDING THAT THE **MEETING AT WHICH THIS RESOLUTION IS PASSED IS** OPEN TO THE PUBLIC AS REQUIRED BY LAW; **REQUIRING NOTICE OF THIS RESOLUTION TO THE COMPANY AND THE CITY'S LEGAL COUNSEL** 

WHEREAS, the City of Lockhart, Texas ("City") is a gas utility customer of Texas Gas Service Company, a Division of ONE Gas, Inc., ("TGS" or "Company"), and is a regulatory authority under the Gas Utility Regulatory Act ("GURA"), and under Chapter 104, § 104.001 et seq. of GURA has exclusive original jurisdiction over TGS's rates, operations, and services within the City; and

WHEREAS, the City cooperated with a coalition of similarly situated cities served by the Company that have joined together to facilitate the review and response to natural gas issues affecting rates charged in TGS's Central Texas Service Area and Gulf Coast Service Area ("CTSA Cities" and "GCSA Cities"); and

WHEREAS, on or about December 20, 2019, the Company filed a Statement of Intent with the City to increase rates in all municipalities exercising original jurisdiction within the City of Beaumont, the Central Texas Service Area, and the Gulf Coast Service Area by \$15,670,445, and to consolidate these Service Areas into the proposed Central-Gulf Coast Service Area; and

WHEREAS, TGS proposed February 6, 2020 as the effective date for its requested increase in rates; and

WHEREAS, the City passed resolution No. 2020-01 to suspend the effective date of TGS's requested rate increase for the maximum period allowed by law, until May 6, 2020; and

WHEREAS, the CTSA Cities and GCSA Cities hired and directed legal counsel and consultants to prepare a common response to the Company's requested system-wide rate increase and proposed consolidation of service areas, which resulted in a conclusion that TGS's rates are not reasonable, the proposed consolidation of services areas is not reasonable, and a recommendation that the rate request and consolidation be denied; and

WHEREAS, the GURA § 103.022 provides that costs incurred by CTSA Cities and GCSA Cities in ratemaking activities are to be reimbursed by the regulated utility.

THEREFORE, BE IT RESOLVED BY THE CITY COUNCIL OF THE CITY OF LOCKHART, TEXAS:

1. That the rates proposed by TGS to be recovered through its gas rates charged to customers located within the City limits are hereby found to be unreasonable and shall be denied.

2. That the Company shall continue to charge its existing rates to customers within the City and that said existing rates are reasonable.

3. That the City's reasonable rate case expenses shall be reimbursed by the Company.

4. That it is hereby officially found and determined that the meeting at which this Resolution is passed is open to the public as required by law and the public notice of the time, place, and purpose of said meeting was given as required.

5. A copy of this Resolution shall be sent to TGS, care of Stephanie G. Houle, Texas Gas Service Company, Barton Skyway IV, 1301 S. Mopac, Suite 400, Austin, Texas 78746 (Stephanie.Houle@onegas.com), and to Thomas Brocato at Lloyd Gosselink Rochelle & Townsend, P.C., 816 Congress Avenue, Suite 1900, Austin, Texas 78701 (tbrocato@lglawfirm.com).

PASSED AND APPROVED this \_\_\_\_\_ day of \_\_\_\_\_, 2020.

Lew White, Mayor

ATTEST:

Connie Constancio, City Secretary

APPROVED AS TO FORM:

Monte Akers, City Attorney

4161/0/8034347

HISTORY

### **RESOLUTION NO. 2020-01**

A RESOLUTION OF THE CITY OF LOCKHART, TEXAS SUSPENDING THE FEBRUARY 6, 2020 EFFECTIVE DATE **OF TEXAS GAS SERVICE COMPANY'S REQUESTED INCREASE TO PERMIT THE CITY TIME TO STUDY THE REQUEST AND TO ESTABLISH REASONABLE RATES:** APPROVING COOPERATION WITH OTHER CITIES IN THE TEXAS GAS SERVICE COMPANY'S CENTRAL TEXAS AND GULF COAST SERVICE AREAS; HIRING LEGAL AND CONSULTING SERVICES TO NEGOTIATE WITH THE COMPANY AND DIRECT ANY NECESSARY LITIGATION AND APPEALS; AUTHORIZING **INTERVENTION IN GUD NO. 10928 AT THE RAILROAD** COMMISSION: REQUIRING REIMBURSEMENT OF CITIES' RATE CASE EXPENSES; FINDING THAT THE MEETING AT WHICH THIS RESOLUTION IS PASSED IS OPEN TO THE PUBLIC AS REQUIRED BY LAW; **REQUIRING NOTICE OF THIS RESOLUTION TO THE** COMPANY AND LEGAL COUNSEL

WHEREAS, on or about December 20, 2019, Texas Gas Service Company, a Division of ONE Gas, Inc. ("TGS" or "Company"), pursuant to Gas Utility Regulatory Act § 104.102, filed with the City of Lockhart ("City") a Statement of Intent to change gas rates in all municipalities exercising original jurisdiction within the City of Beaumont, the Central Texas Service Area, and Gulf Coast Service Area, and to consolidate these Service Areas into the proposed Central-Gulf Service Area, effective February 6, 2020; and

WHEREAS, the City is a gas customer of TGS and a regulatory authority with exclusive original jurisdiction over the rates and charges of TGS within the City; and

WHEREAS, it is reasonable for the City of Lockhart to cooperate with other similarly situated cities in conducting a review of the Company's application and to hire and direct legal counsel and consultants and to prepare a common response and to negotiate with the Company and direct any necessary litigation; and

WHEREAS, the Gas Utility Regulatory Act § 104.107 grants local regulatory authorities the right to suspend the effective date of proposed rate changes for ninety (90) days; and

WHEREAS, Texas Gas Company has filed an application with the Railroad Commission, Gas Utilities Docket (GUD) No. 10928 that could become the docket into which appeals of city action on the TGS filing are consolidated; and

WHEREAS, the Gas Utility Regulatory Act § 103.022 provides that costs incurred by Cities in ratemaking activities are to be reimbursed by the regulated utility.

## THEREFORE, BE IT RESOLVED BY THE CITY COUNCIL OF THE CITY OF LOCKHART, TEXAS:

**SECTION 1.** That the February 6, 2020, effective date of the rate request submitted by TGS on or about December 20, 2019, be suspended for the maximum period allowed by law to permit adequate time to review the proposed changes and to establish reasonable rates.

**SECTION 2.** That the City is authorized to cooperate with other cities in the TGS service area to hire and direct legal counsel and consultants, negotiate with the Company, make recommendations to the City regarding reasonable rates and to direct any necessary administrative proceedings or court litigation associated with an appeal of a rate ordinance and the rate case filed with the City or Railroad Commission.

**SECTION 3.** That, subject to the right to terminate employment at any time, the City of Lockhart hereby authorizes the hiring of Thomas Brocato of the law firm of Lloyd Gosselink Rochelle & Townsend, P.C., and consultants to represent the City in all matters associated with the TGS application to increase rates and appeals thereof.

SECTION 4. That intervention in Railroad Commission GUD No. 10928 is authorized.

SECTION 5. That the City's reasonable rate case expenses shall be reimbursed by TGS.

**SECTION 6.** That it is hereby officially found and determined that the meeting at which this Resolution is passed is open to the public as required by law and the public notice of the time, place, and purpose of said meeting was given as required.

SECTION 7. A copy of this Resolution shall be sent to TGS, care of Stephanie G. Houle, Texas Gas Service Company, Barton Skyway IV, 1301 S. Mopac, Suite 400, Austin, Texas 78746 (Stephanie.Houle@onegas.com), and to Thomas Brocato at Lloyd Gosselink Rochelle & Townsend, P.C., 816 Congress Avenue, Suite 1900, Austin, Texas 78701 (tbrocato@lglawfirm.com).

PASSED AND APPROVED this

day of -2020.

CITY OF LOCKHART

APPROVED AS TO FORM:

Monte Akers City Attorney

2 of 2 Resolution 2020-01

ATTEST:

City Secretary

Connie Constancio, TRMC

# City of Lockhart, Texas

## Council Agenda Item Briefing Data

## COUNCIL MEETING DATE: April 7, 2020

AGENDA ITEM CAPTION: Discussion and/or action to consider Resolution 2020- 10 approving a new Municipal Maintenance Agreement (MMA) between the State of Texas and the City of Lockhart for the maintenance, control, supervision and regulation of certain State highways and/or portions of State highways in the City; and providing the execution of said agreement.

### **ORIGINATING DEPARTMENT AND CONTACT:** Public Works-Sean Kelley

#### ACTION REQUESTED:

□ ORDINANCE X RESOLUTION □ CHANGE ORDER □ AGREEMENT □ APPROVAL OF BID □ AWARD OF CONTRACT □ CONSENSUS □ OTHER

**BACKGROUND/SUMMARY/DISCUSSION:** Currently the City of Lockhart has a Municipal Maintenance Agreement (MMA) with TxDOT which was adopted on March 21, 2000. The current MMA speaks to the City and TxDOT regarding maintenance, operations and supervision on controlled access and non-controlled access State highways. Maintenance duties described in the MMA include but are not limited to striping, paving, sidewalk maintenance, crosswalks, drainage, sweeping, and snow/ice control.

Municipal Maintenance Agreements between cities and the State need to be updated as new highways are introduced and municipal boundaries change. The most notable change in the proposed MMA is the addition of map exhibits which includes **exclusions** of city maintenance to Park Road 10 and SH130 overpasses on SH142 and FM2001. The City boundaries have also changed after the initial MMA was signed in 2000 due to annexation which is shown in the new maps.

Once the Resolution for a new MMA is adopted, TxDOT will provide final versions of the agreement for the Mayor to sign. TxDOT will then distribute the copies of the new MMA.

#### PROJECT SCHEDULE (if applicable):

Finance Review initials

AMOUNT & SOURCE OF FUNDING: Funds Required: Account Number: Funds Available: Account Name:

FISCAL NOTE (if applicable):

Previous Council Action: March 21, 2000- Council adopted a Municipal Maintenance Agreement with TxDOT

COMMITTEE/BOARD/COMMISSION ACTION:

STAFF RECOMMENDATION/REQUESTED MOTION: Staff recommends approval of Resolution 2020-10

LIST OF SUPPORTING DOCUMENTS: Resolution 2020- 10, Previous MMA, New Draft-MMA, Exhibits of Highway Descriptions

Department Head initials:



#### **RESOLUTION 2020-10**

### A RESOLUTION APPROVING A NEW MUNICIPAL MAINTENANCE AGREEMENT (MMA) BETWEEN THE STATE OF TEXAS AND THE CITY OF LOCKHART FOR THE MAINTENANCE, CONTROL, SUPERVISION, AND REGULATION OF CERTAIN STATE HIGHWAYS AND/OR PORTIONS OF STATE HIGHWAYS IN THE CITY; AND PROVIDING THE EXECUTION OF SAID AGREEMENT.

WHEREAS, the City Council of the City of Lockhart recognizes the importance of establishing an agreement for maintenance of controlled access and non-controlled access highways; and

WHEREAS, Chapter 311 of the Transportation Code gives the City exclusive dominion, control, and jurisdiction over and under the public streets within its corporate limits and authorizes the City to enter agreements with the State to fix responsibilities for maintenance, control, supervision, and regulation of State highways within and through its corporate limits; and

WHEREAS, Section 221.002 of the Transportation Code authorizes the State, at its discretion, to enter agreements with cities to fix responsibilities for maintenance, control, supervision, and regulation of State highways within and through the corporate limits of such cities; and

WHEREAS, the Executive Director, acting for and in behalf of the Texas Transportation Commission, has made it known to the City that the State will assist the City in the maintenance and operation of State highways within such City, conditioned that the City will enter into agreements with the State for the purpose of determining the responsibilities of the parties thereto; and

WHEREAS, the City has requested the State to assist in the maintenance and operation of State highways within such City.

# NOW, THEREFORE, BE IT RESOLVED BY THE CITY COUNCIL OF THE CITY OF LOCKHART, TEXAS THAT:

**SECTION 1.** The certain agreement dated April 7, 2020, between the State of Texas and the City of Lockhart for maintenance, control supervision, and regulation of certain State Highways and/or portions of State Highways in the City of Lockhart be, and the same is, hereby approved; and that the Mayor is hereby authorized to execute said agreement on behalf of the City of Lockhart and transmit the same of the State of Texas for appropriate action.

PASSED and APPROVED this 7th day of April 2020.

CITY OF LOCKHART

Lew White, Mayor

APPROVED AS TO FORM:

Connie Constancio, TRMC City Secretary

ATTEST:

Monte Akers City Attorney

## MUNICIPAL MAINTENANCE AGREEMENT



Form 1038 (Rev. 03/12) Page 1 of 6

STATE OF TEXAS	S
STATE OF TEAAS	Э

COUNTY OF TRAVIS

THIS AGREEMENT made this	day of	20	, by and between
		and the second	and the second second second second

the State of Texas, hereinafter referred to as the "State," party of the first part, and the City of

(population \_\_\_\_\_\_, 2010, latest Federal Census) acting by and through its duly authorized officers,

hereinafter called the "City," party of the second part.

#### WITNESSETH

WHEREAS, Chapter 311 of the Transportation Code gives the City activity dominion, control, and jurisdiction over and under the public streets within its corporate limits and authorized in City to enter agreements with the State to fix responsibilities for maintenance, control, supervision, and regulation of State highways within and through its corporate limits; and

WHEREAS, Section 221.002 of the Transportation Cove authorizes the State, at its discretion, to enter agreements with cities to fix responsibilities for maintenance control, supervision, and regulation of State highways within and through the corporate limits of such cities; and

WHEREAS, the Executive Director, acting for and m behalf of the Texas Transportation Commission, has made it known to the City that the State will assist the Sity in the maintenance and operation of State highways within such City, conditioned that the City will enter into agreements with the State for the purpose of determining the responsibilities of the parties thereto; and

WHEREAS, the City has requested the State to assist in the maintenance and operation of State highways within such City:

#### AGREEMENT

NOW, THEREFORE, in consideration of the premises and of the mutual covenants and agreements of the parties hereto to be by them respectively kept and performed, it is agreed as follows:

For this agreement, the use of the words "State Highway" shall be construed to mean all numbered highways that are part of the State's Highway System.

#### COVERAGE

- 1. This agreement is intended to cover and provide for State participation in the maintenance and operation of the following classifications of State Highways within the City:
  - A. Non-Controlled Access highways or portions thereof which are described and/or graphically shown as "State Maintained and Operated" highways in Exhibit "A," which is attached hereto and made a part hereof.
  - B. All State highways or portions thereof which have been designated by the Texas Transportation Commission or maintained and operated as Controlled Access Highways and which are described and/or graphically shown in Exhibit "B," which is attached hereto and made a part hereof.
- 2. In the event that the present system of State highways within the City is changed by cancellation, modified routing, or new routes, the State will terminate maintenance and operation and this agreement will become null and void on those portions of the highways which are no longer on the State Highway System; and the full effect and all conditions of this agreement will apply to the changed highways or new highways on the State Highway System within the City; and they shall be classified as "State Maintained and Operated" under paragraph 1 above, unless the execution of a new agreement on the changed or new portions of the highways is requested by either the City or the State.
- 3. Exhibits that are a part of this agreement may be changed with both parties' written concurrence. Additional exhibits may also be added with both parties' written concurrence.

#### GENERAL CONDITIONS

- 1. The City authorizes the State to maintain and opprare the State highways covered by this agreement in the manner set out herein.
- This agreement is between the State and the City only. No person or entity may claim third party beneficiary status under this contract or any of its provisions, nor may any non-party sue for personal injuries or property damage under this contract.
- 3. This agreement is for the purpose of a fining the authority and responsibility of both parties for maintenance and operation of State highways through the City. This agreement shall supplement any special agreements between the State and the City for the maintenance, operation, and/or construction of the State highways covered herein, and this agreement shall oupersede any existing Municipal Maintenance Agreements.
- 4. Traffic regulations, in Juding speed limits, will be established only after traffic and engineering studies have been completed by the State und/or City and approved by the State.
- 5. The State will erect and maintain all traffic signs and associated pavement markings necessary to regulate, warn, and guide traffic on State highways within the State right-of-way except as mentioned in this paragraph and elsewhere in this agreement. At the intersections of off-system approaches to State highways, the City shall install and maintain all stop signs, yield signs, and one-way signs and any necessary stop or yield bars and pedestrian crosswalks outside the main lanes or outside the frontage roads, if such exist. The City shall install and maintain all street name signs except for those mounted on State maintained traffic signal poles or arms or special advance street name signs on State right-of-way. All new signs installed by the City on State right-of-way shall meet or exceed the latest State breakaway standards and be in accordance with the *Texas Manual on Uniform Traffic Control Devices*, latest edition and revision. All existing signs shall be upgraded on a maintenance replacement basis to meet these requirements
- 6. Subject to approval by the State, any State highway lighting system may be installed by the City provided the City shall pay or otherwise provide for all cost of installation, maintenance, and operation except in those installations specifically covered by separate agreements between the City and State.

- 7. The City shall enforce the State laws governing the movement of loads which exceed the legal limits for weight, length, height, or width as prescribed by Chapters 621, 622, and 623 of the Transportation Code for public highways outside corporate limits of cities. The City shall also, by ordinance/resolution and enforcement, prescribe and enforce lower weight limits when mutually agreed by the City and the State that such restrictions are needed to avoid damage to the highway and/or for traffic safety.
- 8. The City shall prevent future encroachments within the right-of-way of the State highways and assist in removal of any present encroachments when requested by the State except where specifically authorized by separate agreement; and prohibit the planting of trees or shrubbery or the creation or construction of any other obstruction within the right-of-way without prior approval in writing from the State.
- 9. Traffic control devices such as signs, traffic signals, and pavement markings, with respect to type of device, points of installation and necessity, will be determined by traffic and engineering studies. The City shall not install, maintain, or permit the installation of any type of traffic control device which will affect or influence the use of State highways unless approved in writing by the State. Traffic control devices installed prior to the date of this agreement are hereby made subject to the terms of this agreement and the City agrees to the removal of such devices which affect or influence the use of State highways unless their continued use is approved in writing by the State. It is understood that basic approval for future installations of traffic control signals by the State or as a joint project with the City, will be indicated by the proper City official's signature on the title sheet of the plans. Both parties should retain a copy of the signed title sheet or a letter signed by both parties acknowledging which signalized intersections are covered by this agreement. Any special requirements not covered within this agreement will be covered under a separate agreement.
- 10. New construction of sidewalks, ramps or other accessibility related items shall comply with current ADA standards. The city is responsible for the maintenance of the selfems.
- 11. If the City has a driveway permit process that has been submitted to and approved by the State, the City will issue permits for access driveways on State Hohway routes and will assure the grantee's conformance, for proper installation and maintenance of access driveway facilities, with either a Local Access Management Plan that the City has adopted by ordinance and submitted to the State or, if the City has not adopted by ordinance and submitted to the State or, if the City does not have an approved city-wide driveway permit process, the State will issue access driveway permits on State highway routes in accordance with the City's Local Access Management Plan, adopted by city ordinance and submitted to the State or, if the City has not adopted by ordinance driveway permit process, the State will issue access driveway permits on State highway routes in accordance with the City's Local Access Management Plan, adopted by city ordinance and submitted to the State or, if the City has not adopted by ordinance and submitted a Local Access Management Plan, the State's "Regulations for Access Triveways for access Driveways to State Highways" and the State's access Management Plan, adopted by city ordinance and submitted to the State or, if the City has not adopted by ordinance and submitted a Local Access Management Plan, the State's "Regulations for Access Driveways to State, Highways" and the State's Access Management Manual.
- 12. The use of unused right-sf-way and areas beneath structures will be determined by a separate agreement

#### NON-CONTROLLED ACCESS HIGHWAYS

The following specific conditions and responsibilities shall be applicable to non-controlled access State highways in addition to the "General Conditions" contained herein above. Non-controlled access State highways or portions thereof covered by this section are those listed and/or graphically shown in Exhibit "A."

#### State's Responsibilities (Non-Controlled Access)

- 1. Maintain the traveled surface and foundation beneath such traveled surface necessary for the proper support of same under vehicular loads encountered and maintain the shoulders.
- 2. Assist in mowing and litter pickup to supplement City resources when requested by the City and if State resources are available.
- 3. Assist in sweeping and otherwise cleaning the pavement to supplement City resources when requested by the City and if State resources are available.

- Assist in snow and ice control to supplement City resources when requested by the City and if State resources are available.
- 5. Maintain drainage facilities within the limits of the right-of-way and State drainage easements. This does not relieve the City of its responsibility for drainage of the State highway facility within its corporate limits.
- 6. Install, maintain, and operate, when required, normal regulatory, warning and guide signs and normal markings (except as provided under "General Conditions" in paragraph 5). In cities with less than 50,000 population, this also includes school safety devices, school crosswalks, and crosswalks installed in conjunction with pedestrian signal heads. This does not include other pedestrian crosswalks. Any other traffic striping desired by the City may be placed and maintained by the City subject to written State approval.
- 7. Install, operate, and maintain traffic signals in cities with less than 50,000 population.
- 8. In cities equal to or greater than 50,000 population, the State may provide for installation of traffic signals when the installation is financed in whole or in part with federal-aid funds if the City agrees to enter into an agreement setting forth the responsibilities of each party.

#### City's Responsibilities (Non-Controlled Access)

- 1. Prohibit angle parking, except upon written approval by the State after traffic and engineering studies have been conducted to determine if the State highway is of sufficient width to parmit angle parking without interfering with the free and safe movement of traffic.
- 2. Install and maintain all parking restriction signs, pedestrian prostwalks [except as provided in paragraph 6 under "State's Responsibilities (Non-Controlled Access)"], parking stripes and special guide signs when agreed to in writing by the State. Cities greater than or equal to 50,000 population will also install, operate, and maintain all school safety devices and school crosswalks.
- 3. Signing and marking of intersecting city streets with State highways will be the full responsibility of the City (except as provided under "General Conditions" in paragraph 5).
- 4. Require installations, repairs, removes or adjustments of publicly or privately owned utilities or services to be performed in accordance with Texa. Department of Transportation specifications and subject to approval of the State in writing.
- 5. Retain all functions and responsibilities for maintenance and operations which are not specifically described as the responsibility of the state. The assistance by the State in maintenance of drainage facilities does not relieve the City of its responsibility for drainage of the State highway facility within its corporate limits except where participation by the State is specifically covered in a separate agreement between the City and the State.
- Install, maintain, and operate all traffic signals in cities equal to or greater than 50,000 population. Any variations
  will be handled by a separate agreement.
- 7. Perform mowing and litter pickup.
- 8. Sweep and otherwise clean the pavement.
- 9. Perform snow and ice control.

#### CONTROLLED ACCESS HIGHWAYS

The following specific conditions and responsibilities shall be applicable to controlled access highways in addition to the "General Conditions" contained herein above. Controlled access State highways or portions thereof covered by this section are those listed and/or graphically shown in Exhibit "B."

#### State's Responsibilities (Controlled Access)

- 1. Maintain the traveled surface of the through lanes, ramps, and frontage roads and foundations beneath such traveled surface necessary for the proper support of same under vehicular loads encountered.
- Mow and clean up litter within the outermost curbs of the frontage roads or the entire right-of-way width where no frontage roads exist and assist in performing these operations between the right-of-way line and the outermost curb or crown line of the frontage roads in undeveloped areas.
- 3. Sweep and otherwise clean the through lanes, ramps, separation structures or roadways and frontage roads.
- 4. Remove snow and control ice on the through lanes and ramps and assist in these operations as the availability of equipment and labor will allow on the frontage roads and grade separation structures or roadways.
- 5. Except as provided under "General Conditions" in paragraph 5, the State will install and maintain all normal markings and signs, including sign operation if applicable, on the main lanes and frontage roads. This includes school safety devices, school crosswalks and crosswalks installed on frontage roads in conjunction with pedestrian signal heads. It does not include other pedestrian crosswalks.
- 6. Install, operate and maintain traffic signals at ramps and frontage road intersections unless covered by a separate agreement.
- 7. Maintain all drainage facilities within the limits of the right-of-way and State drainage easements. This does not relieve the City of its responsibility for drainage of the highway facility within its corporate limits.

#### **City's Responsibilities (Controlled Access)**

- 1. Prohibit, by ordinance or resolution and through enforcement, all parking on frontage roads except when parallel parking on one side is approved by the State in writing. Prohibit all parking on main lanes and ramps and at such other places where such restriction is necessary for satisfactory operation of traffic, by passing and enforcing ordinances/resolutions and taking other appropriate action in addition to full compliance with current laws on parking.
- 2. When considered necessary and desirable by both the City and the State, the City shall pass and enforce an ordinance/resolution providing for one-way traffic on the frontage roads except as may be otherwise agreed to by separate agreements with the State.
- 3. Secure or cause to be secured the approval of the State before any utility installation, repair, removal or adjustment is undertation, crossing over or under the highway facility or entering the right-of-way. In the event of an emergency, it being evident that immediate action is necessary for protection of the public and to minimize property damage and loss of investment, the City, without the necessity of approval by the State, may at its own responsibility and risk make necessary emergency utility repairs, notifying the State of this action as soon as practical.
- 4. Pass necessary ordinances/resolutions and retain its responsibility for enforcing the control of access to the expressway/freeway facility.
- 5. Install and maintain all parking restriction signs, pedestrian crosswalks (except as mentioned above in paragraph 5 under "State's Responsibilities") and parking stripes when agreed to by the State in writing. Signing and marking of intersecting city streets to State highways shall be the full responsibility of the City (except as discussed under "General Conditions" in paragraph 5).

#### TERMINATION

All obligations of the State created herein to maintain and operate the State highways covered by this agreement shall terminate if and when such highways cease to be officially on the State highway system; and further, should either party fail to properly fulfill its obligations as herein outlined, the other party may terminate this agreement upon 30 days written notice. Upon termination, all maintenance and operation duties on non-controlled access State highways shall revert to City responsibilities, in accordance with Chapter 311 of the Texas Transportation Code. The State shall retain all maintenance responsibilities on controlled access State highways in accordance with the provisions of Chapter 203 of the Texas Transportation Code and 23 United States Code Section 116.

Said State assumption of maintenance and operations shall be effective the date of execution of this agreement by the Texas Department of Transportation.

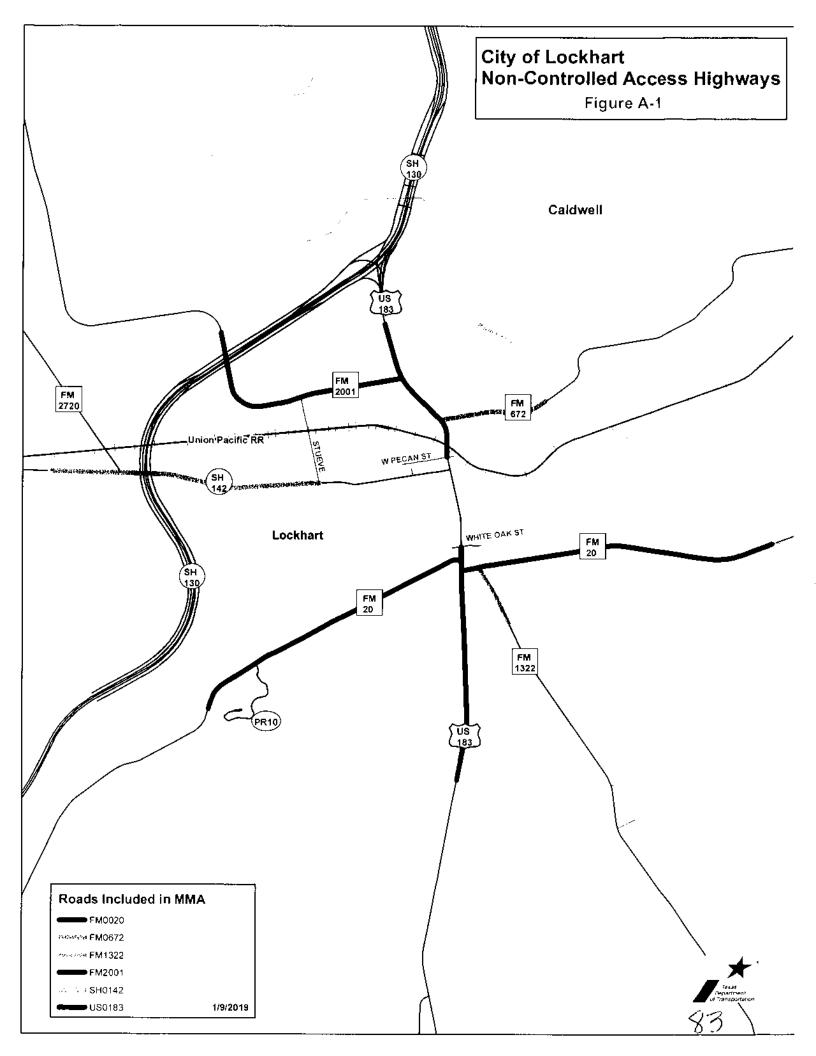
IN 1		<b>DF</b> , the parties have he	ereunto affixed their signatures, the City of
on the	day of	, 20	, and the Texas Department of Transportation, on the day
of	. 20, 20,		
			THE TAPE OF TEXAS
ATTEST:			Executed and approved for the Texas Transportation
CITY OF			and/or carrying out the orders, and established policies or work programs heretofore approved and
BY		1	authorized by the Texas Transportation Commission
	(Title of Sig	ning Official)	А
			(District Engineer)
			District
	$\langle$		
		•	

The Texas Department of Transportation maintains the information collected through this form. With few exceptions, you are entitled on request to be informed about the information that we collect about you. Under Sections 552.021 and 552.023 of the Government Code, you also are entitled to receive and review this information. Under Section 559.004 of the Government Code, you are also entitled to have us correct information about you that is incorrect. For more information, call 512/416-3048.

**NOTE:** To be executed in duplicate and supported by Municipal Maintenance Ordinance/Resolution and City Secretary Certificate.

	TABLE 1 NON-CONTROLLED ACCESS HIGHWAYS (SEE FIGURE A-1)
HWY	DESCRIPTION
US183*	From .55 miles N. of FM 2001 to Pecan Street
US183*	From White Oak St. to S. City limit
FM2001***	From W. City Limit to US183
FM672	From US183 to E. City Limit
SH142**	From W. City Limit to US183
FM20	From W. City Limit to East City Limit
FM1322	From FM20 to S. City Limit
* Excludes US18:	3 from Pecan Street to White Oak Street (Figure A-2)
** Excludes SH14 ** Excludes SH13	2 from Stueve Road to intersection of US183 (Figure A-2) 0 concessions responsible for maintenance with SH130 on FM142 (Figure A-4)
***Excludes SH13 (Figure A-4)	0 concessions responsible for maintenance with SH130 on FM2001

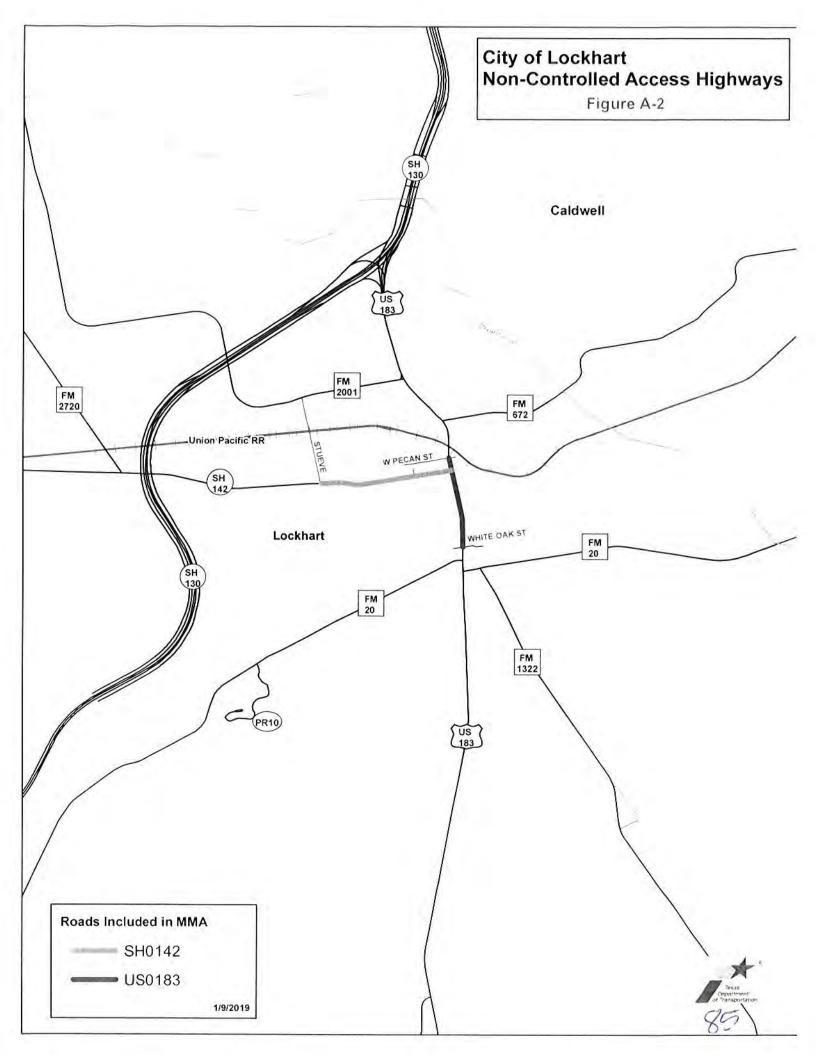
Maintenance Activity/Facility-Type	Responsibility	
	State	City
Traffic control signs and pavement striping/marking, highway routing signs.	x	
All payment base and surface maintenance, repair, reconstruction, and resurfacing.	x	
Assist with mowing, sweeping, cleaning and litter control to supplement City resources when requested by the City and if State resources are available.	x	
Assist with snow and ice control to supplement City resources when requested by the City and if State resources are available.	x	
All pedestrian and bicycle assets including pedestrian bridges, pedestrian rails, sidewalks, curb ramps, shared use path, bike lanes, bikeways or trails.		x
Drainage facilities outside of normal highway right-of-way.		x
All duties not specifically delineated as being State's responsibility.	_	x



## TABLE 2 NON-CONTROLLED ACCESS HIGHWAYS (SEE FIGURE A-2)

HWY	DESCRIPTION
US183	From Pecan Street to White Oak Street
SH142	From Stueve Road to intersection of US183

Maintenance Activity/Facility-Type	Responsibility	
	State	City
Traffic control signs and pavement striping/marking, highway routing signs.	x	
All payment base and surface maintenance, repair, reconstruction, and resurfacing.	x	
Assist with snow and ice control to supplement City resources when requested by the City and if State resources are available.	X	
All pedestrian and bicycle assets including pedestrian bridges, pedestrian rails, sidewalks, curb ramps, shared use path, bike lanes, bikeways or trails.		X
Drainage facilities outside of normal highway right-of-way.		X
All duties not specifically delineated as being State's responsibility.		Х



## TABLE 3 NON-CONTROLLED ACCESS HIGHWAYS (SEE FIGURE A-3)

(SEE FIGURE A-3)			
HWY	DESCRIPTION		
PR10	Entire Roadway		

Maintenance Activity/Facility-Type	Responsibility	
	State	City
Traffic control signs and pavement striping/marking, highway routing signs.	X	
All payment base and surface maintenance, repair, reconstruction, and resurfacing.	×	
Roadway maintenance responsibilities.	X	

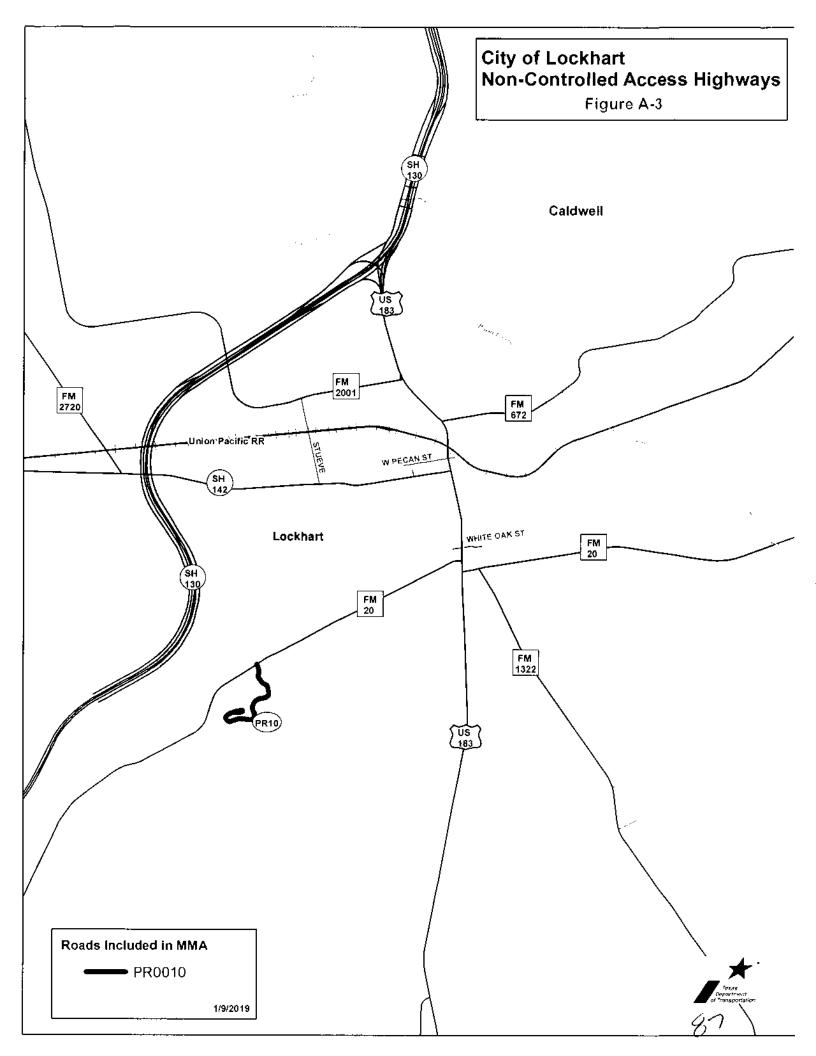
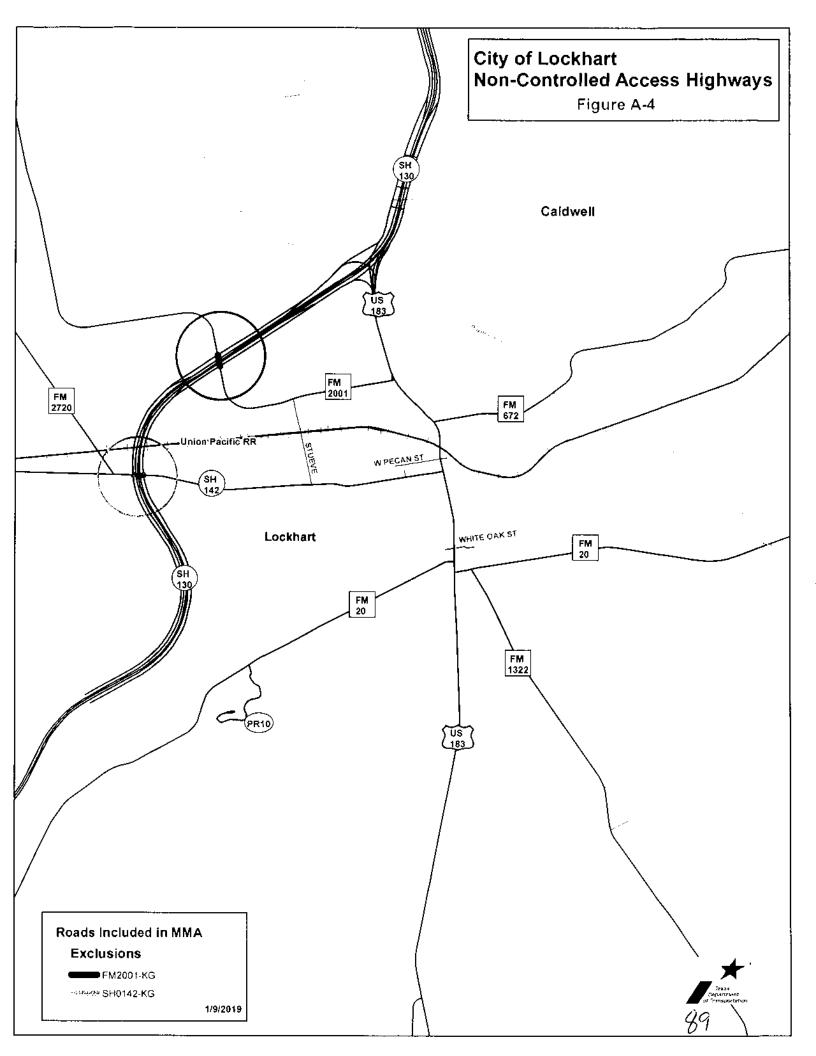


	TABLE 4 ROADS INCLUDED IN MMA WITH EXCLUSIONS (SEE FIGURE A-4)
HWY	DESCRIPTION
FM2001	SH130 concessions responsible for maintenance with SH130 on FM2001
SH142	SH130 concessions responsible for maintenance with SH130 on SH142



HISTORY

Texas Department of Transportation

P.O. DRAWER 15426 • AUSTIN, TEXAS 78761-5426 • (512) 832-7000

March 30, 2000

Honorable Ray Sanders City of Lockhart P O Box 239 Lockhart, Texas 78644

RE: Municipal Maintenance Agreement

Dear Mayor Sanders:

Attached is a finalized Municipal Maintenance Agreement between the City of Lockhart and the Texas Department of Transportation. The City's prompt attention to this matter is appreciated.

I look forward to working with you and if you should have any questions, please call me at 512/832-7058.

Sincerely,

Warcie Schipull

Darcie Schipuli Staff Support Supervisor Austin District

Enclosure (1) cc: Danny:Smith, P.E. James Petty

#STORY

Form 1038 Revised 09/96

#### MUNICIPAL MAINTENANCE AGREEMENT

STATE OF TEXAS \*

#### **COUNTY OF TRAVIS \***

THIS AGREEMENT made this <u>21st</u> day of <u>Opticle</u>, 20<u>0</u>, by and between the State of Texas, hereinafter referred to as the "State", party of the first part, and the City of <u>Lockhart</u>, <u>Caldwell</u> County, Texas (population <u>9205</u>, 19<u>20</u>, latest Federal Census) acting by and through its duly authorized officers, hereinafter called the "City", party of the second part.

#### WITNESSETH

WHEREAS, Chapter 311 of the Transportation Code gives the City exclusive dominion, control, and jurisdiction over and under the public streets within its corporate limits and authorizes the City to enter agreements with the State to fix responsibilities for maintenance, control, supervision, and regulation of State highways within and through its corporate limits; and

WHEREAS, Section 221.002 of the Transportation Code authorizes the State, at its discretion, to enter agreements with cities to fix responsibilities for maintenance, control, supervision, and regulation of State highways within and through the corporate limits of such cities; and

WHEREAS, the Executive Director, acting for and in behalf of the Texas Transportation Commission, has made it known to the City that the State will assist the City in the maintenance and operation of State highways within such City, conditioned that the City will enter into agreements with the State for the purpose of determining the responsibilities of the parties thereto; and

WHEREAS, the City has requested the State to assist in the maintenance and operation of State highways within such City:

## AGREEMENT

NOW, THEREFORE, in consideration of the premises and of the mutual covenants and agreements of the parties hereto to be by them respectively kept and performed, it is agreed as follows:

For this agreement the use of the words "State Highway" shall be construed to mean all numbered highways that are part of the State's Highway System.

HISTORY

#### COVERAGE

- 1. This agreement is intended to cover and provide for State participation in the maintenance and operation of the following classifications of State highways within the City:
  - A. Non-Controlled Access highways or portions thereof which are described and/or graphically shown as "State Maintained and Operated" highways in Exhibit "A", which is attached hereto and made a part hereof.
  - B. All State highways or portions thereof which have been designated by the Texas Transportation Commission or maintained and operated as Controlled Access Highways and which are described and/or graphically shown in Exhibit "B", which is attached hereto and made a part hereof.
- 2. In the event that the present system of State highways within the City is changed by cancellation, modified routing, or new routes, the State will terminate maintenance and operation and this agreement will become null and void on those portions of the highways which are no longer on the State Highway System; and the full effect and all conditions of this agreement will apply to the changed highways or new highways on the State Highway System within the City; and they shall be classified as "State Maintained and Operated" under paragraph 1 above, unless the execution of a new agreement on the changed or new portions of the highways is requested by either the City or the State.
- Exhibits that are a part of this agreement may be exchanged with both parties written concurrence. Additional exhibits may also be added with both parties written concurrence.

#### GENERAL CONDITIONS

1. The City authorizes the State to maintain and operate the State highways covered by this agreement in the manner set out herein.

..

- 2. This agreement is for the purpose of defining the authority and responsibility of both parties for maintenance and operation of State highways through the City. This agreement shall supplement any special agreements between the State and the City for the maintenance, operation and/or construction of the State highways covered herein, and this agreement shall supersede any existing Municipal Maintenance Agreements.
- 3. Traffic regulations, including speed limits, will be established only after traffic and engineering studies have been completed by the State and/or City and approved by the State.
- 4. The State will erect and maintain all traffic signs and associated pavement markings necessary to regulate, warn, and guide traffic on State highways within the State right-of-way except as mentioned in this paragraph and elsewhere in this agreement. At the intersections of off-system approaches to State highways, the City shall install and maintain all stop signs, yield signs and one-way signs and any necessary stop or yield bars and pedestrian crosswalks outside the main lanes or outside the frontage roads if such exist. The City shall install and maintain all street name signs except for those mounted on State maintained traffic signal poles or arms or special advance street name signs on State right-of-way. All new signs installed by the City on State right-of-way shall meet or exceed the latest State breakaway standards and be in accordance with the Texas Manual on Uniform Traffic Control Devices, latest edition and revision. All existing signs shall be upgraded on a maintenance replacement basis to meet these requirements.
- 5. Subject to approval by the State, any State highway lighting system may be installed by the City provided the City shall pay or otherwise provide for all cost of installation, maintenance, and operation except in those installations specifically covered by separate agreements between the City and State.

HISTORY

- 6. The City shall enforce the State laws governing the movement of loads which exceed the legal limits for weight, length, height, or width as prescribed by Chapters 621, 622 and 623 of the Transportation Code for public highways outside corporate limits of cities. The City shall also, by ordinance/resolution and enforcement, prescribe and enforce lower weight limits when mutually agreed by the City and the State that such restrictions are needed to avoid damage to the highway and/or for traffic safety.
- 7. The City shall prevent future encroachments within the right-of-way of the State highways and assist in removal of any present encroachments when requested by the State except where specifically authorized by separate agreement; and prohibit the planting of trees or shrubbery or the creation or construction of any other obstruction within the right-of-way without prior approval in writing from the State.
- 8. Traffic control devices, such as signs, traffic signals, and pavement markings, with respect to type of device, points of installation and necessity, will be determined by traffic and engineering studies. The City shall not install, maintain, or permit the installation of any type of traffic control device, which will affect or influence the use of State highways unless approved in writing by the State. Traffic control devices installed prior to the date of this agreement are hereby made subject to the terms of this agreement and the City agrees to the removal of such devices which affect or influence the use of State highways unless their continued use is approved in writing by the State. It is understood that basic approval for future installations of traffic control signals by the State or as a joint project with the City, will be indicated by the proper City official's signature on the title sheet of the plans. Both parties should retain a copy of the signed title sheet or a letter signed by both parties acknowledging which signalized intersections are covered by this agreement. Any special requirements not covered within this agreement will be covered under a separate agreement.
  - 9. Should the City have a city-wide driveway permit process, the City will issue permits for access driveways and will assure the grantee's conformance, for proper installation and maintenance of access driveway facilities in accordance with "Regulations for Access Driveways to State Highways" adopted by the Texas Department of Transportation or with other standards and specifications for the design, construction, and maintenance details subject to approval in writing by the State. Should the City not have a city-wide driveway permit process, the State may issue access driveway permits on State highway routes in accordance with its "Regulations for Access Driveways to State Highways".
  - 10. The use of unused right-of-way and areas beneath structures will be determined by a separate agreement.

#### NON-CONTROLLED ACCESS HIGHWAYS

The following specific conditions and responsibilities shall be applicable to non-controlled access State highways in addition to the "General Conditions" contained herein above. Non-controlled access State highways or portions thereof covered by this section are those listed and/or graphically shown in Exhibit "A".

#### State's Responsibilities (Non-Controlled Access)

- 1. Maintain the traveled surface and foundation beneath such traveled surface necessary for the proper support of same under vehicular loads encountered and maintain the shoulders.
- Assist in mowing and litter pickup to supplement City resources when requested by the City and if State resources are available.
- Assist in sweeping and otherwise cleaning the pavement to supplement City resources when requested by the City and if State resources are available.

HISTORY

- 4. Assist in snow and ice control to supplement City resources when requested by the City and if State resources are available.
- 5. Maintain drainage facilities within the limits of the right-of-way and State drainage easements. This does not relieve the City of its responsibility for drainage of the State highway facility within its corporate limits.
- 6. Install, maintain and operate, when required, normal regulatory, warning and guide signs and normal markings (except as provided under "General Conditions" in paragraph number 4). In cities with less than 50,000 population, this also includes school safety devices, school crosswalks, and crosswalks installed in conjunction with pedestrian signal heads. This does not include other pedestrian crosswalks. Any other traffic striping desired by the City may be placed and maintained by the City subject to written State approval.
- 7. Install, operate and maintain traffic signals in cities with less than 50,000 population.
- 8. In cities equal to or greater than 50,000 population, the State may provide for installation of traffic signals when the installation is financed in whole or in part with federal-aid funds if the City agrees to enter into an agreement setting forth the responsibilities of each party.

#### City's Responsibilities (Non-Controlled Access)

- 1. Prohibit angle parking, except upon written approval by the State after traffic and engineering studies have been conducted to determine if the State highway is of sufficient width to permit angle parking without interfering with the free and safe movement of traffic.
- 2. Install and maintain all parking restriction signs, pedestrian crosswalks (except as provided in paragraph number 6 above), parking stripes, and special guide signs when agreed to in writing by the State. Cities greater than or equal to 50,000 population will also install, operate and maintain all school safety devices and school crosswalks.
- 3. Signing and marking of intersecting city streets with State highways will be the full responsibility of the City (except as provided under "General Conditions" in paragraph number 4).
- 4. Require installations, repairs, removals or adjustments of publicly or privately owned utilities or services to be performed in accordance with Texas Department of Transportation specifications and subject to approval of the State in writing.
- 5. Retain all functions and responsibilities for maintenance and operations, which are not specifically described as the responsibility of the State. The assistance by the State in maintenance of drainage facilities does not relieve the City of its responsibility for drainage of the State highway facility within its corporate limits except where participation by the State is specifically covered in a separate agreement between the City and the State.
- 6. Install, maintain and operate all traffic signals in cities equal to or greater than 50,000 population. Any variations will be handled by a separate agreement.
- 7. Perform mowing and litter pickup.
- 8. Sweep and otherwise clean the pavement.
- 9. Perform snow and ice control.

HISTORY

#### CONTROLLED ACCESS HIGHWAYS

The following specific conditions and responsibilities shall be applicable to controlled access highways in addition to the "General Conditions" contained herein above. Controlled access State highways or portions thereof covered by this section are those listed and/or graphically shown in Exhibit "B".

#### State's Responsibilities (Controlled Access)

- 1. Maintain the traveled surface of the through lanes, ramps, and frontage roads and foundations beneath such traveled surface necessary for the proper support of same under vehicular loads encountered.
- Mow and clean up litter within the outermost curbs of the frontage roads or the entire right-of-way width where no frontage roads exist, and assist in performing these operations between the right-of-way line and the outermost curb or crown line of the frontage roads in undeveloped areas.
- Sweep and otherwise clean the through lanes, ramps, separation structures or roadways and frontage roads.
- Remove snow and control ice on the through lanes and ramps and assist in these operations as the availability of equipment and labor will allow on the frontage roads and grade separation structures or roadways.
- 5. Except as provided under "General Conditions" in paragraph number 4, the State will install and maintain all normal markings and signs, including sign operation if applicable, on the main lanes and frontage roads. This includes school safety devices, school crosswalks, and crosswalks installed on frontage roads in conjunction with pedestrian signal heads. It does not include other pedestrian crosswalks.
- 6. Install, operate, and maintain traffic signals at ramps and frontage road intersections unless covered by a separate agreement.
- Maintain all drainage facilities within the limits of the right-of-way and State drainage easements. This
  does not relieve the City of its responsibility for drainage of the highway facility within its corporate
  limits.

#### City's Responsibilities (Controlled Access)

- 1. Prohibit, by ordinance or resolution and through enforcement, all parking on frontage roads except when parallel parking on one side is approved by the State in writing. Prohibit all parking on main lanes and ramps and at such other places where such restriction is necessary for satisfactory operation of traffic, by passing and enforcing ordinances/resolutions and taking other appropriate action in addition to full compliance with current laws on parking.
- 2. When considered necessary and desirable by both the City and the State, the City shall pass and enforce an ordinance/resolution providing for one-way traffic on the frontage roads except as may be otherwise agreed to by separate agreements with the State.
- 3. Secure or cause to be secured the approval of the State before any utility installation, repair, removal or adjustment is undertaken, crossing over or under the highway facility or entering the right-of-way. In the event of an emergency, it being evident that immediate action is necessary for protection of the public and to minimize property damage and loss of investment, the City, without the necessity of approval by the State, may at its own responsibility and risk make necessary emergency utility repairs, notifying the State of this action as soon as practical.
- Pass necessary ordinances/resolutions and retain its responsibility for enforcing the control of access to the expressway/freeway facility.

HISTORY

5. Install and maintain all parking restriction signs, pedestrian crosswalks (except as mentioned above in paragraph number 5 under "State's Responsibilities"), and parking stripes when agreed to by the State in writing. Signing and marking of intersecting city streets to State highways shall be the full responsibility of the City (except as discussed under "General Conditions" in paragraph number 4).

#### TERMINATION

All obligations of the State created herein to maintain and operate the State highways covered by this agreement shall terminate if and when such highways cease to be officially on the State highway system; and further, should either party fail to properly fulfill its obligations as herein outlined, the other party may terminate this agreement upon 30 days written notice. Upon termination, all maintenance and operations duties on non-controlled access State highways shall revert to City responsibilities, in accordance with Chapter 311 of the Texas Transportation Code. The State shall retain all maintenance responsibilities on controlled access State highways in accordance with the provisions of Chapter 203 of the Texas Transportation Code, 23 United States Code § 116 and the State's Interstate Maintenance Guidelines as approved by the Federal Highway Administration in accordance with 23 CFR § 635 Subpart E.

Said State assumption of maintenance and operations shall be effective the date of execution of this agreement by the Texas Department of Transportation.

IN WITNESS WHEREOF, the parties have hereunto affixed their signatures, the City of <u>Lockhart</u> on the <u>21</u> day of <u>March</u>, 2000, and the Texas Department of Transportation, on the <u>Both</u>day of <u>March</u>, 2000.

ATTEST:

CITY SECRETARY

CITY OF LOCKHART BY

THE STATE OF TEXAS

Certified as being executed for the purpose and effect of activating and/or carrying out the orders, established policies, or work programs heretofore approved and authorized by the Texas Transportation Commission under the authority of Minute Order No. <u>1000002</u>.

District Engineer Austin District

NOTE: To be executed in duplicate and supported by Municipal Maintenance Ordinance/Resolution and City Secretary Certificate.

HISTORY

Lockhart City Limits Exhibit A - Non-Controlled Access Highway

#### 1. STATE RESPONSIBILITY

- A. Maintenance of the following Highways shall include: Base & Surface, Striping, Signs and assist in Snow & Ice Removal. Assist in sweeping and otherwise cleaning the pavement, in mowing and cleaning of litter; and the maintenance of roadway ditches.
  - 1. US 183: From Lockhart's north city limits to Pecan Street.
  - 2. US 183: From White Oak Street to Lockhart's south city limits
  - 3. SH 142: From Lockhart's west city limits to Stueve Road.
  - 4. FM 20: From Lockhart's west city limits to Lockhart's cast city limits
  - 5. FM 672: From US 183 to Lockhart's east city limits
  - 6. FM 1322: From FM 20 to Lockhart's south city limits
  - 7. FM 2001: From Lockhart's west city limits to the intersection of US 183
- B. Maintenance of the following Highways shall include: Base and Surface, Striping, Signs and Assist in Snow and Ice Removal.
  - 1. US 183: From Pecan Street to White Oak Street.
  - 2. SH 142: From Stueve Road to the intersection of US 183.

#### **II. CITY RESPONSIBILITY**

- A. Maintenance of the following Highways shall include: All duties, which are not specifically delineated as being the States responsibility in "I-A" above.
  - 1. US 183: From Lockhart's north city limits to Pecan Street.
  - 2. US 183: From White Oak Street to Lockhart's south city limits
  - 3. SH 142: From Lockhart's west city limits to Stueve Road.
  - 4. FM 20: From Lockhart's west city limits to Lockhart's east city limits
  - 5. FM 672: From US 183 to Lockhart's east city limits
  - 6. FM 1322: From FM 20 to Lockhart's south city limits
  - 7. FM 2001: From Lockhart's west city limits to the intersection of US 183.
- B. Maintenance of the following highways shall include: All duties, which are not specifically delineated as being the States responsibility in "I-B" above.
  - 1. US 183: From Pecan Street to White Oak Street.
  - 2. SH 142: From Stueve Road to the intersection of US 183.

NOTE: Maintenance of sidewalks are the responsibility of the City as stated under Item 5, City's Responsibilities, under Non-Controlled Access Highways.

HISTORY

48



(512) 398-3461 • FAX (512) 398-5103 P. O. Box 239 • Lockhart, Texas 78644 308 West San Antonio Street

STATE OF TEXAS

COUNTY OF CALDWELL

I, Connie Ortiz, the duly appointed, qualified and acting city secretary of the City of Lockhart, Texas, hereby certify that the foregoing pages constitute a true and correct copy of a resolution duly passed by the City Council at a meeting held on March 21, AD, 2000, at 7:30 o'clock p.m.

To certify which, witness my hand and seal of the City of Lockhart, TEXAS, this due 21<sup>st</sup> day of March 2000, at Lockhart Texas.

City Secretary of the City of Lockhart, Texas

HISTORY

#### **RESOLUTION 00-10**

A RESOLUTION APPROVING THE AGREEMENT DATED MARCH 21, 2000, BETWEEN THE STATE OF TEXAS AND THE CITY OF LOCKHART FOR THE MAINTENANCE, CONTROL, SUPERVISION, AND REGULATION OF CERTAIN STATE HIGHWAYS AND/OR PORTIONS OF STATE HIGHWAYS IN THE CITY OF LOCKHART; AND PROVIDING FOR THE EXECUTION OF SAID AGREEMENT.

BE IT RESOLVED BY THE CITY COUNCIL OF THE CITY OF LOCKHART:

SECTION 1. That the certain agreement dated March 21, 2000, between the State of Texas and the City of Lockhart for maintenance, control, supervision, and regulation of certain State Highways and/or portions of State Highways in the City of Lockhart be, and the same is, hereby approved; and that the Mayor is hereby authorized to execute said agreement on behalf of the City of Lockhart and to transmit the same of the State of Texas for appropriate action.

PASSED and APPROVED this 21st day of March 2000.

Ray Sanders Mayor

ATTEST:

A. Orta

Connie A. Ortiz City Secretary

## City of Lockhart, Texas

Council Agenda Item Briefing Data

#### COUNCIL MEETING DATE: April 7, 2020

**AGENDA ITEM CAPTION:** Discussion and/or action regarding Ordinance 2020-08 of the City Council of the City of Lockhart, Texas creating the Lockhart COVID-19 Economic Recovery Fund; Amending Sec. 2-207 of the Lockhart Code of Ordinances to dissolve the Economic Development Loan Commission; Transferring funds in the Lockhart Revolving Loan Fund Program to the General Fund and appropriating the same for use in the Lockhart COVID-19 Economic Recovery Economic Recovery Fund; Providing for repealing of conflicts, severability and savings and an effective date.

ORIGINATING DEPARTMENT AND CONTACT: Mike Kamerlander mkamerlander@lockharttx.org

#### ACTION REQUESTED:

 X ORDINANCE
 Image: Resolution
 Image: Change order
 Image: Agreement

 Image: Approval of Bid
 Image: Award of Contract
 Image: Consensus
 Image: Other

## BACKGROUND/SUMMARY/DISCUSSION:

The COVID-19 pandemic has caused many businesses to temporarily shut down due to governmental orders to help stop the spread of the virus. As such, small businesses are in need of support to help them weather this pandemic and be able to open again once it is over. The COVID-19 Economic Recovery Loan Program will provide a one-time loan to affected businesses in accordance with the rules and qualifications in the loan application document. The loans are intended to bridge a company until a larger loan can be closed through another source.

PROJECT SCHEDULE (if applicable): As soon as possible.

## AMOUNT & SOURCE OF FUNDING:

Funds Required:\$235,000.00Account Number:225-3402Funds Available:\$235,000.00Account Name:Economic Development Revolving Loan Program

FISCAL NOTE (if applicable): Previous Council Action: None

COMMITTEE/BOARD/COMMISSION ACTION: None

STAFF RECOMMENDATION/REQUESTED MOTION: Staff recommends approval.

LIST OF SUPPORTING DOCUMENTS: Ordinance No. 2020-08; COVID-19 Economic Recovery Loan Program Application

Department Head initials:

's Review:

Finance Review initials

#### ORDINANCE NO. 2020-08

AN ORDINANCE OF THE CITY COUNCIL OF THE CITY OF COVID-19 LOCKHART, TEXAS CREATING THE LOCKHART ECONOMIC RECOVERY FUND; AMENDING SEC. 2-207 OF THE LOCKHART CODE OF ORDINANCES TO DISSOLVE THE ECONOMIC DEVELOPMENT LOAN COMMISSION; TRANSFERRING FUNDS IN THE LOCKHART REVOLVING LOAN FUND PROGRAM TO THE GENERAL FUND AND APPROPRIATING THE SAME FOR USE IN THE LOCKHART COVID-19 ECONOMIC RECOVERY FUND: ESTABLISHING A PROCEDURE FOR ADMINISTERING THE LOCKHART COVID-19 ECONOMIC RECOVERY FUND; PROVIDING FOR REPEALING OF CONFLICTS, SEVERABILITY AND SAVINGS AND AN EFFECTIVE DATE

WHEREAS, the world-wide pandemic caused by the Coronavirus and COVID-19 has and continues to cause loss of jobs, closing of businesses, and economic hardship within the City of Lockhart; and

WHEREAS, the City of Lockhart has a revolving loan fund for which funds have been appropriated and which is administered with the assistance and guidance of an advisory committee called the Economic Development Loan Commission; and

WHEREAS, the City Council finds that a public purpose will be accomplished by establishing a fund, to be called the Lockhart COVID-19 Economic Recovery Fund, to provide loans to local businesses in order to help retain jobs and to meet other economic exigencies brought about by or in connection with the aforesaid pandemic; and

WHEREAS, the City Council has determined that it is the best interest of the City to dissolve the aforesaid Economic Development Loan Commission and to transfer funds heretofore appropriated for the revolving loan fund to the general fund for use under the Lockhart COVID-19 Economic Recovery Fund:

## NOW THEREFORE BE IT ORDAINED BY THE CITY COUNCIL OF THE CITY OF LOCKHART, TEXAS, that:

Section 1. Recitals incorporated. The aforesaid recitals are adopted and incorporated herein for all purposes.

Section 2. Creation of Fund. There is hereby created the Lockhart COVID-19 Economic Recovery Fund ("the Fund").

Section 3. Amendment. Section 2.207 of the Code of Ordinances of the City of Lockhart is amended by deletion of subsection (2) b of that Section, which currently reads "Economic Development Loan Commission" and replacing that subsection with "Reserved."

Section 4. Transfer of Funds. Funds heretofore appropriated or budgeted for use under the Lockhart Revolving Loan Fund are hereby transferred to the City's general fund for use under the Lockhart COVID-19 Economic Recovery Fund.

Section 5. Administration and Direction. The City Council shall have the sole discretion on how to administer the Lockhart COVID-19 Economic Recovery Fund, and directs the City Manager to establish criteria for identifying local businesses and entities that may qualify for loans, to draft application forms, documents, and procedures necessary for making such loans in amounts and durations that will most accomplish a public purpose, awarding such loans, and providing a report to the City Council at least once per month regarding the recipients and details of such loans, unless and until the City Council directs otherwise.

Section 6. Repealer. All provisions of the Code of Ordinances of the City of Lockhart codified or uncodified, in conflict with the provisions of this Ordinance are hereby repealed, and all other provisions of the Code of Ordinances of the City of Luling codified or uncodified, not in conflict with the provisions of this Ordinance shall remain in full force and effect.

Section 7. Severability. It is hereby declared to be the intention of the City Council that the sections, paragraphs, sentences, clauses, and phrases of this Ordinance are severable, and if any phrase, clause, sentence, or section of this Ordinance shall be declared unconstitutional or invalid by any court of competent jurisdiction, such unconstitutionality or invalidity shall not affect any other remaining phrase, clause, sentence, paragraph or section of this Ordinance.

Section 8. Savings. The repeal of any Ordinance or part of Ordinances effectuated by the enactment of this Ordinance shall not be construed as abandoning any action now pending under or by virtue of such Ordinance or as discontinuing, abating, modifying or altering any penalty accruing or to accrue, or as affecting any rights of the municipality under any section or provisions at the time of passage of this Ordinance.

Section 9. Effective Date. This ordinance shall become effective and be in full force ten days from the date of its passage.

## PASSED AND ADOPTED on this the 7th day of April 2020.

## **CITY OF LOCKHART**

Lew White, Mayor

ATTEST:

APPROVED AS TO FORM:

Connie Constancio, TRMC, City Secretary

Monte Akers, City Attorney



**COVID-19 Economic Recovery Loan Program Application** 

1. Applicant Information		
Contact Name(s):		
Name of Business:		
Address:		,
Contact Phone:	Email Address:	
2. Information on Business		
Overhead Only (\$5,000):	Overhead and personnel (\$7,500)	<u>.</u>
Typical Monthly Revenue:	Typical Monthly Expenses:	Own or Rent? (circle one)
Purpose(s) of Loan Request:		
Cash on Hand and in Banks:	Name of Primary Financial Instituti	ion:
Have you approached your bank a	bout financial assistance? Yes	No
Number of Years in Business:	Number of Years at	Current Location:
Number of Full-Time Employees:	Number of Part-Time or Se	easonal Employees:
3. <u>Commitment</u>		
I agree to adhere to the COVID-19	Emergency Loan Program guidelines as esta	ablished by the City of
Contraction and the second		

Signature of Applicant

Date

Please return this application and your most recent tax return to the Lockhart Economic Development Corporation. Submissions by email are preferred (send to <u>mkamerlander@lockhart-tx.org</u>), but hard copies will be accepted at 308 W. San Antonio Lockhart, Texas 78644. Please note that our lobby is currently closed to the public, but you may set up an appointment if necessary. Call 512-398-3461 for more information.



## **COVID-19 Economic Recovery Loan Program Application**

## Background

The City of Lockhart is implementing a COVID-19 Emergency Loan Program to provide assistance to local businesses suffering from financial impacts related to the COVID-19 (coronavirus) pandemic. The purpose of this program is to provide working capital for personnel costs, rent, utilities, etc. for existing small business enterprises within the city of Lockhart, Texas. The City will provide loans in the amounts of \$5,000 with a possible additional \$2,500, according to the operation needs of the business. If the applicant's business is currently closed due to the COVID-19 pandemic, that business will receive \$5,000 to help with overhead costs. If the business is still operating, such as a restaurant and also has personnel costs, that business will be eligible for an additional \$2,500 for a maximum of \$7,500. All loans will have a 36-month repayment schedule and will not be charged interest if paid in full by the maturity date. A promissory note must be executed. No payments will be required prior to October 1, 2020. The application period for this loan will remain open until September 30, 2020; until funding has been exhausted; or until the City determines that its program goals have been satisfied.

## **Eligibility & Consideration**

In order to qualify for funding under this program, the applicant must meet all of the following criteria:

- The business must be located in the corporate city limits of Lockhart, and must be in compliance with all applicable zoning, land use, and other ordinances.
- Proof of applicant's ownership of the business, or proof that the owner of such business has approved the application for loan funds, shall be required.
- The applicant must be current on all property and sales taxes due and must show evidence of payroll taxes withheld and remitted.
- The applicant must submit a balance sheet and profit-and-loss statements for the last six months.
- There is a limit of one loan per twelve-month period per applicant.
- The City is the sole and final authority in determining eligibility for funding.
- Non-Qualifying Business: Businesses that do not qualify for this loan program are considered essential businesses and are the following:
  - Grocery stores, big box stores, farmer's and food markets
  - Liquor, wine and beer stores
  - Construction and real estate development and sales

- New or used automotive sales
- Banks, lending and financial institutions
- Gas stations and convenience stores
- Non-profit entities, organizations or associations
- Medical and health providers and related service companies and vendors
- Auto mechanics and auto repair shops
- Plumbers, HVAC technicians and electricians

If you have questions, or for assistance with your application, please contact Mike Kamerlander at the EDC ((512) 398-3461 or <u>mkamerlander@lockhart-tx.org</u>).

# City of Lockhart, Texas

Council Agenda Item Briefing Data

COUNCIL MEETING DATE: April 7, 2020

AGENDA ITEM CAPTION: Discussion and/or action regarding release of lis pendeds on file for property located at 715 East Live Oak Street

**ORIGINATING DEPARTMENT AND CONTACT:** Administration

### ACTION REQUESTED:

□ ORDINANCE	RESOLUTION	CHANGE ORDER	□ AGREEMENT
APPROVAL OF BID	AWARD OF CONTRACT	CONSENSUS	X OTHER

### BACKGROUND/SUMMARY/DISCUSSION:

In February 2020, the City Attorney was contacted about matters regarding the release of the lis pendens for property located at 715 East Live Oak Street that was filed in May 1991 in connection with an eminent domain lawsuit the City of Lockhart filed on a .230-acre tract at 715 East Live Oak Street pursuant to the Federal Aviation Association's (FAA) determination that an emergency landing strip should be constructed in the event the City of Austin airport was constructed near Manor . The City used an attorney named Samuel R. Graham, funded by the FAA, and he filed a lis pendens notice on the tract, after which the City of Austin abandoned plans to build an airport near Manor, and the eminent domain proceeding went no further.

This property currently has a 15' utility easement where the City has an 8" water main. The release of the lis pendens will not affect this easement, and the City has no current or foreseeable plans to acquire the property. The lis pendens notice should have been released approximately 29 years ago and there is no justification not to issue the release the lis pendens for this property at this time.

## PROJECT SCHEDULE (if applicable): N/A

AMOUNT & SOURCE OF FUNDING:

Finance Review initials

Funds Required: N/A Account Number: N/A Funds Available: N/A Account Name: N/A

FISCAL NOTE (if applicable): None.

COMMITTEE/BOARD/COMMISSION ACTION: None.

STAFF RECOMMENDATION/REQUESTED MOTION: City Attorney and staff recommend the release on the lis pendens on the property located at 715 East Market Street

LIST OF SUPPORTING DOCUMENTS: Attorney Memo, Release of Lis Pendens, Utility Easement, Map

Department Head initials:





Attorney-Client Communication

## MEMORANDUM

TO: Mayor, City Council, City Manager, City of Lockhart

FROM: Monte Akers, City Attorney

DATE: March 18, 2020

RE: Release of Lis Pendens, 715 East Live Oak Street

In mid-February I was contacted by an Austin attorney named Sam Graham in regard to a notice of lis pendens on file in Caldwell County for a tract of .230 acres in Lockhart located at 715 E. Live Oak Street.

A "lis pendens" is a notice filed in deed records stating that the ownership of real property is the subject of a pending legal action and that anyone who purchases does so subject to any claims asserted in the action, so that its value might be diminished.

Mr. Graham was hired in 1991 to work on acquisition of property, some of which was in Lockhart, for emergency landing strips required by the Federal Aviation Agency in the event the City of Austin built a new airport near Manor. The landing strips would not have been part of the airport in Manor, but for expansion of the Lockhart landing strips in the event that plans intended for Manor had to make emergency landings nearby. Funding was from the FAA, which was to also reimburse Lockhart's expenses

The lot at 715 E. Live Oak was owned by Genaro Luna, who is now 93 years old, and it was one of the properties identified by the City of Lockhart in an eminent domain lawsuit filed in 1991 that was subsequently dismissed when Austin decided to make Bergstrom its new airport, but for some reason, the lis pendens on Mr. Luna's lot was not released. Mr. Luna's son, Robert Luna, had notified Mr. Graham to request its release in order that the lot may be sold.

City staff verified the location and that the City has no interest or need to acquire the property. A city water line crosses the tract, but the City has a valid easement for it. There does not appear to be any reason not to release the lis pendens by execution and recording of the document prepared for that purpose.

STATE OF TEXAS	§
	ş
COUNTY OF CALDWELL	ş

## RELEASE OF LIS PENDENS

#### RECITALS

A. On May 15, 1991, the City of Lockhart, Texas filed a Notice of Lis Pendens in the real property records of Caldwell County, Texas, pursuant to a lawsuit styled City of Lockhart v. Guadalupe Navarro, et al bearing Cause No. 310E in Caldwell County, Texas.

B. The Notice of Lis Pendens was recorded in Volume 58 at Page 783, in the official real property records of Caldwell County, Texas.

C. The lawsuit described above has been dismissed.

D. The address of the property is 715 East Live Oak Street.

#### RELEASE

NOW, THEREFORE, the City of Lockhart, Texas, through its Mayor, cancels and releases the Notice of Lis Pendens previously filed upon the property identified as Caldwell County Property ID 17860, more particularly described as .230 acre tract of land out the Byrd Lockhart, survey, Caldwell County, Texas (715 East Live Oak Street) such property being located between and perpendicular to E. Live Oak and Sycamore Street, as depicted and described in the Exhibit "A," attached to the aforesaid Notice of Lis Pendens recorded at Volume 58, Page 786, Deed Records of Caldwell County.

Witness my hand, this \_\_\_\_\_ day of \_\_\_\_\_, 2020.

City of Lockhart, Texas

Lew White, Mayor

Attest:

Connie Constancio, City Secretary

## Acknowledgment

STATE OF TEXAS §
S
COUNTY OF §
CALDWELL

This instrument was acknowledged before me on the \_\_\_\_\_ day of \_\_\_\_\_, 2020 by Lew White, Mayor of the City of Lockhart, on behalf of the City.

(Seal)

Notary Public's Signature

My commission expires:

After Recording Return to:

City of Lockhart Attn: City Secretary 308 W. San Antonio Lockhart, Texas 78644 THE STATE OF TEXAS ) COUNTY OF CALDWELL )

14. 8

KNOW ALL MEN BY THESE PRESENTS:

2 - 3

883

That, I, Genaro Luna

for and in consideration of the sum of ONE AND NO/100 (\$1.00) DOLLAR to it cash in hand paid by CITY OF LOCKHART, TEXAS, the receipt of which is acknowledged, and the further consideration of the benefits to be derived by it on account of the construction, reconstruction and maintenance by the City of Lockhart, Texas of public utilities in and through its certain premises hereinafter described;

Do hereby GIVE and GRANT to the City of Lockhart, Texas, a municipal corporation of Caldwell County, Texas, the right to construct, reconstruct perpetually maintain public utilities together with all necessary appurtenances thereto in, upon and across the following described parcels or tract of land situated in Caldwell County, Texas, to-wit:

A utility easement 15 feet wide along the east line of the property owned by Genaro Luna and being described as 1/4 acre B. Lockhart. Such property being located between and perpendicular to E. Live Oak and Sycamore Street.

TO HAVE AND TO HOLD the same perpetually to the City of Lockhart, Texas, its successors and assigns, together with the right and privilege at any and all times to enter said premises, or any part thereof, for the purpose of constructing, reconstructing and maintaining said public utilities, and for making connections therewith; all upon the conditions that the City of Lockhart, Texas, will at all times, after doing any work in connection with the construction, reconstruction or repair of said public utilities, or any appurtenances thereof, restore said premises to the condition in which same were found before such work was undertaken, R Las A Basil

and that in the use of said rights and privileges herein granted the City of Lockhart, Texas, will not create a nuisance or do any act that will be detrimental to said premises.

THE STATE OF TEXAS )

COUNTY OF CALDWELL )

BEFORE ME, the undersigned authority, on this day personally appeared

Genaro Luna

known to me to be the person whose name is subscribed to the foregoing instrument and acknowledged to me that he executed the same for the purposes and consideration therein expressed.

GIVEN UNDER MY HAND AND SEAL OF OFFICE, on this the \_\_28th day of

March , A. D., 19 77 .

COUNT

THE STATE OF TEXAS


I, WILLIE B BANISTER, Clerk of the County Court of Caldwell County, Texas do hereby certify that the foregoing instrument of writing dated the <u>28</u> day of <u>March</u> A. D. 1977, with its Certificate of authentication was filed for record in office on the <u>28</u> day <u>March</u> A. D. 1977, at <u>9:00</u> o'clock A. M., and duly recorded this <u>29</u> day of <u>March</u> A. D. 1977, at <u>10:30</u> o'clock <u>A.M.</u>, in the <u>Deed</u> <u>Records of said County, in Volume <u>385</u> on pages <u>566</u>. WITNESS my hand and the seal of office, at office in the City of Lockhart, on the day and year last above</u>

WITNESS my hand and the seal of office, at office in the City of Lockhart, on the day and year last above written. WILLIE B BANISTER





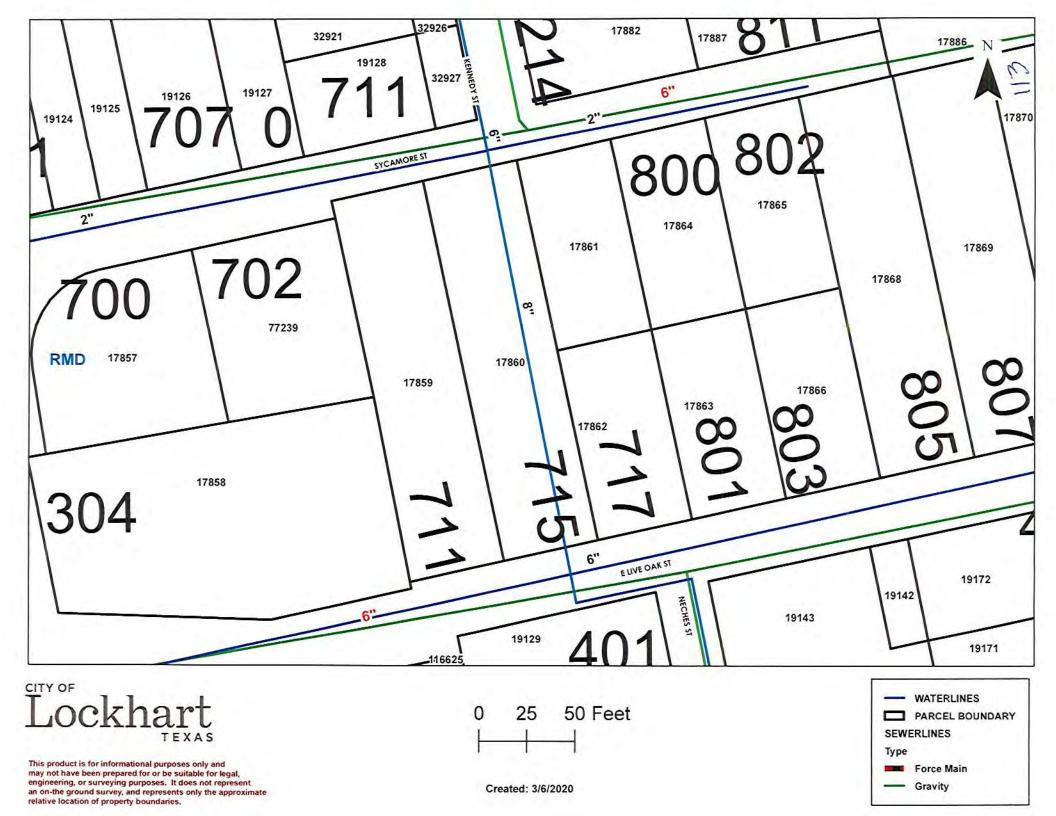




ېتې مورند چې مورند چې

112

•



# City of Lockhart, Texas

Council Agenda Item Briefing Data

#### COUNCIL MEETING DATE: April 7, 2020

AGENDA ITEM CAPTION: Discussion and presentation regarding implementation of additional safety measures at Summerside Subdivision along South Highway 183.

ORIGINATING DEPARTMENT AND CONTACT: Public Works-Sean Kelley

#### ACTION REQUESTED:

□ ORDINANCE □ RESOLUTION □ CHANGE ORDER □ AGREEMENT □ APPROVAL OF BID □ AWARD OF CONTRACT □ CONSENSUS X OTHER

#### BACKGROUND/SUMMARY/DISCUSSION:

Discussion and presentation regarding traffic study findings, completed and future safety measures for traffic at Summerside Subdivision and South Highway 183.

The attached report will provide details about proposed safety measures at Summerside.

PROJECT SCHEDULE (if applicable): N/A

AMOUNT & SOURCE OF FUNDING:

Finance Review initials

Funds Required: N/A Account Number: N/A Funds Available: N/A Account Name: N/A

FISCAL NOTE (if applicable): None.

Previous Council Action: None.

STAFF RECOMMENDATION/REQUESTED MOTION: None.

LIST OF SUPPORTING DOCUMENTS: Public Works Report

Department Head initials:





(512) 398-3461 • FAX (512) 398-5103 P.O. Box 239 • Lockhart, Texas 78644 308 West San Antonio Street

# REPORT

#### IMPLEMENTATION OF SAFETY MEASURES INTERSECTION OF SUMMERSIDE AVENUE AND SOUTH COLORADO STREET BY PUBLIC WORKS

#### Traffic Study Finding and Action from TxDOT

- During TxDOT's latest traffic study (2020) they found that the average speed was 71 mph near the Summerside Subdivision entrance off South Colorado Street (S. Hwy 183). The current speed limit in front of this subdivision is 65 mph. Based on this study, TxDOT will be able to extend the 55mph speed limit further south of the city limits approximately by 0.3 miles to CR 213.
- This speed reduction request to reduce the speed from 65mph to 55mph in front of the entrance of Summerside was taken to the Texas Transportation Commission in the end of March. Our TxDOT representatives are obtaining confirmation of its approval, which would include issuing a work order to make the speed limit changes.
- Once the work order is issued for the speed limit reduction, TxDOT crews will make the change. Due to the COVID-19 situation, TxDOT is running at limited capacity which may affect the timing of the placement of the reduced speed signs.

#### Completed Improvements intersection of Summerside Ave. and S. Colorado St.

 The City requested to change the 100-watt high pressure sodium light at the intersection to a 400-watt equivalent LED light. Bluebonnet Electric replaced the light with the new LED light fixture on March 16<sup>th</sup>. The new fixture increased the visibility of the entrance of the subdivision.

#### Lighted Message Boards and Digital Speed Signs

Staff has been working with TxDOT to determine out the logistics of placing some type
of message board or digital speed sign to increase motorist awareness of the
Summerside intersection. The State controls the highway and the intersection of
Summerside and Colorado Street. This intersection is also outside of the city limits.
Any sign/message board improvements will have to be: 1) located in the city limits; 2)
crashworthy; and, 3) be approved by the Traffic Section of TxDOT prior to installation
of the improvement.

- Recently the City of Elgin placed a digital speed limit sign on their city limit signs on US 290. Specifications were submitted to TxDOT's Traffic Section for approval of these signs. The signs they choose had a programable element where you could personalize messages beneath the speed of the vehicle like: "Thank You" to drivers who are within the speed limit; "Slow Down" to drivers who are within 10 mph; or "Too Fast" to vehicle exceeding 10mph over the speed limit or any customizable message. It's reported that programable messages help correct driver behavior with an average decrease of 25% in overall speed. These units have an extended radar range of over 1,000' and can be battery powered or installed with solar panels. These units are \$3,075 each and have been approved by TxDOT for use in State Right-Of-Way.
- Staff also explored the use of digital message boards which are commonly used during construction and for events. They are helpful with delivering specific information to the public and offer solar power with battery backups. The price range for these types of units is \$16,500-\$18,500 per unit. Extended use of these type of signs would require special clearance from TxDOT since they are designed to be mobile units and are not intended to be left for long periods of time.

#### Future Improvements

- During the Traffic Impact Analysis for Section 3A of the Summerside Subdivision, it was
  determined by TxDOT that a "Right Turning Lane" on FM1322 be constructed to enter
  the subdivision. This is the section that will connect Summerside Subdivision to FM1322
  and will provide the residents of the neighborhood an alternative when entering or leaving
  the subdivision. Construction of Section 3A is yet to be determined.
- The trigger for additional improvements such as a dedicated turning lane on US 183 in front of Summerside Avenue is a total build out of the subdivision. This includes all phases of the residential sections and the three commercial lots that front US 183. Staff will pursue additional improvements to the intersection of US183 and Summerside Avenue as we continue our discussion with TxDOT to assist us in this matter.







# The EVOLIS Radar Speed Sign ...Portable, Affordable and EXTREMELY Effective

The portable, pole-mounted **EVOLIS Radar Speed Sign** is the ideal trafficcalming tool for any traffic scenario and environment. At only 19lbs, constructed from robust ABS Injection Molded Resin, the Evolis RSS was ingeniously designed for easy portability and product longevity.

The superior Doppler radar technology incorporated within the Evolis Radar Speed Sign offers an extended vehicle detection range of over 1,000 feet. The high visibility of the 14" speed digits, enabled by 3 rows of ultra-bright, tri-color, LEDs combined with the simultaneous display of programmable messages, helps correct driver behavior with an average **decrease of 25% in overall speed!** 

The EVOLIS RSS is available as a battery-operated or solar-powered, fulloption package, including all the necessary power accessories for immediate functionality. Each pack also includes bi-directional traffic data collection and comprehensive traffic analysis software, elevating the EVOLIS Radar Speed Sign from an effective traffic calming device to **an indispensable ally in speed infraction prevention and enforcement**. This sophisticated service has **NO** subscription fees and the updates are entirely **FREE** for life!

The GLOBAL favorite! 13,000+ EVOLIS Radar Speed Signs installed in 8,000+ communities WORLDWIDE!

# Each Package Includes:

- ✓ 28"X 28" Evolis Radar Speed Sign (2 power choices)
- ✓ Highly visible 14" speed digits: 3 rows of tri-color LEDs
- Customizable message display
- Bi-directional traffic data collection
- ✓ Comprehensive analysis & configuration software
- ✓ FREE updates & NO subscription fees!
- ✓ Bluetooth<sup>®</sup> + smartphone app
- ✓ Mounting kit & specific accessories for solar or battery-operated packs
- ✓ 2 year warranty

🔍 (646) 878-6259 🛛 💦 www.elancity.net / sales@elancity.net





# The EVOLIS Radar Speed Sign ...Portable, Affordable and EXTREMELY Effective

SPEED DISPLAY					
SPEED DIGITS	Height: 14", Display: 7 segment				
"YOUR SPEED" legend	1.26" Highway-Gothic font				
LEDs	Ultra-bright, 3-row thick LEDs. Amber-only mode or tri-color: Amber, Green and Red.				
LED ANGLE	30° cone angle, auto-dimming				
VISIBILITY	1,000+ feet				
POWER CONSUMPTION	Ultra-low power consumption. Average <5W				
FLASH RATE	Default setting: 54 cycles/minute. Configurable				
TEXT DISPLAY					
LEDs	Ultra-bright, Amber				
MESSAGES	Pre-programmed or entirely personalized				
SIZE-FONT / GRAPHICS	Choice of size and font, 1 or 2 lines of text				
DETECTION					
DOPPLER RADAR	Bidirectional, K-Band, 24.125 GHz (FCC part 15 compliant)				
ACCURACY	+/- 1 Mph, 99% accuracy				
BEAM WIDTH	12° Horizontal – 25° Vertical				
SPEED DETECTION	5 – 160 Mph				
DETECTION RANGE	500ft to 1,000ft (configurable)				
CASING					
MATERIAL	Robust, anti-corrosive ABS injection molded resin; Curved polycarbonate front face				
SIZE / WEIGHT	Dimensions: 28"H x 28"W x 6"D Weight: 19lbs. (without batteries)				
WATERPROOF RATING	NEMA 4R / IP 65				
COLOR	UV treated light grey (other colors available)				
TEMPERATURE RESISTANCE	-40° F to +140° F (operational in extreme weather conditions)				
ELECTRICAL SAFETY FEATURES	Two fuses (internal and external), internal pressure safety valve				
BATTERY ENCLOSURE	Capacity to hold up to 2 batteries; manual dial for factory setting speed thresholds + SP				
CONFIGURATION	copacity to note up to 2 batteries, manual diarior factory setting speed tillesholds + sr				
EVOCOM Software	Software for radar configuration + FREE updates				
COMMUNICATION					
THRESHOLDS	USB, Bluetooth, EVOMOBILE Smartphone application and GPRS (Optional)				
TIMER MODE (School-zone mode)	Speed (min, limit, max), anti-racing, flashing, color change (if activated)				
STEALTH MODE	Alternative speed threshold: up to 2 settings / 4 time slots per day				
TRAFFIC DATA ANALYSIS	Continuous traffic data collection with blank display				
EVOGRAPH Software	Software for traffic data analysis + FREE updates & NO subscription fees ever				
SPEED	Average and maximum speed, 85th percentile, distribution per speed group				
COUNT	Estimated vehicle count				
TYPE	Bi-directional, time-stamped data				
MEMORY STORAGE	Up to 1 million vehicles				
FORMAT	Charts and graphs in Excel and/or Pdf form, for easy report printing				
POWER OPTIONS					
"Solar-Mobile": Solar-powered	Portable, fully autonomous, powered through solar panel and batteries				
"Ultra-Mobile": Battery-operated	Portable, fully battery-powered with average 7 day autonomy, includes external charge				
"AC": City lighting (available in certain states)	Stationary, powered by battery charged through and dependent on city lighting				
ACCESSORIES					
MOUNTING KITS	Curved, ABS-injected resin, universal mounting-bar (pole and pole straps not included)				
SOLAR PANEL	32" X 37", 80 watt solar panel w/ aluminum bracket mounting kit				
BATTERIES	12V/22AH batteries included: AC X 1, Solar-Mobile X 2, Ultra-Mobile X 4				
EXTERNAL CHARGER	12V external battery charger (included in Ultra-Mobile pack)				



Elan City Inc. 10-34 44<sup>th</sup> Drive, Long Island City, NY, 11101

# City of Lockhart, Texas

#### Council Agenda Item Briefing Data

#### COUNCIL MEETING DATE: April 7, 2020

#### AGENDA ITEM CAPTION:

Discuss, consider and take appropriate action on Resolution 2020-12 extending the City's Local Disaster Declaration, incorporating the Governor's Executive Order GA-14 and the Caldwell County Judge's Order of March 24, 2020, and addressing other matters related to COVID-19.

#### ORIGINATING DEPARTMENT AND CONTACT: Mayor Lew White and Steve Lewis, City Manager

#### ACTION REQUESTED:

 ORDINANCE
 X RESOLUTION
 CHANGE ORDER
 AGREEMENT

 APPROVAL OF BID
 AWARD OF CONTRACT
 CONSENSUS
 OTHER

#### BACKGROUND/SUMMARY/DISCUSSION:

The attached Resolution provides that the City will indefinitely extend the Local Disaster Declaration to incorporate the provisions of Governor Greg Abbott's Executive Order GA-14 issued on March 31, 2020. The Resolution also delegates the City Manager the ability to suspend disconnection and collection of payments for utility bills.

The Resolution will be effective immediately upon passage and will remain in effect upon the conclusion of the disaster whereby the Council shall thereafter rescind it.

#### PROJECT SCHEDULE (if applicable): N/A

#### AMOUNT & SOURCE OF FUNDING:

Funds Required: N/A Account Number: N/A Funds Available: N/A Account Name: N/A Finance Review initials

initials

FISCAL NOTE (if applicable):

COMMITTEE/BOARD/COMMISSION ACTION: None.

STAFF RECOMMENDATION/REQUESTED MOTION:

None – Council discretion.

#### LIST OF SUPPORTING DOCUMENTS:

Resolution 2020-12 and Governor Greg Abbott's Executive Order GA-14.

Department Head initials:

#### **RESOLUTION NO. 2020-12**

A RESOLUTION OF THE CITY COUNCIL OF THE CITY OF LOCKHART EXTENDING THE CITY'S LOCAL DISASTER DECLARATION, INCORPORATING THE GOVERNOR'S EXECUTIVE ORDER GA-14 AND THE CALDWELL COUNTY JUDGE'S ORDER OF MARCH 24, 2020; ADDRESSING OTHER RELATED MATTERS; AND PROVIDING AN EFFECTIVE DATE.

WHEREAS, on March 17, 2020, the Mayor of the City of Lockhart, Texas, issued a Declaration of Local State of Disaster related to Coronavirus pandemic, effective for seven days, which declaration was amended on March 19, 2020; and

WHEREAS, on March 24, 2020 the City Council of Lockhart voted by minute order to extend the Mayor's Declaration (hereafter "the City's Local Disaster Declaration") until April 7, 2020; and

WHEREAS, on March 24, 2020, the County Judge of Caldwell County, Texas issued a "Stay Home/Stay Safe Order ("the County Order") in accordance with an order of a state of local disaster previously issued by the County Judge on March 14, 2020; and

WHEREAS, on March 31, 2020, the Governor of Texas Greg Abbott issued Executive Order GA-14 (the "Order"), a copy of which is attached hereto, ordering and providing guidance on essential services, remote telework from home and other issues and providing that the Order supersedes any local declaration that conflicts with the Order with regard to essential services; and

WHEREAS, the Council wishes to continue its local declaration indefinitely to abate the effects of the spread of the coronavirus and to incorporate both the Order and the County Order therein; and

WHEREAS, under Texas Local Government Code Section 552.001(b), the Council has broad authority to regulate water, sewer, gas, or electricity systems (collective, the "Utility Systems") in a manner that protects the interests of the municipality; and

WHEREAS, during this disaster, the Council wishes to delegate to the City Manager the authority to postpone Utility Systems payments and disconnections; and

WHEREAS, upon conclusion of the disaster, the Council shall rescind this Resolution.

NOW, THEREFORE, BE IT RESOLVED BY THE CITY COUNCIL OF THE CITY OF LOCKHART, TEXAS:

**SECTION 1**: <u>Findings Incorporated</u>. The findings recited above are incorporated as if fully set forth in the body of this Resolution.

**SECTION 2**: <u>Ratification, Extension, and Incorporation</u>. The City Council hereby ratifies and extends the City's Local Disaster Declaration indefinitely and incorporates into this Resolution the provisions of Governor Greg Abbott's Executive Order GA-14 and the Caldwell County Judge's Stay Home/Stay Safe Order of March 24, 2020. Any conflict that is found to exist between the City's Local Disaster Declaration and either the Order or the County Order shall be resolved in favor of the Order or County Order, as applicable.

**SECTION 3**: <u>Utility Systems Disconnections/Payments Suspended</u>. The City Council hereby delegates to the City Manager the ability to suspend disconnection and collection of payments for Utility Systems for the duration of this Resolution.

**SECTION 4**: <u>Ending Date</u>. This Resolution shall remain in effect indefinitely, until the disaster has concluded or this Resolution is terminated by the City Council.

**SECTION 5:** <u>Effective Dates</u>. This Resolution shall be in force and effect immediately upon final passage until the ending date, and it is so resolved.

PASSED AND APPROVED BY THE CITY COUNCIL OF THE CITY OF LOCKHART, TEXAS on this the 7<sup>th</sup> day of April 2020.

#### CITY OF LOCKHART

Lew White, Mayor

Attest:

Connie Constancio, TRMC, City Secretary

Approved as to form:

Monte Akers, City Attorney



#### BY THE GOVERNOR OF THE STATE OF TEXAS

Executive Department Austin, Texas March 31, 2020

#### EXECUTIVE ORDER GA 14

Relating to statewide continuity of essential services and activities during the COVID-19 disaster.

WHEREAS, I, Greg Abbott, Governor of Texas, issued a disaster proclamation on March 13, 2020, certifying under Section 418.014 of the Texas Government Code that the novel coronavirus (COVID-19) poses an imminent threat of disaster for all counties in the State of Texas; and

WHEREAS, the Commissioner of the Texas Department of State Health Services (DSHS), Dr. John Hellerstedt, has determined that COVID-19 represents a public health disaster within the meaning of Chapter 81 of the Texas Health and Safety Code; and

WHEREAS. I have issued numerous executive orders and suspensions of Texas laws in response to the COVID-19 disaster, aimed at protecting the health and safety of Texans and ensuring an effective response to this disaster; and

WHEREAS, I issued Executive Order GA-08 on March 19, 2020, mandating certain obligations for Texans in accordance with the President's Coronavirus Guidelines for America, as promulgated by President Donald J. Trump and the Centers for Disease Control and Prevention (CDC) on March 16, 2020, which called upon Americans to take actions to slow the spread of COVID-19 for 15 days; and

WHEREAS, Executive Order GA-08 is subject to expiration at 11:59 p.m. on April 3, 2020, absent further action by the governor; and

WHEREAS, on March 29, 2020, to avoid scenarios that could lead to hundreds of thousands of deaths, the President announced that, based on advice from Dr. Anthony Fauci and Dr. Deborah Birx, the restrictive social-distancing Guidelines should extend through April 30, 2020; and

WHEREAS, DSHS Commissioner Dr. Hellerstedt and White House Coronavirus Response Coordinator Dr. Birx say that the spread of COVID-19 can be reduced by minimizing social gatherings; and

WHEREAS, on March 28, 2020, the U.S. Department of Homeland Security issued its Guidance on the Essential Critical Infrastructure Workforce, Version 2.0, which provides an advisory list of critical-infrastructure sectors, workers, and functions that should continue during the COVID-19 response; and

WHEREAS, for state agencies and their employees and agents, the Office of the Attorney General of Texas has advised that local restrictions issued in response to the COVID-19 disaster do not apply to restrict the conduct of state business; and

> FILED IN THE OF THE SECRETARY OF STATE 2 PM O'CLOCK

Executive Order GA-14 Page 2

WHEREAS. all government entities and businesses should be allowed to continue providing essential services during the COVID-19 disaster, and all critical infrastructure should be allowed to remain operational; and

WHEREAS, the "governor is responsible for meeting ... the dangers to the state and people presented by disasters" under Section 418.011 of the Texas Government Code, and the legislature has given the governor broad authority to fulfill that responsibility; and

WHEREAS, under Section 418.012, the "governor may issue executive orders ... hav[ing] the force and effect of law;" and

WHEREAS, under Section 418.016(a), the "governor may suspend the provisions of any regulatory statute prescribing the procedures for conduct of state business ... if strict compliance with the provisions ... would in any way prevent, hinder, or delay necessary action in coping with a disaster;" and

WHEREAS, under Section 418.017(a), the "governor may use all available resources of state government and of political subdivisions that are reasonably necessary to cope with a disaster;" and

WHEREAS, under Section 418.018(c), the "governor may control ingress and egress to and from a disaster area and the movement of persons and the occupancy of premises in the area;" and

WHEREAS, under Section 418.173, failure to comply with any executive order issued during the COVID-19 disaster is an offense punishable by a fine not to exceed \$1,000, confinement in jail for a term not to exceed 180 days, or both fine and confinement.

NOW. THEREFORE, I, Greg Abbott, Governor of Texas, by virtue of the power and authority vested in me by the Constitution and laws of the State of Texas, do hereby order the following on a statewide basis effective 12:01 a.m. on April 2, 2020, and continuing through April 30, 2020. subject to extension based on the status of COVID-19 in Texas and the recommendations of the CDC and the White House Coronavirus Task Force:

In accordance with guidance from DSHS Commissioner Dr. Hellerstedt, and to achieve the goals established by the President to reduce the spread of COVID-19, every person in Texas shall, except where necessary to provide or obtain essential services, minimize social gatherings and minimize in-person contact with people who are not in the same household.

"Essential services" shall consist of everything listed by the U.S. Department of Homeland Security in its Guidance on the Essential Critical Infrastructure Workforce, Version 2.0, plus religious services conducted in churches, congregations, and houses of worship. Other essential services may be added to this list with the approval of the Texas Division of Emergency Management (TDEM). TDEM shall maintain an online list of essential services, as specified in this executive order and in any approved additions. Requests for additions should be directed to TDEM at <u>EssentialServices@tdem.texas.gov</u> or by visiting <u>www.tdem.texas.gov/essentialServices</u>.

In providing or obtaining essential services, people and businesses should follow the Guidelines from the President and the CDC by practicing good bygiene, environmental cleanliness, and sanitation, implementing social distancing, and working from home if possible. In particular, all services should be provided through remote telework from

FILED IN THE OFFICE OF TH

home unless they are essential services that cannot be provided through remote telework. If religious services cannot be conducted from home or through remote services, they should be conducted consistent with the Guidelines from the President and the CDC by practicing good hygiene, environmental cleanliness, and sanitation, and by implementing social distancing to prevent the spread of COVID-19.

In accordance with the Guidelines from the President and the CDC, people shall avoid eating or drinking at bars, restaurants, and food courts, or visiting gyms, massage establishments, tattoo studios, piercing studios, or cosmetology salons; provided, however, that the use of drive-thru, pickup, or delivery options for food and drinks is allowed and highly encouraged throughout the limited duration of this executive order.

This executive order does not prohibit people from accessing essential services or engaging in essential daily activities, such as going to the grocery store or gas station, providing or obtaining other essential services, visiting parks, hunting or fishing, or engaging in physical activity like jogging or bicycling, so long as the necessary precautions are maintained to reduce the transmission of COVID-19 and to minimize inperson contact with people who are not in the same household.

In accordance with the Guidelines from the President and the CDC, people shall not visit nursing homes, state supported living centers, assisted living facilities, or long-term care facilities unless to provide critical assistance as determined through guidance from the Texas Health and Human Services Commission.

In accordance with the Guidelines from the President and the CDC, schools shall remain temporarily closed to in-person classroom attendance and shall not recommence before May 4, 2020.

This executive order shall supersede any conflicting order issued by local officials in tesponse to the COVID-19 disaster, but only to the extent that such a local order restricts essential services allowed by this executive order or allows gatherings prohibited by this executive order. I hereby suspend Sections 418.1015(b) and 418.108 of the Texas Government Code, Chapter 81, Subchapter E of the Texas Health and Safety Code, and any other relevant statutes, to the extent necessary to ensure that local officials do not impose restrictions inconsistent with this executive order, provided that local officials may enforce this executive order as well as local restrictions that are consistent with this executive order.

This executive order supersedes Executive Order GA-08, but not Executive Orders GA-09, GA-10, GA-11, GA-12, or GA-13, and shall remain in effect and in full force until April 30, 2020, unless it is modified, amended, rescinded, or superseded by the governor.



Given under my hand this the 31st day of March, 2020.

of annat

GREG ABBOTT Governor

ELED IN THE OFFICE OF THE SECRETARY OF STATE 2. PM O'CLOCK

MAR 3 1 2020

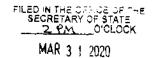
Governor Greg Abbott March 31, 2020

Executive Order GA-14 Page 4

ATTESTED BY:

10

RUTH R. HUGHS Secretary of State



#### LIST OF BOARD/COMMISSION VACANCIES

Updated: February 5, 2020

Board Name	Reappointments/Vacancies	Council member
Board of Adjustment	One Alternate position	Any Councilmember

#### APPLICATIONS RECEIVED TO BE ON A BOARD/COMMISSION

APPLICANT	BOARD REQUESTED	DATE RECEIVED	RESIDENCE DISTRICT			

NO CURRENT APPLICATIONS

128

PAGE 1

	Boards that are not listed below have a seven member board and are open to any citizen without qualifications. Sec. 4-26. Membership; appointments.
NOTES: AIRPORT ADVISORY BOARD	The Lockhart Airport Advisory Board shall be composed of seven members to be appointed in accordance with section 2-210. At least five members must currently be or have been flight rated, and two members may be appointed as at-large members. Members shall serve three-year terms, such terms coinciding with the council position making the appointment. Sec. 4-28. Eligibility for board membership. No person having a financial interest in any commercial carrier by air, or in any concession, right or privilege to conduct any business or render any service for compensation upon the premise of the Lockhart Municipal Airport shall be eligible for membership on the Lockhart Airport Advisory Board. Sec. 4-32. Limitations of authority. The Lockhart Municipal Airport Advisory Board shall not have authority to incur or create any debt in connection with airport operations; nor shall the board be empowered to enter into an contract, leases, or other legal obligations binding upon the City of Lockhart; nor shall the board have authority to hire airport personnel or direct airport personnel in the execution of the duties.
NOTES: CONSTRUCTION BOARD APPOINTMENTS	Section B101.4, Board Decision, is amended to read as follows: The construction board of adjustments and appeals shall have the power, as further defined in Appendix B, to hear appeals of decisions and interpretations of the building official and considered variances of the technical codes; and to conduct hearings on determinations of the building official regarding unsafe or dangerous buildings, structures and/or service systems, and to issue orders in accordance with the procedures beginning with section 12-442 of this Code [of Ordinances]. Section B101.2, Membership of Board, is amended to read as follows: Each District Council member and the Mayor shall appoint one member to the Construction Board of Appeals making it a five (5) member board and each Councilmember at Large shall appoint an alternate. The term of office of the board members shall be three (3) years, such terms coinciding with the council position making the appointments are required to b made. Board members shall consist of members who are qualified by experience and/or training to pass on matters pertaining to building construction and are not employees of the City or Lockhart.
NOTES: ELECTRIC BOARD APPOINTMENTS	<ul> <li>Sec. 12-132. Members.</li> <li>(a) Appointments to the examining and supervisory board of electricians and appeals shall conform to section 2-210 except that the board shall consist of five persons with one being appointer by each district council member and one by the mayor. Each member shall serve three-year terms with such terms to coincide with the council position making the appointment.</li> <li>(b) Each board member shall reside within the county and such board shall include one member who shall be a building contractor; one layman; two members shall be master electrician who are currently licensed by the city; and one member shall be either a building contractor or master electrician licensed by the city. There shall be two ex-officio members, one who shall b the city electrical inspector, and one shall be the fire marshal.</li> <li>Sec. 12-133. Officers and quorum.</li> <li>The members of the examining and supervising board of electricians and appeals shall select a chairman and secretary. A quorum shall consist of three members.</li> </ul>
NOTES: HISTORIC PRESERVATION COMMISSION	<ul> <li>Sec. 28-3. Historical preservation commission.</li> <li>(b) The commission shall consist of seven members, appointed by the city council in accordance with section 2-210, who shall whenever possible meet one or more of the following qualities:</li> <li>(1) A registered architect, planner or representative of a design profession,</li> <li>(2) A registered professional engineer in the State of Texas,</li> <li>(3) A member of a nonprofit historical organization of Caldwell County,</li> <li>(4) A local licensed real estate broker or member of the financial community,</li> <li>(5) An owner of an historic landmark residential building,</li> <li>(6) An owner or tenant of a business property that is an historic landmark or in an historic district,</li> <li>(7) A member of the Caldwell County Historical Commission.</li> </ul>
NOTES: PARKS ADVISORY BOARD	Sec. 40-133. Members. (a) The board shall consist of seven members appointed in accordance with section 2-210 to serve three years terms, such terms to coincide with the council position making the appointmen and two alternates shall also be appointed by the mayor and mayor pro-tem, one each. The two alternates shall also serve the term coinciding with the council position making the appointments. Vacancies shall be filed for an unexpired term in the manner in which the original appointments are required to be made. (Ordinance 06-08, adopted February 7, 2006)

PAGE 2

NOTES: Lockhart Economic Dev Corp	<ul> <li>LEDC Bylaws – Article II. Board of Directors</li> <li>Section 1. Powers, Number and Term of Office <ul> <li>a. The property and affairs of the Corporation shall be managed and controlled by a Board of Directors (The "Board") under the guidance and direction of the Lockhart City Council and, subject to the restrictions imposed by law, by the Articles of Incorporation, and by these Bylaws the Board shall exercise all of the powers of the Corporation.</li> <li>b. The Board shall consist of seven directors, each of whom shall be appointed by the City Council of the City. Each director shall occupy a place (individually the "Place" and collectively, the "Places") as designated herein. Places 1-4 are designated for Councilmember Directors from Councilmember Districts 1 through 4 respectively. In the event that a particular Councilmember from said District is unable or unwilling to serve in the capacity as a Director, that Councilmember shall have the right to nominate a non-councilmember for approval and appointment. Places 5-7 are designated for Citizen Member Directors.</li> <li>c. The directors constituting the first Board shall be those directors named in the Articles of Incorporation. Successor directors shall have the qualifications, shall be of the classes of directors, and shall be appointed to the terms set forth in the Articles of Incorporation.</li> <li>d. Any director may be removed from office by the City Council at will.</li> </ul> </li> </ul>
NOTES: ORDINANCE RE:	<ul> <li>Sec. 2-209 Rules for appointment. The city council hereby sets the following rules:</li> <li>Except as may be established by existing city ordinances/resolutions the process for selecting members shall be open to all Lockhart citizens, who must apply for appointment, to include those applying for reappointment. Reappointment shall not be deemed automatic.</li> <li>Council shall seek to appoint the most qualified or best persons available, while also respecting the need for diverse community opinions.</li> <li>No member of any appointed body shall serve on more than one quasi-judicial or advisory board or commission.</li> <li>No appointed body shall deviate from its charge, deliberate items not on its agendas, or speak for the council or City of Lockhart without council authorization.</li> <li>Subject to other qualifications as specifically required for membership on the below boards and commissions, the city council shall have the right (but not the duty) to appoint up to two members who are not Lockhart citizens but who are residents of Caldwell County to the Lockhart Airport Advisory Board, the Eugene Clark Library Board, and the construction board of appeals.</li> <li>Section 2-210. Method of selection; number of members; terms.</li> <li>(a) The mayor and city councilmembers shall nominate individuals to serve on boards and commission corresponding with the seven members or places of the city council. Each city council.</li> <li>(b) Except as provided herein, there shall be seven members appointed to each board or commission corresponding with the seven members or places of the city council. Each city councilmember shall nominate a qualified person to serve in a place on an appointed body corresponding to their place on the council. At-large councilmember, except at provided herein, such as a resignation or an election. Should any city councilmember fail to name an appointed to fill vacant positions and/or positions whose terms have expired within 90 days of the evert, such as a resignation or an</li></ul>
ALL BOARD, COMMISSION APPOINTMENTS	<ul> <li>described in subsection (a). However, once that position becomes vacant again for any reason, the appointment shall revert to the place corresponding with the original city council seat/place number for nominations.</li> <li>(c) Beginning with the election in May, 1998, the council shall nominate and confirm four members to serve in places 1, 2, 5, 6 on each board and commission in accordance with subsections (a) and (b) above, and with the standards set in Ordinance Number 97-09, Governance Policies. With the election of May, 1999, the remaining three places shall be filled following the same procedure as above.</li> <li>(d)Terms of service on appointed bodies shall be the same three-year terms as the councilmember who nominates a person to serve. However, a person may be appointed to complete the</li> </ul>
	<ul> <li>(e) When a person has completed a term, or terms, of service and will be vacating a place, that person may continue to serve until a replacement is nominated and confirmed by the city council.</li> <li>(f) At the discretion of the majority of the city council, one Caldwell County resident who is also an owner of real property within any local historic district may be appointed as a full member to the historical preservation commission.</li> </ul>
	<ul> <li>(g) Exceptions to the above regulations shall be all volunteer/special purpose/ad hoc committees appointed from time to time by the city council and the zoning board of adjustments, whose members shall serve two-year terms in accordance with V.T.C.A., Local Government Code § 211.008. All other provisions of this section, and ordinance number 97-09 which do not conflict with the chapters establishing these bodies shall be applicable.</li> </ul>
	Sec. 2-212. Removal and resignation of members. <ul> <li>(a) All board, commission and committee members serve at the pleasure of the city council and may be removed from office with or without cause at the discretion of the city council.</li> <li>(b) Board, commission and committee members may resign from office at any time by filing a written resignation, dated and signed by the member, with the City Secretary. Such resignation shall take effect upon receipt by the City Secretary without further action by the city council. If the city council appoints a new member to replace the resigned member, the new</li> </ul>

PAGE 3

NOTES: PARKS MASTER PLAN STEERING COMMITTEE (Est. 09/05/2017)	Committee to have 8-10 members as follows: <ul> <li>Councilmembers</li> <li>City staff</li> <li>Two Parks Advisory Board members</li> <li>Business owners</li> <li>Civic Organization members</li> </ul> <li>Committee will assist Burditt Consultants to perform tasks outlined in the Parks Master Plan.</li>	
NOTES: AD-HOC COMMITTEE – ST, PAUL UNITED CHURCH OF CHRIST PROPERTY (Est. 09/05/2017)	Committee will consist of at least one appointment from Mayor and each Councilmember. The Committee will make recommendations to the Council about the use of the property at 728 S. Main.	
NOTES: WAYFINDING SIGNAGE AND COMMUNITY BRANDING AD-HOC (Est. 01/02/2018)	Committee will assist City Planner/Development Services with wayfinding signage and community branding tasks. Committee will consist of up to five members appointed by the Council. NOTE: First Branding and Wayfinding Committee disbanded/dissolved on December 18, 2018. UPDATE: Second Branding and Wayfinding Committee appointed on March 5, 2019.	

061

161

PAGE 4 Updated 02/19/2020

20

PAGE 5

Councilmember	Board/Commission	Appointee	Date Appointed		
Mayor - Lew White	Airport Board	John Hinnekamp	12/19/17		
	Board of Adjustment	Mike Annas	12/19/17		
	Construction Board	Raymond DeLeon	06/04/19		
	Ec Dev. Revolving Loan	Barbara Gilmer	12/19/17		
	Ec Dev. Corp. 1/2 Cent Sales Tax	Alan Fielder, Vice-Chair	12/19/17		
	Electric Board	Joe Colley, Chair	12/19/17		
	Historical Preservation	John Lairsen	12/19/17		
	Library Board	Stephanie Riggins	12/19/17		
	Parks and Recreation	Albert Villalpando, Chair	12/19/17		
	Planning & Zoning	Paul Rodriguez	12/19/17		
	ETJ Rep-Impact Fee Adv Comm	Larry Metzler	12/19/17		
District 1 – Juan Mendoza	Airport Board	Larry Burrier	03/07/17		
	Board of Adjustment	Lori Rangel	03/07/17		
	Construction Board	Mike Votee	12/17/19		
	Eco Dev. Revolving Loan	Ryan Lozano	03/07/17		
	Eco Dev. Corp, 1/2 Cent Sales Tax	Dyral Thomas	12/17/19		
	Electric Board	Frank Gomillion	12/17/19		
	Historical Preservation	Victor Corpus	03/07/17		
	Library Board	Shirley Williams	12/17/19		
	Parks and Recreation	Linda Thompson-Bennett	03/07/17		
	Planning & Zoning	Chris St. Leger	12/17/19 CM McGregor on behalf of Councilman Mendoza		
District 2- David Bryant	Airport Board	VACANT- Coats moved outside County			
	Board of Adjustment	Juan Juarez	03/07/17		
(Members appointed prior to	Construction Board	Oscar Torres	05/15/18		
Nov 14, 2019 were made by	EcoDev. Revolving Loan	Rudy Ruiz	03/07/17		
John Castillo)	Eco Dev. Corp. 1/2 Cent Sales Tax	Umesh Patel	08/09/18		
	Electric Board	James Briceno	03/07/17		
	Historical Preservation	Ron Faulstich	03/07/17		
	Library Board	Quartermetra Hughes	06/04/19		
	Parks and Recreation	James Torres	03/07/17		
		Rob Ortiz, Alternate	03/07/17		
	Planning & Zoning	Manuel Oliva	03/07/17		

661

PAGE 6

District 3 – Kara McGregor	Airport Board	Ray Chandler	02/06/18
	Board of Adjustment	Anne Clark, Vice-Chair	12/19/17
		Kirk Smith (Alternate)	12/05/17
	Construction Board	Jerry West, Vice-Chair	01/02/18
	Eco Dev. Revolving Loan	Lew White, Chair	12/19/17
	Eco Dev. Corp. 1/2 Cent Sales Tax	Sally Daniel	06/18/19
	Electric Board	John Voigt	09/03/19
	Historical Preservation	Ronda Reagan	12/19/17
	Library Board	Jean Clark Fox, Chair	12/19/17
	Parks and Recreation	Warren Burnett	12/05/17
	Planning & Zoning	Philip McBride, Chair	12/19/17
District 4 - Jeffry Michelson	Airport Board	Mark Brown, Vice-Chair	03/07/17
	Board of Adjustment	Wayne Reeder	12/05/17
	Construction Board	Rick Winnett	12/05/17
	Eco Dev. Revolving Loan	Frank Coggins	12/05/17
	Eco Dev. Corp. 1/2 Cent Sales Tax	Morris Alexander	12/05/17
	Electric Board	lan Stowe	03/06/18
	Historical Preservation	Kathy McCormick	12/05/17
	Library Board	Donaly Brice	12/05/17
	Parks and Recreation	Russell Wheeler	12/05/17
	Planning & Zoning	Rick Arnic	01/15/19
Mayor Pro-Tem (At-Large) -	Airport Board	Andrew Reyes	01/07/20
Angie Gonzales-Sanchez	Board of Adjustment	Laura Cline, Chair	01/07/20
	Construction Board	Paul Martinez	01/07/20
	Eco Dev. Revolving Loan	Irene Yanez	01/07/20
	Eco Dev. Corp. 1/2 Cent Sales Tax	Alfredo Munoz	01/07/20
	Historical Preservation	Juan Alvarez, Jr.	03/07/17
	Library Board	Jodi King	01/07/20
	Parks and Recreation	Chris Schexnayder	03/07/17
	Planning & Zoning	Philip Ruiz, Vice-Chair	01/07/20

PAGE 7

At-Large - Brad Westmoreland	Airport Board Board of Adjustment Construction Board (Alternate) Eco Dev. Revolving Loan Eco Dev. Corp. ½ Cent Sales Tax Historical Preservation Library Board Parks and Recreation Planning & Zoning	Jayson "Tex" Cordova Severo Castillo Gary Shafer Edward Strayer Frank Estrada Richard Thomson Rebecca Lockhart Dennis Placke Brad Lingvai	02/04/20 02/04/20 02/04/20 02/04/20 02/04/20 02/04/20 02/04/20 02/04/20 02/04/20 02/04/20	
	Charter Review Commission (Five member commission) Term – 24 months after appointment	Ray Sanders Bill Hernandez Roland Velvin Elizabeth Raxter Alan Fielder	03/01/16 – Michelson 03/01/16 – Michelson 03/01/16 – Michelson 03/01/16 – Hilburn 03/15/16 – Hilburn	
	Sign Review Committee (no longer meeting)	Gabe Medina Neto Madrigal Terry Black Kenneth Sneed Johnny Barron, Jr. Tim Clark	03/17/15 - Mayor Pro-Tem Sanchez 04/21/15 - Councilmember Mendoza 12/19/17- Councilmember McGregor 03/17/15 - Mayor White 03/17/15 - Councilmember Castillo 03/17/15 - Councilmember Michelsor	
	Parks Master Plan Steering Committee (8-10 members)	Albert Villalapando Dennis Placke Nita McBride Rebecca Pulliam Bernie Rangel Derrick David Bryant Beverly Anderson Carl Ohlendorf Beverly Hill	09/05/17 – Parks Bd appointee 09/05/17 – Parks Bd appointee 12/05/17 – McGregor 09/19/17 – Michelson 09/19/17 – Castillo 09/19/17 - Sanchez 09/19/17 - Mendoza 09/19/17 – Westmoreland 09/19/17 – Mayor White	

40

561

PAGE 8

Chureb Propert Committee (7 mem	• ·	09/05/17 – Westmoreland 09/05/17 – Westmoreland 09/05/17 – Mestmoreland 09/05/17 – Mayor White 09/1917 – Sanchez 12/19/17 – McGregor 09/19/17 – Michelson 09/20/17 – Castillo 09/22/17 – Mendoza
Wayfinding Sig Community Brand Committee (5 mem THIS COMMIT RE-ESTABLIS MARCH 5	bers) Sally Daniel Rob Ortiz TEE WAS - Bobby Herzog SHED ON	03/05/19 03/05/19 03/05/19 03/05/19 03/05/19 Appointed by Mayor with consensus of Council
HOT Advisory Bd	Ray Sanders Alfredo Munoz Archana "Archie" Gandhi Roxanne Rix Steve Lewis and Pam Lariso Sally Daniel (Alternate) Janet Grigar (Alternate)	All members appointed by consensus of the Council on 12/03/2019 n

# TEXAS

# Lockhart <sup>0</sup> City of Lockhart 2020 Board of Adjustment Attendance for a 12-Month Period

	Chair Cline	Vice-Chair Clark	Annas	Castillo	Reeder	Rangel	Juarez	Smith Alternat
Meeting Date:								
January 6, 2020 - No Meeting		1						the second state
February 3, 2020	Present	Present	Present	Present	Present	Absent	Absent	Present
March 2, 2020 - No Meeting								1
April 6, 2020					· · · · · · · · · · · · · · · · · · ·	G		
						(F		1
		1						
		-						-
6. m								
			1			1		

% Absent:	100%	100%	100%	100%	100%	0%	0%	100%
Present:	1	1	1	1	1	0	0	1
Number of meetings:	1	1	1	1	1	1	1	1

36

			CI	TY OF LC	OCKHART						
	CONSTRUCTION BOARD OF APPEALS										
	BOARD ATTENDANCE REPORT - 2020										
CITY OF											
Ladraget											
Lockhart	JERRY WEST (12/03/2013) (11 VIR (01/05/2017)	RAYMOND DELEON (6/4/2019)	RICK WINNETT, JR, (04/19/2016) VICE CHAIR (01/05/2017)	GARY SHAFER (08/18/2015)	MICHAEL Voetee (10/4/2016)	PAUL MARTINEZ (03/07/2017)	OSCAR TORRE. (05/15/2017)				
Member Title	County			Alternate							
Meeting Date:	Resident					11	1				
January 2, 2016 January 16, 2020 February 6, 2020 February 20, 2020 March 5, 2020 March 5, 2020 April 2, 2020 April 16, 2020 May 7, 2020 May 21, 2020 June 4, 2020 June 18, 2020 July 2, 2020 July 16, 2020 August 6, 2020 August 6, 2020 August 20, 2020 September 3, 2020 September 17, 2020 October 1, 2020 November 5, 2020 November 19, 2020	NO MTG P NO MTG NO MTG NO MTG	NO MTG P NO MTG NO MTG NO MTG	NO MTG P NO MTG NO MTG NO MTG	NO MTG A NO MTG NO MTG NO MTG	NO MTG P NO MTG NO MTG NO MTG NO MTG	NO MTG A NO MTG NO MTG NO MTG NO MTG	NO MTG A NO MTG NO MTG NO MTG NO MTG				
December 3, 2020 December 17, 2020							<u>}</u>				
otal # Meetings: Present: Absent: Absenteeism %:	1 1 0 0%	1 1 0 0%	1 1 0 0%	1 0 1 100%	1 1 0 0%	1 0 1 100%	1 0 1 100%				

y

				CITY OF LOCKHART								
	LOCKHART ECONOMIC DEVELOPMENT CORPORATION ATTENDANCE REPORT - 2020 APPOINTING COUNCIL MEMBER											
CITY OF												
lockhart												
Lockhart	ANGIE CONZALES- SANCHEZ	BRAD WESTMORELAND	KARA MCGREGOR	JUAN MENDOZA	DAVID BRYANT	MAYOR WHITE	JEFFRY MICHELSON					
	Alfredo Munoz	Frank Estrada	Sally Daniel	Dyral Thomas	Umesh Patei	Alan Fielder	Morris Alexander					
Meeting Date:	Appt July 2019	Appt July 2019	Appt - June 2019	Appt July 2019	ApptAugust 2018	Appt July 2019	Appt July 2019					
January 13, 2020	Р	[ <sup>1</sup>	Р	Р	Р	Р	A					
February - No Meeting												
March 9, 2020	A	А	Р	P	P	Р	h					
April 13, 2020												
						_						
			u									
	PRESENT:		Р	UNEXCUSED ABSENCE:			U					
LEGEND:	EXCUSED ABSENCE:		Α	A NO MEETING HELD:			Meeting					
		· · · · · · · · · · · · ·	·	APPOINTMENT MODIFIC	ATION:							
COMMENTS:												

		CIT	<b>TY OF LOCKE</b>	IART						
	ELECTRIC BOARD OF APPEALS									
		BOARD AT	<b>FENDANCE</b> R	EPORT - 2020						
	APPOINTING COUNCIL MEMBER									
CITY OF										
Lockhart	Joe Colley (06/17/2008)	lan Stowe (03/06/2018)	Frank Gomillion (07/02/2019)	John Voigt (09/03/19)	James Bricen (05/03/2011)					
	CHAIR			1						
Meeting Date:										
January 2, 2020 January 16, 2020 February 6, 2020 February 20, 2020 March 5, 2020 March 19, 2020 April 2, 2020 April 16, 2020 May 7, 2020 May 21, 2020 June 4, 2020 June 4, 2020 July 2, 2020 July 2, 2020 July 16, 2020 August 6, 2020 August 6, 2020 September 3, 2020 September 17, 2020 October 15, 2020 November 5, 2020 November 5, 2020 December 3, 2020	NO MTG NO MTG NO MTG NO MTG NO MTG									



### City of Lockhart 2020 -LHPC Attendance for a 12-Month Period

CORPUS LAIRSEN ALVAREZ FAULSTICH REAGAN THOMSON McCORMICK Meeting Date: VICE-CHAIR CHAIR NO MTG NO MTG NO MTG NO MTG January 1, 2020 NO MTG NO MTG NO MTG January 15, 2020 NO MTG February 5, 2020 NO MTG February 19, 2020 NO MTG NO MTG NO MTG A P P Ρ P March 4, 2020 A A March 18, 2020 April 1, 2020 April 15, 2020 May 6, 2020 May 20, 2020 June 3, 2020 June 17, 2020 July 1, 2020 July 15, 2020 August 5, 2020 August 19, 2020 September 2, 2020 September 16, 2020 October 7, 2020 October 21, 2020 November 4, 2020 November 18, 2020 December 2, 2020 December 16, 2020 Number of meetings: 1 1 1 1 1 1 1 Present: 0 1 0 1 1 0 1 1 0 Absent: 1 0 0 0 1 % Absent: 100% 0% 100% 0% 0% 0% 100%

MEETINGS HELD THE 1ST & 3RD WEDNESDAY OF THE MONTH @ 5:30PM

	<u></u>			OF LOCKHAI							
				Advisory Bo							
				NCE REPORT							
CITY OF	APPOINTING COUNCIL MEMBER										
Lockhart	Sanchez	Westmoreland	Mayor White	Juan Mendoza	John Castillo	Kara McGregor	Jeffry Michelson				
	Jody King (01/04/13)	Rebecca Lockhart (11/19/13)	Stephanie Wilson Riggin (06-17-2011)	Shirley Williams (06-15-2007)	Quartermetra Hughes (06/04/2019)	Jeannie Fox (12-03-2013)	Donaly Brice (7-05-2008)				
January				NO MEETING		· · · · · · · · · · · · · · · · · · ·	<u> </u>				
February				NO MEETING							
March				NO MEETING							
April											
Мау											
June											
July											
August											
September											
October											
November											
December											
LEGEND:	- PRESENT:	•									
	PRESENT:	·	Р	UNEXCUSED ABS	ENCE:	i I	U				
COMMENTS:	EXCUSED ABSEN	ICE:	Ε	NO MEETING HEL	D:	• •					
-	-										
				,		,	·				
	-			:							
1				1							
					:						

	CITY OF LOCKHART PARKS & RECREATION ADVISORY BOARD											
		APPOINTING COUNCIL MEMBER										
Lockhart	ANGIE SANCHEZ	BRAD WESTMORELA ND	KARA MCGREGOR	JUAN MENDOZA	DISTRICT 2	LEW WHITE	JEFFRY MICHELSON	ALTERNATE (Mayor Pro-Tem)				
	Chris Schexnayder (06/07/16) Dennis Placke (11/03/15)	Warren Burnett (12/04/12)	Linda Thompson- Bennett (12/07/04)	James Torres (12/18/07)	Albert Villalpando (09/05/06)	Russell Wheeler (01/20/15)	Rob Ortiz (05/06/08					
Meeting Date:				1		L	-					
January 23 2020	E	Р	Р	Р	U	Р	р	E				
February 27 2020		Me	eting cancelled-Ll	LL Bd Members u	nable to attend	due to scheduled so	chool event					
		12.772										
	10-00-00											
						1						
						1		10				
				1		1	1					
		1				5	1.					
		1										
						2.1.1.1.1.1.1	1					
			1.1	1			1					
				1.				1				
LEGEND:	PRESENT: EXCUSED AI	BSENCE:	P E	UNEXCUSED A			U					
			and the second se			by Mayor and May	or Pro-Tem					
COMMENTS:		on the 4th Thursday		. Internate position	r to be appointed	oj major and may	or ron					



City of Lockhart 2020 Planning and Zoning Commission Attendance for a 12-Month Period

	Ruiz	McBride	Oliva	Rodriguez	Arnic	St. Leger	Lingvai	Black
Meeting Date:			la Serie		12			1
January 8, 2020	Present	Present	Present	Present	Present	Present		Absent
January 22, 2019	Present	Present	Present	Present	Present	Present		Absent
February 12, 2020	Present	Present	Present	Present	Present	Present	Present	Resigned
February 26, 2020 - No Meeting		1						1
March 11, 2020	Present	Present	Present	Absent	Present	Absent	Present	1
March 25, 2020		2						1
				-				
			6					
		1		· · · · · · ·				
			<u></u>					-
		1						
			1					
		1						
		1						
	1			11		I		
lumber of meetings:	4	4	4	4	4	4	2	2
Present:	4	4	4	3	4	3	2	0
6 Absent:	100%	100%	100%	75%	100%	75%	100%	0%

	CITY OF LOCKHART REVOLVING LOAN FUND COMMITTEE ATTENDANCE REPORT - 2020												
Lockhart	APPOINTING COUNCIL MEMBER ANGIE GONZALES-												
	SANCHEZ	BRAD WESTMORELAND	KARA MCGREGOR	JUAN MENDOZA, JR.	DAVID BRYANT	MAYOR WHITE	JEFFRY MICHELSON						
TEXAS	areae Yanez	Ed Strayer	Mayor Lew White - Chairperson	Ryan Lozano	Kudy Kuiz	Barbara Gilmer	Frank Coggins						
Meeting Date;	Appt March 2017	Appt - March 2017	Appt - December 2017	Appt - March 2017	Appt - March 2017	Appt - December 2017	Appt - December 2017						
January - No Meeting													
February - No Meeting													
			·										
						·							
	· · · · · · · · · · · · · · · · · · ·	<u></u>											
			· · · · · · · · · · · · · · · · · · ·										
· · · · · · · · · · · · · · · · · · ·													
LEGEND:	PRESENT: EXCUSED ABSENCE;			UNEXCUSED ABSENCE: NO MEETING HELD;			U						
COMMENTS:						I							
				:									
Total Meetings:	-	:		· ;									
% Present:						· · · · · · · · · · · · · · · · · · ·							
% Excused:		1											
% Unexcused:		:											
Absenteeism %:	_		:			i !							
						·							

ЧЧ



# City of Lockhart

2020-2021 Strategic Priorities

Prepared by:



#### **City of Lockhart**

#### **Summary**

On January 17 & 18, 2020 the City of Lockhart hosted two half-day planning sessions to develop goals and strategies for the next 2 years. Some of these goal areas were internal, whereas others were external. The following is the process used to reach the conclusions for the plan.

The process began with a preliminary phone meeting between the facilitator and Steve Lewis, City Manager, to go over key issues facing the City, understand the programs and projects underway through the community, and to prepare the agenda and format for the planning retreat.

The first portion of the strategic planning process began on Friday, January 17, 2020 with the City Manager and the City of Lockhart Management Team. The facilitator began by asking the Management Team participants what their expectations for discussion for the day were. She then conducted a group brainstorm exercise called Start/Stop/Continue that lists the things that need to begin happening, stop happening, and are mission-critical and must continue regardless of circumstances.

The facilitator then guided the Management Team through 2020-2021 goal and strategy development to recommend to the City Council the following day.

On Saturday, January 18, 2020, the City Council and City Manager convened to review, revise, and establish priorities related to the recommendations generated the day before by the Management Team. Prior to the review, the facilitator asked the City Council to list their expectations for discussion for the day.

The following are the results.

#### **Management Team Expectations for the Day's Discussion Topics**

- Holistic view of the City
- Understanding other departments better
- Council to continue to be open to new ideas
- As the city grows, facilities and staff must keep up
- Next comprehensive master plan
- Establish an IT 3-5-year plan to keep current
- Replace phone systems and phone equipment
- Discuss records storage
- What is there for teens and tweens to do?
- Need administrative assistance
- Public Information Officer keep information on point, factual, and streamlining voice: sharing voice vs. many voices

- Law enforcement: recruitment and administrative assistance
- Stick to implementing plan
- Fire equipment replacement plan and funding
- Achieve "needs" so we can work on "wants" for the future
- Customer service needs additional staff same staffing level as 1000 accounts ago
- Technology training needed in Library (provide for public)
- Additional Library storage needed
- Electric services study needed and replace needed items
- Salary and compensation study to begin soon want council to support and fund the results of the study

#### **City Council Expectations for the Day's Discussion Topics**

- Improve work environment for staff
- Accomplish unfinished business from last strategic plan
- 142 & I-130 development
- Low-hanging fruit and larger longer-term goals
- Eliminate the red tape
- Look ahead to see what's next
- Balance citizen needs and staff needs

- Keep on track
- Prepare for quality growth
- Neighborhood beautification
- City Hall facilities
- Discuss hospital/after-hours clinic
- Hear staff recommendations

## Start/Stop/Continue

The facilitator guided the Management Team through an exercise that challenged them to brainstorm things that the City really needed to begin doing, what they should stop doing that could be a waste of resources, and what must they continue doing, regardless of circumstances. Below are their responses. Note that there are no right or wrong items; these are merely individuals' opinions about the things that should and shouldn't change in Lockhart. Just because one person has a certain opinion on a topic, that does not imply anyone else shared that opinion.

## Start

- Long-term street paving plan (paving/resurfacing)
- Electrical system study
- Formal grantsmanship program
- Records storage facility
- Digitize public works and utility records/maps
- Establish fee schedule for fire plan reviews and inspections
- Review development related fees
- Improve customer service at Police Department and Utilities Department by increasing administrative staff
- Start a Main Street Program
- New City facilities (abolish sewer smell)
- Consider a 4-day/10-hour work week option
- Annual review of facility maintenance, i.e. HVAC systems, etc.
- Make Parks Department into Parks and Recreation Department (start recreation program)
- Review and fund vehicle replacement fund
- Expand/improve airport facilities
- Figuring out how to generate more general fund revenues to pay for items on this "start" list

## Stop

- Printing reports use digital reports when we can
- The waste in Archives
- Excessive paperwork related to personnel (consider paper reduction techniques instead)
- Making new employees wait 6 months to take time off/sick days/etc (other cities do 3 months)
- Excessive engine idling of city vehicles
- Worrying about other departments and focus on making your own team better
- Picking up commercial recycling for free
- Hanging highway banners for free
- Circulating city council department head reports monthly (do quarterly instead)
- Workshop portion of council meetings unless needed (they run too long)
- Referencing the past as "we have always done it that way" (we can be more innovative)

#### Continue

- Effective communication with customers/website
- Planning for the future
- Maintaining hiring standards
- Improving community amenities finding external funding sources
- Succession planning and cross-training
- Staff meetings
- Learning new ways of doing things
- Employee longevity and retention efforts
- Good customer service
- Acknowledging staff accomplishments
- Great teamwork
- Parks improvements/parks master plan
- Efforts on wayfinding program
- Replacing aged power lines
- Planning and engineering for downtown paving and drainage improvements
- Providing utilities to areas of anticipated future growth and development
- Planning for future industrial parks
- Accreditation for Police and Fire Departments

#### **Recommendations from Staff:**

The following items were recommendations from staff to city council. Items that have a checkbox (R) had agreement of city council the following day. The one item with no checkbox was rolled to consideration for 2022.

- ☑ Create and adopt 5-7-year paving/resurfacing plan (roads and sidewalks)
- Lockhart Police Department to conduct Active Shooter training for all City staff and elected officials and review official safety procedures for council meetings
- $\blacksquare$  Explore asking the county for grant writer assistance
- ☑ Establish fee schedule for fire plan reviews and inspections
- ☑ Considering increasing existing fees for applications and development fees
- Develop an Airport Business Plan
- $\blacksquare$  Research options for additional records storage
- ☑ Transition staff department reports from monthly to quarterly
- $\square$  Pursue agenda management process and software
- □ Streamline paper processes where possible/evaluate software options
  - o Utility billing
  - o Applications
  - o Council, boards, commissions:
    - Packets
    - Minutes

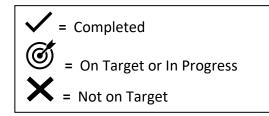
#### **Goal Development from City Council:**

The following items were items identified by council to move forward on for 2020-2021:

- Establish a Hospital with an Emergency Room in town
- Sell church property
- Create resources via Lockhart EDC for proactive outreach to quality builders for additional housing
- Create a Youth Advisory Board to explore options around youth programs/activities
- Adopt a TIF (tax increment financing) policy prior to project being submitted
- Implement downtown drainage improvements
- Develop fiber down 142, 183, and the Central Business District
- Traffic safety improvements: turn lanes and traffic lights
- Consider submitting a multi-year street bond program to voters
- Begin TXDOT safety projects
- Promote a Neighborhood Watch Program
- Promote beautification projects through teamwork
- Clean up trash/enforcement
- Enhance lower income districts/beautification efforts

## **Progress Reporting**

The following icons are used to document progress of the following goals and strategies:



#### **Goal 1: Economic Development / Planning**

Strategies	2019-2020 Progress	2020-2021 Progress
<ol> <li>Continue to partner with LISD and local youth organizations to encourage careers in local emergency services (Fire and Police)</li> </ol>	Partner with Boy Scouts to develop Police Explorer Program. Fire personnel attend and participate in LISD career days.	
2. Better collaborate with downtown stakeholders and both Chambers of Commerce	×	
3. Complete updating our development ordinances	Revised Engineering Standards – presented to Council January 2020. Subdivision Regulations to follow.	

<ol> <li>Consider development tools to facilitate attraction / recruitment to SH 130 corridor</li> </ol>	IEDC business park development study completed. Future consideration by LEDC.
<ol> <li>Bring utilities, assist assembling parcels, rezoning tracts along SH 130/142 and become shovel-ready</li> </ol>	Mostly done. Site development will facilitate the remainder.
6. Pursue prospects and developers and create a BRE (business retention and expansion) program	Hiring a second Economic Development practitioner.
7. Start investing in more property for growth	EDC study.
8. Explore next industrial park	<b>E</b> IEDC study.
9. HOT (Hotel Occupancy Tax) Funds – board to develop and adopt new process to collect payments from B&Bs	HOT Advisory Board created. Board training and funding processes under review.
10. Adopt and implement the Economic Development Strategic Plan (currently underway by Garner Economics) by Q4 2020	ELEDC Board hired Garner Economics January 2020
11. Robust LEDC website	Underway with EDsuite contract.
12. Create resources via Lockhart EDC for proactive outreach to quality builders for additional housing	N/A Brand new/created in 2020

Strategies	2019-2020 Progress	2020-2021 Progress
13. Adopt a TIF (tax increment financing) policy prior to project being	N/A Brand new/created in 2020	
submitted		
14. Develop fiber down 142, 183, and the Central Business District	N/A Brand new/created in 2020	

#### Goal #1 KPIs / Metrics:

- ☑ Did we partner with LISD & other youth organizations to encourage emergency services careers?
- □ Did we collaborate with downtown stakeholders and both Chambers of Commerce?
- Did we completely update our development ordinances?
- Did we brainstorm development tools for SH-130 development?
- Did we bring utilities and assemble parcels along SH-130?
- Did we develop shovel-ready development sites?
- Did we market those sites to prospective investors?
- Did we develop plans for our next industrial park?
- □ Did we revamp the way HOT funds are structured?
- **D** Did we develop and implement an Economic Development Strategic Plan?
- □ Did the Lockhart EDC revamp their website to better attract investment?
- # of quality home builders the Lockhart EDC proactively reached out to in 2020-2021?
- Did we adopt a new TIF policy?
- # of miles of new fiber optics laid in Lockhart in 2020-2021?

## Goal 2: Quality of Life / Quality of Facilities

Strategies	2019-2020 Progress	2020-2021 Progress
1. Invest money to improve the appearance of our town (streets, parks, entry signs)	Doubled street resurfacing funds in FY 20; Parks Master Plan projects.	
2. Conduct and implement a Space Study of City Buildings and facilities including City Hall	Budget established for FY 20 Space Study. RFP under development.	
3. Improve the image of City facilities as needed and conduct cosmetic improvements in the meantime	See No. 2 above.	
<ol> <li>Update, renovate, and construct City facilities as needed, based on the space study. Realize that remodel of Central Fire Station is likely next.</li> </ol>	Electrical panel upgrade at the Water Treatment Plant; Budget established for FY 20 Space Study; Fire Station No. 2 completed.	
5. Implement the Parks Master Plan, improving the quality of life for the community. What is in Phase 2: splash pad, restroom renovations dog park, picnic shelter upgrades, and tree planting initiatives	Multiple Phase I projects underway.	
6. Conduct a citywide quality of life citizen survey and ask council to fund.	Allocate funds in FY 20- 21; assign project to PIO.	
7. Establish a Hospital with an Emergency Room in town	N/A Brand new/created in 2020	
8. Sell church property	N/A Brand new/created in 2020	
9. Create a Youth Advisory Board to explore options around youth programs/activities	N/A Brand new/created in 2020	
10. Implement downtown drainage improvements	N/A Brand new/created in 2020	

Strategies	2019-2020 Progress	2020-2021 Progress
11. Consider submitting a multi-year street bond program to voters	N/A Brand new/created in 2020	
12. Promote beautification projects through teamwork	N/A Brand new/created in 2020	
13. Clean up trash/enforcement citywide	N/A Brand new/created in 2020	
14. Enhance lower income districts with beautification efforts	N/A Brand new/created in 2020	

#### Goal #2 KPIs / Metrics:

- \$ amount invested in streets in 2019? \$\_\_\_\_\_
- \$ amount invested in parks in 2019? \$\_\_\_\_
- \$ amount invested in gateway entry signs in 2019? \$\_\_\_\_\_
- \$ amount invested in streets in 2020? \$
- \$ amount invested in parks in 2020? \$
- \$ amount invested in gateway entry signs in 2020? \$
- Which facilities did we improve the image of?
- Did we implement elements of the Parks Master Plan?
- Did we secure quotes on a Space Study of City buildings including City Hall?
- # of City-owned buildings we renovated or retrofitted?
- Did we conduct a citywide quality of life citizen survey?
- □ Did we address levels of service based on the citizen responses we received?
- Did we address levels of satisfaction based on the citizen responses we received?
- □ Did we address areas for improvement based on the citizen responses we received?
- Did we court hospital providers?
- Did we sell the church property?
- Did we create a Youth Advisory Board?
- Did we implement downtown drainage improvements?
- Did we fully investigate issuing a street bond?
- □ Did we fully enforce trash clean up around town?
- □ Did we specifically target lower income neighborhoods for new beautification projects?

#### **Goal 3: Staffing / Personnel**

Strategies	2019-2020 Progress	2020-2021 Progress
1. Consider hiring additional personnel (engineer, IT, etc.)	In FY 20, staffing levels were increased by 2 full-time and 1 part-time positions.	
2. Conduct a staffing study that includes evaluating efficiencies and compensation	Classification and Compensation Study underway.	
3. Right size staffing levels city-wide based on study results	No funding was allocated for such a study; discuss need/timing of study during FY 20-21 budget process.	
4. Consider starting salaries that compete with surrounding communities	Classification and Compensation Study underway.	
<ol> <li>Be consistent with staff development / policies / purchasing procedures</li> </ol>	Comprehensive Purchasing Policy under development (anticipated to be complete 1 <sup>st</sup> quarter of 2020). Revision of City Personnel Policy underway.	
6. Implement a staff development program (be consistent)	House Bill 3834 mandated cybersecurity training for all employees with computer access and elected officials – cybersecurity training program underway.	

Strategies	2019-2020 Progress	2020-2021 Progress
<ol> <li>Start developing / preparing current staff to take on leadership roles within the organization in the future. Work on succession planning: add Fire, add Electric, add Streets, and add Animal Control.</li> </ol>	Emphasis on leadership training for police personnel, cross training of job duties underway in Finance Department.	
8. Recruit and attract more bi-lingual staff	No funding was allocated to recruit bi-lingual staff; explore possible options during FY 20-21 budget process and the classification and compensation study.	
<ol> <li>Customer service / experience excellence training for the Utility and Planning Development teams</li> </ol>	Training budgeted item in FY 20 for Utility Customer Services staff.	

#### Goal #3 KPIs / Metrics:

# of new positions in 2019?

- # of new positions in 2020 and 2021?
- Did we perform a staffing efficiency/compensation study?
- Did we right-size our salaries based on that study by the end of 2020?
- Did we develop new consistent policies and procedures regarding professional development of staff?
- Did we develop new consistent policies and procedures regarding purchasing/procurement?
- Did we create and implement a new staff development program to ensure everyone has training opportunities?
- Did we begin grooming current staff for future leadership roles?
- □ How many staff do we have on a leadership track by the end of 2020?
- # of new employees added in 2019 through 2021 who are bilingual?
- Did we deliver Customer Experience Excellence training to every City employee?

## **Goal 4: Procedures / IT Management and Services**

Strategies	2019-2020 Progress	2020-2021 Progress
<ol> <li>Improve technology / create specific strategies to have better IT support based on Assessment results</li> </ol>	New outside IT management team hired; Strategic plan for current and emerging issues (cyber) near completion.	
<ol> <li>Upgrade all technology-related issues as recommended – desktops, servers, software, equipment, and peripherals. \$100K will pay for equipment, \$20K is licensing agreement costs.</li> </ol>	City-wide replacement of desktops with current operating systems complete; new servers in current fiscal year.	
3. Create a 5-year rolling IT equipment replacement plan	See above notes 1 and 2.	
4. Provide superior service by keeping technology up to date and being able to communicate with the public (keep an open line of communication through website.) Purchase next modules: INCODE	New PIO hired. Increased social media updates. INCODE permits and inspections software module implemented to track permit and inspections progress; online access to permit applications and tracking underway.	
5. Upgrade the server system	Desktop operating systems upgrade 100% complete. Server upgrades in progress.	
6. Streamline technology hardware, software processes within the City, based on Assessment recommendations	Ongoing and FY 20-21.	

Strategies	2019-2020 Progress	2020-2021 Progress
7. Upgrade all equipment and software and be trained on specific software to be used to maximum potential and determine which staff will require which trainings.	Current year 2020 departmental goal.	
8. Explore implementing downtown Wi-Fi	To be addressed in 2020 or 2021. Explore options with the Downtown Business Association and both Chambers of Commerce.	

#### Goal #4 KPIs / Metrics:

- □ Did we secure top quality technology support across all departments by the end of 2020?
- Did we upgrade our desktop computers?

% of employees who received upgraded computers by the end of 2020 (from 2018 numbers)?

- Did we upgrade our servers?
- Did we upgrade our computer software, subscriptions, and licenses?
- Did we upgrade our peripherals?
- Did we upgrade our other technology equipment?
- Did we establish an IT policy for updates and replacements that will keep us up-to-date from now through the future?
- Did we upgrade our City server system?
- Did we streamline our City technology processes?
- Did we secure training for staff to use all new equipment properly and efficiently?
- Did we investigate implementing WiFi throughout Downtown Lockhart?

#### **Goal 5: Public Safety**

Strategies	2019-2020 Progress	2020-2021 Progress
1. Provide quality public safety to all citizens of Lockhart		
a. Develop a specific Retention Strategy first	City-wide classification and compensation study underway. Fire: Council approved 7% salary adjustment in FY 19-20. Police: all officers to attend leadership training, host ceremonial recognition events, retention strategy under development.	
b. Continue to implement hiring strategies we developed such as Fire and Police.	Fire: Use of recruitment video; developing recruitment flyer for use with LISD and the public; career day with Lockhart High School students; Fire Chief to serve on LISD Career and Technical Education Advisory Committee. Police: In 2019, Lockhart Police Officers visited with police cadets attending the AACOG Academy and made presentations to 2 classes of prospective candidates. In 1 <sup>st</sup> quarter of 2020, LPD will make presentations to the CAPCOG Academy currently in progress.	

Strategies	2019-2020 Progress	2020-2021 Progress
c. Long-term public safety facility planning for Station #1.	Completed Fire Station No. 2. Analysis and cost estimate to remodel and upgrade Fire Station No. 1 underway.	
d. Develop an equipment replacement schedule. Seek funding for existing equipment (fire apparatus and patrol cars) replacements.	Developed an ambulance replacement schedule with Caldwell County and Seton. Upgrades to two-way radios (portables and mobiles) underway.	
e. Continue to ensure use of best practices / standards (research best practices, then implement)	<b>Fire</b> : Fire Department is preparing an emergency management tabletop exercise for City staff. <b>Police</b> : Upgraded Police Officer body- worn cameras to 3 <sup>rd</sup> generation models.	
f. Evaluate Accreditation opportunities	<b>Fire:</b> Reviewing the Texas Fire Chief's Association (TFCA) accreditation process before formal enrollment. <b>Police:</b> Currently reviewing the 166 Texas Law Enforcement Best Practices. Will submit for recognition in the 3 <sup>rd</sup> quarter of 2020.	

Strategies	2019-2020 Progress	2020-2021 Progress
g. Traffic safety improvements: turn lanes and traffic lights	N/A Brand new/created in 2020	
h. Begin TXDOT safety projects	N/A Brand new/created in 2020	
i. Promote a Neighborhood Watch Program	N/A Brand new/created in 2020	

#### Goal #5 KPIs / Metrics:

# of new law enforcement officers hired in 2019?

# of new law enforcement officers hired in 2020?

# of new law enforcement officers hired in 2021?

% law enforcement officers retained? %

# of new firefighters hired in 2019?

- # of new firefighters hired in 2020?
- # of new firefighters hired in 2021?

% firefighters retained? \_\_\_\_\_%

- Did we develop a long-term public safety facilities plan?
- Did we develop a public safety equipment replacement schedule?
- Did we implement that new replacement schedule?
- □ Did we research and record best practices across the country regarding public safety policy?
- Did we make any modifications to our public safety policies based on that research?
- Did we explore and evaluate Accreditation opportunities?
- Did we implement new turn lane and traffic light improvements in 2020-2021?
- Did we begin the TXDOT safety projects?
- Did we proactively promote a Neighborhood Watch Program for Lockhart?

#### Conclusion

At the end of the planning retreat, the facilitator reminded all the participants that these goals would only be achieved if they held true to their commitments today to implement these specific strategies and tactics.

She reminded them that they are one team working toward one vision. The city council and management team agreed to use this document regularly throughout 2020 and 2021 to track progress and measure accomplishments.



# City of Lockhart

2019-2020 Strategic Priorities

Prepared by:



## **City of Lockhart**

#### **Summary**

On February 1 & 2, 2019 the City of Lockhart hosted two half-day planning sessions to develop goals and strategies for the next 2 years. Some of these goal areas were internal, whereas others were external. The following is the process used to reach the conclusions for the plan.

The process began with a preliminary phone meeting between the facilitator and Steve Lewis, City Manager, to go over key issues facing the City, understand the programs and projects underway through the community, and to prepare the agenda and format for the planning retreat.

The first portion of the strategic planning process began on Friday, February 1, 2019 with the City Manager and the City of Lockhart Management Team. The facilitator began by asking the Management Team participants what their expectations for discussion for the day were. She then took the team through a SWOT (Strengths, Weaknesses, Opportunities, & Threats) Analysis. The next group exercise was a brainstorm called Start/Stop/Continue that lists the things that need to begin happening, stop happening, and are mission-critical and must continue regardless of circumstances.

The facilitator then guided the Management Team through 2019-2020 goal and strategy development to recommend to the City Council the following day.

On Saturday, February 2, 2019, the City Council and City Manager convened to review, revise, and establish priorities related to the recommendations generated the day before by the Management Team. Prior to the review, the facilitator asked the City Council to list their expectations for discussion for the day.

The following are the results.

### Management Team Expectations for the Day's Discussion Topics

- That City Council will take what we say seriously
- Consider all staff in decisions
- Hear each other's goals
- Live by the plans we create / develop
- That Council develop goals / priorities based on sound data / research
- Focus
- Consider quality of life as over-arching goal

- Discuss business attraction vs. recruitment
- Being prepared for growth
- Facilities improvements
- Facilities maintenance
- How do we give back to those who need extra help?
- Smart land use practices
- Discuss Tourists/Tourism what is there for kids to do while in town visiting family?

## **City Council Expectations for the Day's Discussion Topics**

- Capitalize on Tourism
- Discuss Wi-Fi
- Capitalize on BBQ Capital of Texas
- Cleaning up of unsightly properties (residential)
- Work in unity today
- Serve our community
- Focus
- To discuss Economic Development targeting technology jobs

- Industrial Park is full now what?
- Cleaning up of City properties / facilities
- Actually implement our goals
- Discuss the direction of Economic Development
- Think bigger / think change / embrace change
- Develop our identity
- Attractive gateway signage
- Employee wages
- Technology infrastructure

## **SWOT** Analysis

The facilitator guided the participants through an analysis of their current Strengths, the current Weaknesses or Challenges they are facing, Opportunities that may come their way in the future, and Threats that are possible to occur in the future. Note that there are no right or wrong answers here and no implication of likelihood. This is simply a brainstorm of the opinions of the participants to get them thinking about goals in the next portion. The Management Team listed their responses first, then the City Council added additional items the following day.

## Strengths

- Historic district
- County seat
- BBQ Capital of Texas
- Location to highways
- Tourism
- Small town (family-oriented)
- Growing room for more
- Desire to manage growth
- Good development process
- Proximity to Austin
- Comparable housing prices
- Existing capacity of utilities
- Easy mobility
- Economic Development Sales tax
- Clark Library
- Baker Theatre

- Ease of developing land (flat)
- Employees who experience long tenure
- Volunteers
- CTR (Chisholm Trail Roundup) & other local events
- Community support
- Recognizable court house
- Movies / film production (TFC)
- Long-term water planning
- High-level financial planning
- Competitive building / development fees
- "Real" city with well-managed growth
- New energy
- Proximity to large cities / airport
- New residents new ideas changing priorities
- Diversity
- First Friday Downtown Event

#### Weaknesses / Challenges

- Incentives Economic Development lack of use
- Technology aging equipment and software
- Infrastructure
- Facilities condition / maintenance
- Competitive salaries within region
- Training opportunities
  - o Professional development
  - o Budget
- Closed minds have always done it this way
- Tourism
- Managing growth
- Need for succession planning
- Public perception influencing job applicant pool
- Weak tax base
- Limited in-town post-secondary educational opportunities
- Lack of retail
- Lack of entertainment (kids)
- Limited grocery options

- City-owned property
- College
- Venue / convention center
- Lack of hotels
- Entryways to community
- Not using TIF financing
- Emerging downtown organization
- How to effectively support increasing, ever-growing number of festivals
  - o Create packages for vendors and festivals
- No city recreation programs
- In-kind services
- Very limited public transportation services
- Outdated web information
- Poor communication with citizens

## **Opportunities**

- Expand airport (hangars)
  - Install AWOS (Automated Weather Observing System)
- Improve working conditions of employees
- Proximity to Austin
- Implement first phase of parks master plan
- SH-130 has great properties but not city-owned property
- Undeveloped lots on Square and north / northwest of Square
- Long-tenured elected leadership
- Increase community involvement
- To develop positive relationship with County, School, and organizations
- Quality economic growth
- Franchise recreational or entertainment venues (theaters, bowling, outlets, concerts, water parks)
- Community college campus
- Increased communication needed with ISD for school planning, infrastructure, etc.

- Expand walking / biking opportunities for exercise and community involvement
- Lockhart Springs (natural spring)
- Lockhart State Park transfer to City
- Potential residential development around golf course
- Development within historic district
- School district growth
- Housing growth
- Business growth
- St. Paul Church and other redevelopment opportunities
- Hospital / medical facilities
- Public bathrooms downtown
- Develop Industrial Park
- More involvement with San Marcos Greater Partnership
- Partnership with Austin Chamber
- EDC \$ will go further today than in 2 years (spec buildings, parking)

#### Threats

- Economic recession
- Voter turnout
- Government shutdown
- Citizen input
- Natural disaster
- Leadership in government
- Lack of economic development direction
- Competition from other cities
- Lack of resources
- Building maintenance
- Technology cyber security
- Surging population
- Infrastructure improvement
- Maintaining reputation

- Planning without follow through
- Lack of educated workforce skilled labor
- Crime
- Lack of workforce people
- Retention and hiring
- Youth retention
- School quality
- Lack of industry
- Lack of racial unity
- Micro-managing
- Other utilities providers
- Homeless services transportation
- Types of future growth

## Start/Stop/Continue

The facilitator guided the Management Team through an exercise that challenged them to brainstorm things that the City really needed to begin doing, what they should stop doing that could be a waste of resources, and what must they continue doing, regardless of circumstances. Below are their responses. Note that there are no right or wrong items; these are merely individuals' opinions about the things that should and shouldn't change in Lockhart. Just because one person has a certain opinion on a topic, that does not imply anyone else shared that opinion.

#### Start

- Space allocation study
- Renovate City buildings construct
- Downtown bathrooms
- Improve salaries salary survey
- Staff development program / policies / procedures
- Consistency in purchasing
  - o Revamp purchasing policy
- Replacing capital equipment / vehicles vehicle fund
- Mandatory single stream recycling
- IT department, in-house City Engineer
- New technology in terms of equipment, network, server, software
- Re-assess who is in charge of downtown redevelopment
  - o Name which entity (or entities) funds downtown redevelopment initiatives
  - o Name which entity (or entities) manages downtown redevelopment initiatives
- 2020 Comprehensive Master Plan Update that includes a future land use plan and map

# Stop

- In-house utility billing (consider outsourcing)
- Outsourcing IT (consider bringing in-house)
- Repetitive useless paperwork (paperwork/policies must be updated and streamlined)
- Increasing overtime in fire and police (hire more to fix this issue)
- Using outdated equipment
- Hand -picking collections of recycled goods (business pick up)
- Laying asphalt driveway approaches for "free"
- Demolition of condemned houses stop doing in-house (needs to be outsourced)

#### Continue

- Meeting with County, City, School, Chamber, EDC
- Implementing 2020 Plan and Updates
- Attracting businesses growth
- Providing superior service
- Redeveloping Downtown
- Implement Parks Master Plan
- Being a great place to work
- Public investments along SH-130
- Supporting festivals / movie projects
- Financial planning
- Embracing tourism

## **Goal 1: Economic Development / Planning**

Strategies
1. Partner with LISD and local youth organizations to encourage careers in local emergency services (Fire and Police)
2. Reassess who is in charge of managing and funding downtown development and tourism
3. Attract a post-secondary education campus / facility
4. Complete updating our development ordinances
5. Consider development tools to facilitate attraction / recruitment to SH 130 corridor
6. Bring utilities, assist assembling parcels, rezoning tracts along SH 130
a) Shovel ready
b) Pursue prospects
7. Start investing in more property for growth
8. Explore next industrial park
9. HOT (Hotel Occupancy Tax) Funds – revamp structure
10. Economic Development Strategic Plan
11. Robust LEDC website

#### Goal #1 KPIs / Metrics:

- Did we partner with LISD & other youth organizations to encourage emergency services careers?
- Did we reassess downtown development and tourism initiatives and who leads each?
- Did we initiate efforts to attract a post-secondary educational institution or facility to Lockhart?
- Did we completely update our development ordinances?
- Did we brainstorm development tools for SH-130 development?
- Did we bring utilities and assemble parcels along SH-130?
- □ Did we develop shovel-ready development sites?
- □ Did we market those sites to prospective investors?
- Did we develop plans for our next industrial park?
- □ Did we revamp the way HOT funds are structured?
- Did we develop and implement an Economic Development Strategic Plan?
- Did the Lockhart EDC revamp their website to better attract investment?

#### Goal 2: Quality of Life / Quality of Facilities

Strategies
1. Invest money to improve the appearance of our town (streets, parks, entry signs)
2. Conduct a Space Study of City Buildings and facilities including City Hall
3. Improve the image of City facilities as needed
4. Update, renovate, and construct City facilities as needed
5. Implement the Parks Master Plan, improving the quality of life for community
6. Conduct a citywide quality of life citizen survey

#### Goal #2 KPIs / Metrics:

\$ amount invested in streets in 2019 and 2020? \$	
--	--

- \$ amount invested in parks in 2019 and 2020? \$\_\_\_\_\_
- \$ amount invested in gateway entry signs in 2019 and 2020? \$\_\_\_\_\_
- # of City facilities we improved the appearance of?
- □ Which facilities did we improve the image of?
- **D** Did we implement elements of the Parks Master Plan?
- Did we secure quotes on a Space Study of City buildings including City Hall?
- □ How many City-owned buildings did we renovate or retrofit?
- Did we conduct a citywide quality of life citizen survey?
- □ Did we address levels of service based on the citizen responses we received?
- Did we address levels of satisfaction based on the citizen responses we received?
- Did we address areas for improvement based on the citizen responses we received?

#### **Goal 3: Staffing / Personnel**

Strategies
1. Consider hiring additional personnel (engineer, IT, etc.)
2. Conduct a staffing study that includes evaluating efficiencies and compensations
3. Right size staffing levels city-wide based on study results
3. Consider starting salaries that compete with surrounding communities
4. Be consistent with staff development / policies / purchasing procedures
5. Implement a staff development program (be consistent)
6. Start developing / preparing current staff to take on leadership roles within the organization in the future
7. Bi-lingual staff
8. Customer service / experience excellence training

#### Goal #3 KPIs / Metrics:

# of new positions in 2019 and 2020?

- Did we perform a staffing efficiency/compensation study?
- Did we right-size our salaries based on that study by the end of 2020?
- Did we develop new consistent policies and procedures regarding professional development of staff?
- Did we develop new consistent policies and procedures regarding purchasing/procurement?
- Did we create and implement a new staff development program to ensure everyone has training opportunities?
- Did we begin grooming current staff for future leadership roles?
- □ How many staff do we have on a leadership track by the end of 2020?
- # of new employees added in 2019 and 2020 who are bilingual?
- Did we deliver Customer Experience Excellence training to every City employee?

#### Goal 4: Procedures / IT / Software and Hardware

1.	Conduct a Technology Assessment that yields specific recommendations
2.	Improve technology / create specific strategies to have better IT support based on Assessment results
3.	Upgrade all technology-related issues as recommended – desktops, servers, software, equipment, and peripherals
4.	Start replacing old equipment
5.	Provide superior service by keeping technology up to date and being able to communicate with the public (keep an open line of communication through website)
6.	Carefully weigh all the pros and cons of considering bringing IT in-house
7.	Upgrade the operating system
8.	Streamline technology hardware, software processes within the City, based on Assessment recommendations
9.	Upgrade all equipment and software and be trained on specific software to be used to maximum potential
10.	Explore implementing downtown Wi-Fi

## Goal #4 KPIs / Metrics:

- □ Did we conduct a Technology Assessment?
- Did we secure top quality technology support across all departments by the end of 2020?
- Did we upgrade our desktop computers?
- % of employees who received upgraded computers by the end of 2020 (from 2018 numbers)?
- Did we upgrade our servers?
- Did we upgrade our computer software, subscriptions, and licenses?
- Did we upgrade our peripherals?
- Did we upgrade our other technology equipment?
- Did we establish an IT policy for updates and replacements that will keep us up-to-date from now through the future?
- Did we carefully weigh all the pros and cons of keeping IT outsourced vs. bringing it in-house?
- Did we upgrade our City operating system?
- Did we streamline our City technology processes?
- Did we secure training for staff to use all new equipment properly and efficiently?
- Did we investigate implementing WiFi throughout Downtown Lockhart?

## **Goal 5: Public Safety**

Strategies
1. Provide quality public safety to all citizens of Lockhart
a) Develop a specific Retention Strategy first
b) Develop a specific Hiring Strategy
c) Long-term public safety facility planning
d) Develop an equipment replacement schedule
e) Ensure use of best practices / standards (research best practices, then implement)
f) Evaluate Accreditation opportunities

## Goal #5 KPIs / Metrics:

# of new law enforcement officers hired in 2019?

# of new law enforcement officers hired in 2020?

% law enforcement officers retained?

# of new firefighters hired in 2019?

# of new firefighters hired in 2020?

% firefighters retained?

- Did we develop a long-term public safety facilities plan?
- Did we develop a public safety equipment replacement schedule?
- Did we implement that new replacement schedule?
- Did we research and record best practices across the country regarding public safety policy?
- □ Did we make any modifications to our public safety policies based on that research?
- Did we explore and evaluate Accreditation opportunities?

## Conclusion

At the end of the planning retreat, the facilitator reminded all the participants that these goals would only be achieved if they held true to their commitments today to implement these specific strategies and tactics.

She reminded them that they are one team working toward one vision. The participants agreed to use this document regularly throughout 2019 and 2020 to track progress and measure accomplishments.

		CITY COUNCIL FY 18-19 GOALS (FINAL COMBINED)				
		PRIORITY ORDER				
COUNCILMEMBER	PRIORITY	ORITY FY 18-19 GOALS				
CASTILLO	1	Infrastructure Improvements: streets				
GONZALES-SANCHEZ	1	Hire A City Manager				
MCGREGOR	1	Economic development, creating and retaining jobs, grocery campaign.				
MENDOZA	1	Pay Raise City Employees.				
MICHELSON	1	Public relations position/ get the word out about Lockhart (promoting)				
WESTMORELAND	1	Infrastructure Improvements: streets				
WHITE	1	Economic development, creating and retaining jobs, grocery campaign.				
CASTILLO	2	Economic development, creating and retaining jobs, grocery campaign.				
GONZALES-SANCHEZ	2	All Department Heads to Budget Salary Increases for all City Employees.				
MCGREGOR	2	Work with LISD to establish a community recreation center at the Adams Gym, per under Parks				
MENDOZA	2 2	Economic development, creating and retaining jobs, grocery campaign.				
MICHELSON	2	Signage in Lockhart (highway, downtown, and toll) / Wayfinding, branding,)				
WESTMORELAND	2	Signage in Lockhart (highway, downtown, and toll) / Wayfinding, branding,)				
WHITE	2	Public relations position				
CASTILLO	3	Continued police community committee involvement, neighborhood watch, gang awareness				
		Infrastructure: Continue City Infrastructure: Drainage, Street Repairs, Completion of Curbing, Brighter Lightin				
GONZALES-SANCHEZ	3	in Neighborhoods				
MCGREGOR	3	Prepare Fire Station #3 (so we can have existing station remodeled)				
MENDOZA	3	Continued police community committee involvement, neighborhood watch, gang awareness				
MICHELSON	3	Prepare Fire Station #3 (so we can have existing station remodeled)				
WESTMORELAND	3	More enforcement of codes directed at unsightly properties				
WHITE	3	Wayfinding, branding, develop new entry sign and city markers				
CASTILLO	4	City Facilities: Maintenance and repairs Economic Development: Recruit more businesses especially retail and continue efforts; contact existing and vacant building owners to see if they are willing to work with the City of Lockhart to bring retail businesses and				
		specialty shops, as well as industrial. Purchase buildings and land when on the market for possible new				
GONZALES-SANCHEZ	4	businesses for the city.				
MCGREGOR	4	Public relations position work with social media/ get the word out about Lockhart				
MENDOZA	4	City Facilities: Maintenance and repairs				

U:\Vance Files\1A Public Works\City Council\Goals and Objectives\FY 18-19\FINAL GROUP\COMBINED GROUP SUBMITTED

		CITY COUNCIL FY 18-19 GOALS (FINAL COMBINED)
		PRIORITY ORDER
COUNCILMEMBER	PRIORITY	FY 18-19 GOALS
MICHELSON	4	Refurbish City Hall inside (making it more inviting)
WESTMORELAND	4	Move forward with St Paul property project
WHITE	4	Park improvements- consider medium to long range plan for Town Branch development
CASTILLO	5	Affordable housing
		Police Task Force: Budget extra funds for a Police Task Force, a Narcotics Officer and a Mental Health Officer to address any drug and gang related problems and mental issues our city is being faced not only on the East side of our city but citywide. Budget for updated training for our police officers. There is a lot of training that is free
GONZALES-SANCHEZ	5	but a lot additional money for registration fees and course material.
MCGREGOR	5	Free public wifi on the square
MENDOZA MICHELSON	5	Parks improvements Continued police community committee involvement, neighborhood watch, gang awareness
WESTMORELAND	5	Angled parking downtown: N Main and N Commerce Sts(change during downtown drainage project)
WHITE	5	Continued police community committee involvement, neighborhood watch, gang awareness
CASTILLO	6	Wellness for employees

U:\Vance Files\1A Public Works\City Council\Goals and Objectives\FY 18-19\FINAL GROUP\COMBINED GROUP SUBMITTED



# CITY COUNCIL FY 18-19 GOALS Category Order and Comments by City Manager

Council agreed at February 13 meeting that each Councilmember will submit at least 5 category goals in priority order to the City Manager to be considered by Council at first meeting in March, 2018

M	PRIORITY #	GOALS IDENTIFIED BY COUNCIL FOR FY 18-19: SORTED BY CATEGORY FINAL LIST BY COUNCIL PRIORITIZED BY CATEGORY: SUBMIT TO CITY MGR BY MARCH 1 PLEASE	SUGGESTED FUNDING SOURCE BY COUNCILMEMBER	SORTED BY CATEGORY
1		Improve communication between City and Chamber of Commerce	In-House	Chamber
		City Facilites	GF	City Bldgs
-		Refurbish City Hall inside (making it more inviting)	Gen Fund	City Bldgs
		Prepare Fire Station 3 (so we can have main station remodeled)	A LOUGH AND	
-	-		Gen Fund	City Bldgs
		Hire A City Manager. Hire a City Manager that is Well Rounded and Experienced and Will Help our City to Continue to Grow for the right and positive reasons. To hire a City Manager that will allow our Department Heads to Grow and Improve Our Departments with their recommended suggestions not only from our department heads but from our employees. Working Smarter not Harder.	GF	City Manager
		More code enforcement of codes directed at unsighity properties Continue demo of unsafe structures and pursue liens aggressively	In-House GF	Code Enforc Code Enforc
		Convention Center. Our city is growing and there are too many events, programs and conferences that are going to other surrounding areas to have these events and those surrounding area businesses are benefitting and money is being spent in those areas instead on money being spent in our city. Granted, we do have meeting facilities in our city but these meeting facilities do not accommate the number of people for the above events that have been mentioned.	GF GF	Convention Center
		Downtown improvements-lighting, pedestrian safety, south plaza idea? Sculpture? Sidewalk mosaics?		Downtown
_		Economic development, creating and retaining jobs, grocery campaign	general fund, LEDC	Econo Devi
		Economic Development	GF	Econo Devi
		Expand economic development (by helping to spread the word & being more involved) Economic Development: Recurit more businesses especially retail and continue efforts; contact existing and vacant building	Gen Fund	Econo Devi
		owners to see if they are willing to work with the City of Lockhart to bring retail businesses and speciality shops, as well as industrial. Purchase buildings and land when on the market for possible new businesses for the city. Art Galleries and Music Venues have increased within our downtown area and though many many not appreciate these type of business and or venues, it is good for our downtown and its livelihood. Let's work on getting more of the speciality shops and boutiques in or around the squure.	GF	Econo Devl
-		Pay raise across the board	GF	Employees
		the per concrete records to bring the second of the internet internet second	GF	Employees
		Tenness for entities to the second	GF	Employees
		Employee: Possible additional Employee Holiday Time Off-Alternating System. Even though this has been discussed and the reasons for why it cannot be done. I would like to see a time off alternating system, especially during the holidays. I did appreciate that the city employees were allowed to stay home during our icy, sleet and snow days. The safety of our employees is very important.	GF	Employees
		Subdivision developemnt to attract more businesses to Lockhart. Increase the number of homes, apartments, housing. Our city is growing with new citizens wanting to make Lockhart their home but due to the number of housing available, they wait and or possibly lose interest.	GF	Housing
		Infrastructure	GF	Infrastructure
1		Infrastructure improvement- uncurbed streets, street rehab	GF	Infrastructure
		Improve Streets (repairs)	In-House	Infrastructure

M NITIALS	PRIORITY #	GOALS IDENTIFIED BY COUNCIL FOR FY 18-19: SORTED BY CATEGORY FINAL LIST BY COUNCIL PRIORITIZED BY CATEGORY: SUBMIT TO CITY MGR BY MARCH 1 PLEASE	SUGGESTED FUNDING SOURCE BY COUNCILMEMBER	SORTED BY CATEGORY
		Infrastructure: Continue City Infrastructure: Drainage, Street Repairs, Completion of Curbing, Brighter Lighting in Neighborhoods	GF	Infrastructure
		Angled parking for N Main and N Commerce Streets (change during downtown project)	In-House	Parking Downtown
		Parking around and surrounding the square. Issues with larger vehicles parked in areas that are narrow and that make it hard to see oncoming traffic. Our city is growing and we have been very fortunate with our parking however, it is a concern		
		especially when you have the bigger and wider trucks that are parked in an area that is for a moderate size car. It becomes a		
		hazard and a blind spot when trying to reverse out of the parking space and a blind spot for any and all pedestrians.	GF	Parking Downtown
		Continue to work on City Park improvements	Gen Fund	Parks
		Revive all City parks	Grants	Parks
		Work with LISD to establish a community recreation center at Adams Gym, perhaps under Parks (PUBLIC HEALTH/PARKS)	General Fund/Parks & Rec	Parks
		Add 3 positions to the Parks Department, to help facilitate other improvements (PARKS)	General Fund/Parks & Rec	Parks
		Park improvements - consider medium to long range Town branch development	GF	Parks
		Develop a dog park as part of the Stueve Lane Monte Vista Tract (PARKS/ANIMAL SHELTER/PUBLIC HEALTH)	General Fund/Parks & Rec	Parks
		Parks Improvemens: Purchase and update the park equipment to provide safe and fun filled parks for all to use.	GF	Parks
		Start Planning for 2040 plan	GF	Planning
		Police	GF	Police
		Continued Police Community committee involvement, neighborhood watch, gang awareness	GF	Police
		Work with Police Department to bring back drug enforcement program	Gen Fund	Police
		Get back to Neighborhool Townhall Meetings	GF	Police
		Police Task Force: Budget extra funds for a Police Task Force, a Narcotics Officer and a Mental Health Officer to address any drug and gang related problems and mental issues our city is being faced not only on the East side of our city but citywide. Budget for updated training for our police officers. There is alot of training that is free but alot additonal money for registration fees and course material. I am grateful that the Police Department did invest in our Drug Dog and is being utilizied		
		by the school as well.	GF	Police
		High School cadet programs for police, fire, EMS	GF	Police/Fire
		Public relations position to deal with social media	GF	Public Relations
		Get the word out about Locknart (promoting, hiring a Public Relations person)	Gen Fund	Public Relations
		Sidewalk repair and expansion	GF	Sidewalks
		Signage in Lockhart (highway, downtown, and tol! road)	Gen Fund	Signage
		Wayfinding, branding - develop new entry sign and city property markers	GF	Signage
		Move Forward with St Paul property project	In-House	St Paul Gift
		Devlop an oral history project to support a future "Walking Tour" app for Lockhart (ECONOMIC DEV/DOWNTOWN)	General Fund/Fundraising	Tourism
		More Events to Attract Tourism in Lockhart and Include Way Finding Signage (Hotels and Restaurants). Added events,		
		especially the events that are free to the public do very well for the city as well as for the businesses and tourism. I welcome		
		new events to the city but need to be selective in the events that we do host.	GF	Tourisn
		Create a Good Neighbor program (Lockhart Utility Customers can add an additional amount to utility bill to help others)	GF	Utility Customers

PRIORITY #	GOALS IDENTIFIED BY COUNCIL FOR FY 18-19: SORTED BY CATEGORY FINAL LIST BY COUNCIL PRIORITIZED BY CATEGORY: SUBMIT TO CITY MGR BY MARCH 1 PLEASE	SUGGESTED FUNDING SOURCE BY COUNCILMEMBER	SORTED BY CATEGORY
	Access to Municipal Court for Utility Payments	In-House	Utility Customers
	Free public wifi on the square as part of the redevelopment on the North side (ECONOMIC DEV/DOWNTOWN)	CAPCOG Grant?	Wifi
	Free public wifi on the square as part of the redevelopment on the North side	GF	Wifi

CM	PRIORITY #	GOALS IDENTIFIED BY COUNCIL FOR FY 18-19: SORTED BY CATEGORY	SUGGESTED FUNDING SOURCE BY COUNCILMEMBER	SORTED BY CATEGORY	CITY MANAGER COMMENTS
BW.	7	Improve communication between City and Chamber of Commerce	In-House	Chamber	City Staff works together with Chambers on all their events by being a co-sponsor with many In-kind services. Robert Tobias attends their meetings and periodically makes presentations about Economic Development issues.
IC	4	City Facilities	GF	City Bldgs	Budget for roofs and major repairs
JEFF M	5	Kefurbish City Hall inside (making it more inviting)	Gen Fund	City Bldgs	Working on it; repairs to ceiling in progress, restrooms to be refurbished and replace signage with more informative directions.
JEFF M	7	Prepare Fire Station 3 (so we can have main station remodeled)	Gen Fund	City Bldgs	New plans will be prepared working with new Chief who has different ideas than the previous Chief
AGS	1	Hire A City Manager. Hire a City Manager that is Well Rounded and Experienced and Will Help our City to Continue to Grow for the right and positive reasons. To hire a City Manager that will allow our Department Heads to Grow and Improve Our Departments with their recommended suggestions not only from our department heads but from our employees. Working Smarter not Harder.	GF In-House	City Manager Code Enforc	I concur. The current City Mgr has rode back of garbage trucks, climbed electrical poles, worked water/sewer/asphalt/concrete projects, and has been a utility collections clerk, and during these experiences learned the value of suggestions for change that comes from employees in such positions. All department heads/supervisors are encouraged to listen to employees who have constructive ideas that would benefit in performing assigned tasks. City Mgr has also learned there are employees who keep there hands in their pockets and talk while everyone else is working and these are the same ones who are often found to be dishonest in their paperwork, sleep on the job, and have a poor ettendance record. Will continue to address as complaints come in and as found during investigation outings.
LW	8	Continue demo of unsafe structures and pursue liens aggressively	GF	Code Enforc	Will continue to address and City Attorney exploring process to recover demolition costs
AGS		Convention Center. Our city is growing and there are too many events, programs and conferences that are going to other surrounding areas to have these events and those surrounding area businesses are benefitting and money is being spent in those areas instead on money being spent in our city. Granted, we do have meeting facilities in our city but these meeting facilities do not accommodate the number of people for the above events that have been mentioned.	GF	Convention Center	HOT funds and/or Bond Issue. Maintenance funds will be a minimum of \$150,000 annually not including director's salary, utilities, and insurance.
LW	9	Downtown improvements-lighting, pedestrian safety, south plaza idéa? Sculpture? Sidewalk mesaics?	GF	Downtown	CAPCOG/CO project will address
w		Economic development, creating and retaining jobs, grocery campaign	general fund, LEDC	Econo Devi	Robert Tobias working with several companies now See above
C	2	Economic Development	lor.	Econo Devi	Dee above

RISS AMU/Varia+Files/1A Fablic Works/City Council/Goali and Objectives/FY 18-19/COUNCIL COMBINED F/ 18-19 Goale

CM	PRIORITY #	GOALS IDENTIFIED BY COUNCIL FOR FY 18-19; SORTED BY CATEGORY	SUGGESTED FUNDING SOURCE BY COUNCILMEMBER	SORTED BY CATEGORY	CITY MANAGER COMMENTS
JEFF M	3	Expand economic development (by helping to spread the word & being more involved)	Gen Fund	Econo Devi	Robert Tobias is involved with the San Marcos Partnership, local chambers, and with downtown businesses on a regular basis, Leads from the Governor's office and the Austin Chamber are also pursued as applicable.
AGS		Economic Development: Recruit more businesses especially retail and continue efforts; contact existing and vacant building owners to see if they are willing to work with the City of Lockhart to bring retail businesses and specialty shops, as well as industrial. Purchase buildings and land when on the market for possible new businesses for the city. Art Galleries and Music Venues have increased within our downtown area and though many not appreciate these type of business and or venues, it is good for our downtown and its livelihood. Let's work on getting more of the specialty shops and boutiques in or around the square.	GF	Econo Devl	The problem is that many of the property owners downlown do not have the funds to customize their buildings to support specialty shops which most the time are not willing to spend money on a building. Rob Tabias is exploring ways to address this issue.
UAN M	1	Pay raise across the board	GF	Employees	Estimated Costs Including Benefits: For each 1% for non-civil service= \$52,000 For each 1% for civil service = \$28,000
AGS	2	All Department Heads to Budget Salary Increases for all City Employees.	GF	Employees	See above
IC.	5	Wellness for employees	GF	Employees	City provides good health insurance (\$586 per month each) with wellness plans for employees; many Cities have stopped this benefit and only provide a stipend for insurance.
AGS		Employee: Possible additional Employee Holiday Time Off-Alternating System. Even though this has been discussed and the reasons for why it cannot be done, I would like to see a time off alternating system, especially during the holidays. I did appreciate that the city employees were allowed to stay home during our icy, sleet and snow days. The safety of our	GF	Employees	City employees with vacation leave and holiday time are off 23 days a year with pay which is more than a month of work days. The only holidays not given that we found are Columbus Day and Texas Independence Day. Employee safety is very important, however, some employees must come in to make conditions safe for residents and to respond to emergency conditions and that responsibility belongs to each department head who determines based on staff levels and skills time off during holiday times.
AGS		Subdivision development to attract more businesses to Lockhart. Increase the number of homes, apartments, housing. Our city is growing with new citizens wanting to make Lockhart their home but due to the number of housing available, they wait and or possibly lose interest.	GF	Housing	6 housing projects in place at different phases. City Manager recommended incentives to builders three years ago which Council approved and during the time it was in place it produced more housing. As a result, more engineering of subdivisions has begun.
C			GF	Infrastructure	\$400,000 or more yearly needed for streets
w			GF	Infrastructure	See above. It will take a major bond issue to address all streets that do not have curbs.
3W			In-House	Infrastructure	See above.

8-55 AMU:\Vance Files\1A Public Works\City Council\Gools and Objectives\FY 18-19\COUNCIL CDMBINED FY 18-19 Goals

CM INITIALS	PRIORITY #	GOALS IDENTIFIED BY COUNCIL FOR FY 18-19: SORTED BY CATEGORY	SUGGESTED FUNDING SOURCE BY COUNCILMEMBER	SORTED BY CATEGORY	CITY MANAGER COMMENTS
AGS	3	Infrastructure: Continue City Infrastructure: Drainage, Street Repairs, Completion of Curbing, Brighter Lighting in Neighborhoods	GF	Infrastructure	For streets please see above. Brighter lighting is always a challenge in a city with so many trees. Lockhart still must comply with Senate Bill 5 which regulates power usage. Several cities have passed an ordinance that does not allow for the planting of trees within 15' of the right of way to improve lighting of streets and reduce tree trimming around power lines.
BW	4	Angled parking for N Main and N Commerce Streets (change during downtown project)	In-House	Parking Downtown	Scheduled with downtown improvements. Should also consider making 100 Blocks of N Main and N Commerce one- way and possibly consider other blocks downtown especially north/south streets.
AGS	10	Parking around and surrounding the square. Issues with larger vehicles parked in areas that are narrow and that make it hard to see oncoming traffic. Our city is growing and we have been very fortunate with our parking however, it is a concern especially when you have the bigger and wider trucks that are parked in an area that is for a moderate size car. It becomes a hazard and a blind spot when trying to reverse out of the parking space and a blind spot for any and all pedestrians.	GF		Scheduled with downtown improvements
EFF M	2	Continue to work on City Park improvements	Gen Fund	Parks	Master Plan near complete
BW	2	Revive all City parks	Grants	Parks	Master Plan near complete
км км	2	Work with LISD to establish a community recreation center at Adams Gym, perhaps under Parks (PUBLIC HEALTH/PARKS) Add 3 positions to the Parks Department, to help facilitate other improvements (PARKS)	General Fund/Parks & Rec Ceneral Fund/Parks & Rec	Parks Parks	Mayor is visiting with LISD about this Approx. \$100,000 to budget not including equipment and vehicles
LW		Park improvements - consider medium to long range Town branch development	GF	Parks	Bond issue needed
км	4	Develop a dog park as part of the Stueve Lane Monte Vista Tract (PARKS/ANIMAL SHELTER/PUBLIC HEALTH)	General Fund/Parks & Rec	Parks	Estimate on this property is \$ 25000 using used fencing. Maintenance and insurance are also cost factors
AGS		Parks Improvements: Purchase and update the park equipment to provide safe and fun filled parks for all to use.	GF	Parks	Master Plan near complete
JUAN M		Start Planning for 2040 plan	GF	Planning	Needs to be done
C	3	Police	GF	Police	Chief Pedraza is working on these issues. Recently issued update that was sent to Council.
LW		Continued Police Community committee involvement, neighborhood watch, gang awareness	GF	Police	See above
EFFM		Warehuith Dalice Department to bring back drug opforcement program	Gen Fund		See above
UAN M	5		GF		Will get with Chief about this

÷

8:56 AMU:\Vance Files\1A Public Works\City Council\Goals and Objectives\FY 18-19\COUNCIL COMBINED FY 18-19 Goals

CM	PRIORITY #	GOALS IDENTIFIED BY COUNCIL FOR FY 18-19: SORTED BY CATEGORY	SUGGESTED FUNDING SOURCE BY COUNCILMEMBER	SORTED BY CATEGORY	CITY MANAGER COMMENTS
AGS	5	Police Task Force: Budget extra funds for a Police Task Force, a Narcotics Officer and a Mental Health Officer to address any drug and gang related problems and mental issues our city is being faced not only on the East side of our city but citywide. Budget for updated training for our police officers. There is a lot of training that is free but a lot additional money for registration fees and course material. I am grateful that the Police Department did invest in our Drug Dog and is being utilized by the school as well.	GF	Police	Chief Pedraza reports that Lockhart has two certified mental health officers, and he feels there is sufficient funding for training. He also reports that a new Narcotics Officer would cost about \$90,000 for salary/benefits, training, a vehicle, and all required equipment.
LW	10	High School cadet programs for police, fire, EMS	GF	Police/Fire	Will visit with department heads again about this
LW	6	Public relations position to deal with social media	GF	Public Relations	Position would cost with benefits about \$45,000 annually and would need more tasks to perform.
JEFF M	6	Public relations position to deal with social media	GF	Public Relations	See above
1.W		Sidewalk repair and expansion	GF	Sidewalks	Costs average about \$25 per linear foot
JEFF M		Signage in Lockhart (highway, downtown, and toll road)	Gen Fund	Signage	Wayfinding and Branding Committee in place
LW	5	Wayfinding, branding - develop new entry sign and city property markers	GF	Signage	See above
BW	5	Move Forward with St Paul property project	In-House	St Paul Gift	Working on costs associated with this projects which involve asbestos/lead paint survey and possible abatement, ADA restrooms, ADA entry ramp, kitchen changes, and other repairs.
км	5	Devlep an oral history project to support a future "Walking Tour" app for Le More Events to Attract Tourism in Lockhart and Include Way Finding	General Fund/Fundraising	Tourism	Could be part of the Wayfinding and Branding Committee tasks
AGS		More Events to Attract Tourism in Lockhart and Include Way Finding Signage (Hotels and Restaurants). Added events, especially the events that are free to the public do very well for the city as well as for the businesses and tourism. I welcome new events to the city but need to be selective in the events that we do host.	GF	Tourism	Chambers receive HOT funds for tourism and City co-sponsors events that contribute to tourism.
IUAN M		Create a Good Neighbor program (Lockhart Utility Customers can add an additional amount to utility bill to help others)	GF	Utility Customers	Have pursued this in the past. Requires a Board or Committee that is willing to take on the tasks of selecting who and how much help can be provided to customers. Some Cities allocate the funds to existing organization that is willing to take on the project.
BW	6	Access to Municipal Court for Utility Payments	In-House	Utility Customers	Working to this; advertisements and office training needed.
км	1	Free public Wi-Fi on the square as part of the redevelopment on the Norta side (ECONOMIC DEV/DOWNTOWN)	CAPCOG Grant?	Wi-Fi	County Judge had indicated to Mayor that the County could do this.
IUAN M		Free public wifi on the square as part of the redevelopment on the North side	GF	Wifi	See Above

8-55 AMUI/Vance Files/1A Public Works/City Council/Soals and Objectives/FY18-19/CDUI/CII. COMBINED FY18-19 Goan

		Category and Priority Order		
COUNCIL MEMBER	PRIORI TY	GOALS IDENTIFIED BY COUNCIL FOR FY 17-18 (as submitted by Councilmembers)	SUGGESTED FUNDING SOURCE BY COUNCILMEMBER	CATEGORY
			with GF Expiring debt saving	
BH	3	Continue Improving City Cemetery	and/or Cemetery Tax	CEMETERY
Jeff M	2	Refurbish City Hall in the inside (to make more inviting to the public) as well as doing some landscaping outside		CITY BLDGS
BW	3	Spruce up and clean up City properies		CITY BLDGS
BH	4	Improve City Facilities Appearance	General Fund	CITY BLDGS
JC	4	City Facilities		CITY BLDGS
AGS	10	Convention Center		CONVENTION CTR
JC		Crime		CRIME
AGS	4	Police Task Force: Budget extra funds for a Police Task Force, a Narcotics Officer and a Mental		CRIME
		Health Officer to address any drug and gang related problems and mental issues our city is		
		being faced not only on the East side of our city but citywide. Budget for updated training for		
		our police officers. There is alot of training that is free but alot additonal money for		
		registration fees and course material.		
Jeff M	4	Work with Police Department to bring back drug enforcement program	222	
LW	8	Fund for helping utility customers in need	???	CUSTOMER SERV
BW	2	Continue to change angle parking downtown: 200 Blk S Main, 100 Blk N Main, 100 Blk N Commerce, 200 Blk E Market; little time and expense invovled		DOWNTOWN
LW	2	Downtown improvements, bathrooms, electric, pedestrian safety, beautification, wifi, lighting	??	DOWNTOWN
AGS	9	Parking around and surrounding the square. Issues with larger vehicles parked in areas that are narrow and that make it hard to see oncoming traffic		DOWNTOWN
LW	1	Expanding economic development department, budget, office, staff?, marketing	General fund, LEDC	ECCONOMIC DEV
AGS	3	Economic Development: Recurit more businesses especailly retail and continue efforts; contact		ECCONOMIC DEV
		existing and vacant building owners to see if they are willing to work with the City of Lockhart		
		to bring retail businesses and speciality shops, as well as industrial. Purchase buildings and		
		land when on the market for possible new businesses for the city.		
IC	3	Economic Development		ECCONOMIC DEV
AGS	5	Subdivision development to attract more businesses to Lockhart.		ECCONOMIC DEV
JM	5	Set up meetings with developers for more retail space shopping centers along US 183		ECCONOMIC DEV

		LOCKHART CITY COUNCIL FY 17-18 GOALS		
		Category and Priority Order		
COUNCIL	PRIORI		SUGGESTED FUNDING SOURCE	
MEMBER	ТҮ	GOALS IDENTIFIED BY COUNCIL FOR FY 17-18 (as submitted by Councilmembers)	BY COUNCILMEMBER	CATEGORY
		More Events to Attract Tourism in Lockhart and Include Way Finding Signage (Hotels and		
AGS	6	Restaurants)		ECCONOMIC DEV
\GS	1	All Department Heads to Budget Salary Increases for all City Employees.		EMPLOYEES
M	1	City Employee Raises		EMPLOYEES
М		House or fund gym membership/space (weight rm) in Senior Center area (cardio machine) for		EMPLOYEES
		City employees		
<b>AGS</b>	8	Employee: Possible additional Employee Holiday Time Off-Alternating System. Even though		EMPLOYEES
	-	this has been discussed and the reasons for why it cannot be done, I would like to see a time		
		off alternating system, especailly during the holidays.		
3W	1	ENFORCE ordinances that pertain to unsightly properties all over town		ENFORCEMENT
eff M	1	Enforce city ordinance regarding residential property		ENFORCEMENT
eff M	3	Continue to work on City Park improvements		PARKS
М	3	Do inventory of City properties to idenify areas for pocket parks	LEDC funds	PARKS
W	3	Park improvements	General fund	PARKS
вн	5	Parks Improvements	General Fund	PARKS
с	5	Parks		PARKS
AGS		Parks Improvemens: Purchase and update the park equipment to provide safe and fun filled		PARKS
		parks for all to use.		-
W	7	Town branch cleanup and beautification	???	PARKS
M	4	Start process of Funding Sidewalks east of 183 connecting to the US 183 sidewalks		SIDEWALKS
W	6	sidewalk repair and expansion	general fund bond	SIDEWALKS
3H	1	IMPLEMENT SIGNAGE IN LOCKHART	General Fund (LEDC) and/or	SIGNAGE
			Hotel Tax	
W	4	wayfinding, branding	general fund	SIGNAGE
			Beneral rand	
W	5	Entry signs	general fund	SIGNAGE
eff M	6	Signage on Highway 183 and SH130 = directing people to Lockhart		SIGNAGE
3W	4			SR CITIZENS CTR
		Pursue opportunity to move Senior Citizens' Center to St Paul United Church of Christ Property		
С	1	Roads	Grants or impact fees	STREETS/INFRAS
GS	2	Infrastructure: Continue City Infrastructure: Drainage, Street Repairs, Completion of Curbing,	•	STREETS/INFRAS
		Brighter Lighting in Neighborhoods		
зн		Continue improving City Streets	Increase Transportation Fund	STREETS/INFRAS
leff M	5	Continue improving city streets Continue to make improvements and redoing our city streets		STREETS/INFRAS
	5			STREETS/INFRAS

### Lockhart City Council FY 16-17 Goals Revised 3-10-2016, 8:30 pm

ty Council Person	Goals Submitted	City Manager Comments
1 Castillo	Infastructure	Complete 2015 CO projects and need budget of \$250,000 per year fr streets, continue water and sewer main replacements; continue elect distribution maintenance plan-get new substation on line. Replace ba water raw water mains and find additional water for the future.
1 Gonzales-Sanchez	Department Heads to Budget Salary Increases for city employees so that we can keep our current city employees.	Est Cost Per % Increase Annually: Gen Fund (Not Civil Serv) 29,000; Gen Fund Civil Serv \$ 24,000; Other/Utilities: \$ 15,000- Add
1 Hilburn	Improve City Cemetery with GF Expiring debt saving and/or Cemetery Tax	Cemetery Tax up to 5 cents allowed by State Law. Expiring GF debt committed to Police and Fire increased pay rates. (\$132,000)
1 Mendoza	Find ways to use activity center for multi-purpose use. (basketball, volleyball). Funding source: Different companies in town	If approved by Council staff would approach local businesses
1 Michelson	Continue to improve infrastructure (drainage, street repairs) throughout the city	Complete 2015 CO and budget \$250,000 per year for street material
1 Westmoreland	Enforce ordinances that pertain to unsightly properties all over town. Make homeowners/residents (because some may be renters) take pride in their environment. It is an eyesore to drive around town and see overgrown properties, junked cars, and stacks of trash on porches, in yards and driveways. All levels of socio-economic residents in this town have shown evidence of being disrespectful to their environment.	City has no esthetics ordinance currently. The term "unsightly" is subjective and is difficult to prove in court.
1 White	Economic Development-expanding budget to get staff qualified to help Sandra with recruitment, working with LEDC to either build Spec building or invest in more property, Main St program to relieve Sandra of a lot of those duties	Main Street Program would require another person and funding to w with local businesses while Economic Development would conscent on new businesses and new jobs
2 Castillo	Economic Development	Need 12-15,000 sf of retail spaces with reasonable lease per sf and buildings that are 20 to 50,000 sf for industrial and maunufacturing
2 Gonzales-Sanchez	Infrastructure: Continue City Infrastructure: Drainage, Street Repairs, Completion of Curbing, Brighter Lighting in Neighborhoods	Complete 2015 CO projects and need budget of \$250,000 per year is streets, continue water and sewer main replacements; continue elect distribution maintenance plan-get new substation on line. Replace b water raw water mains and find additional water for the future. Most streets that lack curbing will need to be totally reconstructed. Bright LED lights being experimented with since costs have come down.
2 Hilburn	Implement City Signage	Initial required funds up to \$40,000 if City Crew does the work; total could be more than \$70,000
2 Mendoza	New Park equipment. Funding Source: Each Councilmember responsible for a park and finding funding sources	Estimate: \$ 400,000 annually over next 4 years based on input from Parks Board Advisory Board
2 Michelson	Continue to improve ways to attract businesses to Lockhart	Need more 12-15,000 sf of retail spaces with reasonable lease per s and buildings that are 20 to 50,000 sf for industrial and maunufacturi
2 Westmoreland 2 White	Create a policy for the residency of future administrative positions to live within the Lockhart city limits. If an administrator wants to be employed by the City of Lockhart, they need to reside here. Sharing in the daily lives of our citizens seems crucial to making decisions about Lockhart. They are paid by city taxes. Continue street rehab	only the City Manager is required to do so. All non-24 emergency response employees must live within 25 mintues of City Limis Need \$ 250,000 annually minimum for street work materials
3 Castillo	City Facilites	Not sure what this includes; can asses all departments for physical needs
	Economic Development: Recurit more businesses especailly retail and continue efforts ; contact existing and vacant bldg owners to see if they are willing to work with City to bring these small retail businesses, as well as industrial; possibly purchasing two downtown county buildings when on the market for possible new businesses in the downtown area. Stronger platform with LEDC with methods to sell Lockhart and attract businesses.	LEDC could fund another report but the company says our numbers should be good. Costs estimated \$22,500 for updating data and recruitment. Prime softgood companies constantly want to be on Highway 183 in 12-15,000 sf and at a reasonalbe cost per sf plus high

### Lockhart City Council FY 16-17 Goals Revised 3-10-2016, 8:30 pm

rity Council Person	Goals Submitted	City Manager Comments
		Current transportation monthly rate is \$ 4 for residential and others;
		\$260,000 annual which helps fund labor and equipment, but is not
		sufficient for materials. Another \$250,000 for materials is needed
3 Hilburn	Continue improving city streets: Increase Transportation Fund	annually.
	Wi-Fi Free Zones Downtown Square. Funding source City Budget, School District, Downtown	
3 Mendoza	sponsors	Rough estimate is about \$12,000
	Refurbish City Hall	If atrium removed, add more offices estimated at \$45,000 and more
		outside landscaping estimated at \$ 5,000; elevator going in with
3 Michelson		improvements to restrooms and offices
3 Westmoreland 3 White	Approach interested and future businesses cordially. Stringent ordinances (and the way they are approached), scare off some businesses. Let's be friendly in a positive way. Park master plan to consider park bond issue, recreation dept and staff issues Employees Wages	City Mgr respectfully requests names of such businesses. He has me with 18 business representatives over past 15 months that were look at Lockhart but did not come. Except for the non-residential exterior building esthetics ordinance, none of them indicated a problem with t current ordinances or with staff. The main problems were high land prices and the lack of "ready built retail and industrial buildings", and traffic counts were not high enough. Most thought the impact fee schedules were very reasonable compared to other cities. Will contin to work toward friendlier customer service with simplified ordinances. Master Plan estimate: \$ 45,000, recreation dept est at least 60,000 for a recreational professional with another \$30,000 for equipment and materials Est Cost Per % Increase Annually: Gen Fund (Not Civil Serv) 29,000; Gen Fund Civil Serv \$ 24,000; Other/Utilities: \$ 15,000- Add Cost FY 16-17 due to Civil Serv Pay Plan Expansions already
4 Castillo		apprroved: \$ 132,000
4 Gonzales-Sanchez	Police Task Force: Budget extra funds to bring back a much needed Police Task Force to address any drug and gang related problems this city is being faced with especially on the East side of our city. Possibly ask the County to assist with funding.	Initial required funds up to \$40,000 if City Crew does the work; total c could be more than \$70,000
4 Hilburn	Continue working on bringing industry to Lockhart: Continue supporting Ms. Mauldin	LEDC is will have sufficient funding to be more aggressive starting F 17
	Training Start up: Naighborhood Watch Training and Dragram: Dalias Budget	Have tried Neighborhood Watch Program in past but was not sustain
4 Mendoza	Training Start up: Neighborhood Watch Training and Program: Police Budget	because of lack of participation. Willing to try again.
4 Michelson	Improve signage on HWY 183 as well as SH130 = directing people to Lockhart	Possibly use of some of the KTB grant money
	Evaluate and/or change the degree of the angled parking along the 4 blocks off of the square.	
	This would be: Main Street from Market to Prairie Lea Street: Main Street from San Antonio	
	Street to Walnut Street; Commerce Street from Market Street to Prairie Lea Street, and	
	Commerce Street from San Antonio Street to Walnut Street. These parking spaces were made	
	before long vehicles were made! If ther are cars parked on both sides of the streets, only one	
	care can pass through at a time. Then it becomes a one lane street. I have witnessed a	Estimate to black out existing thermoplastic markings, redefine layou
	differenct angled parking arrangement, and it provides more room and is much safer for the	and apply new thermoplastic markings with angle parking =\$ 12,0
4 Westmoreland	drivers and pedestrians.	will probably loose 4 spaces per block. 2 on each side
	Branding and wayfinding—may be included in #1	Initial required funds up to \$40,000 if City Crew does the work; total
4 M/bito		
4 White		could be more than \$70,000
	Parks	Estimate: \$ 400,000 annually over next 4 years based on input from
5 Castillo		Parks Board Advisory Board
		Working with 6 more subdivisons, either new or expanding, and pos
5 Gonzales-Sanchez	Subdivision development to attract more businesses to Lockhart	one more very large one northwest.
5 CUIZAIES-CAIICHEZ	Improve tourism in Lockhart - City Council continue to work with and encourage Chambers of	
	Commerce to be more involved	
		Council can make this directive to Chambers when dividing out HOT
5 Hilburn		funds
	Finding more funding for Retail Market Study. Zip code demographics with reports. Funding	LEDC could fund another report but the company says our numbers
	LEDC	should be good. Costs estimated \$22,500 for updating data and
5 Mendoza		recruitment.

### Lockhart City Council FY 16-17 Goals Revised 3-10-2016, 8:30 pm

riority Council Person	Goals Submitted	City Manager Comments
	Work with LEDC or someone equivalent to build a building to help attract business	Need more 12-15,000 sf of retail spaces with reasonable lease per sf.
		Most softgood retailers want 12-15,000 on Hwy 183 at a reasonable
5 Michelson		price and increased traffic volumes
	Sidewalks to include lighting	Funding required; for example San Jacinto to Jr High estimate is
5 White		\$130,000 just for materials along Maple walkway
	More Events to Attract Tourism in Lockhart and Include Way Finding Signage (Hotels and	Initial required funds up to \$40,000 if City Crew does the work; total co
	Restaurants)	could be more than \$70,000. Chambers could use HOT for more
6 Gonzales-Sanchez		tourism.
	Continue to work on City Park improvements	Estimate: \$ 400,000 annually over next 4 years based on input from
6 Michelson		Parks Board Advisory Board
6 White	Pursue possible ESD-EMS district	Legal issue with participation by County and City of Luling preferable
	Parks Improvemens: Purchase more park equipment to provide safe and fun filled parks for all	Estimate: \$ 400,000 annually over next 4 years based on input from
7 Gonzales-Sanchez	to use.	Parks Board Advisory Board
		Our population hurt in previous discussions, Will pursue again. They
	Start Talks With YMCA Austin again. Seek sponsors funding if necessary	usually want commitment for a minimum number of individuals and
7 Mendoza		families depending on population of not only City but its metro area
	Work on building a civic center/ recreation center	\$ 9 million plus land \$ 2.5 million for about 20,000 sf plus about
		\$240,000 annual maintenance costs and minimum of \$60,000 for
		utilities; estimated revenues offset is about \$60,000; take out recreation
		center and cost go down about 20%. It has been reported that Bastro
		spending over \$500,000 per year to operate its civic center. Revenue
7 Michelson		not covering costs.
7 White	Cemetery maintenance	Cemetery Tax up to 5 cents allowed by State Law
		Elevator and improvements to restrooms planned; better offices for
8 Gonzales-Sanchez	City Hall: Refurbish with Improvements and/or Upgrades	Connie and Sandra planned also.
		\$ 9 million plus land \$ 2.5 million for about 20,000 sf plus about
		\$240,000 annual maintenance costs and minimum of \$60,000 for
		utilities; estimated revenues offset is about \$60,000; take out recreati
		center and cost go down about 20%. It has been reported that Bastro
		spending over \$500,000 per year to operate its civic center. Revenue
9 Gonzales-Sanchez	Convention Center	not covering costs.
		City emlpoyees now have 12 holidays and 1 personal holiday; time o
		granted by seniority with department head responsible for keeping
		sufficient personnel to serve the public needs. Employees also receive
		at least 2 weeks of vacation time. Those employees required to work
10 Gonzales-Sanchez	Employee: Possible additional Employee Holiday Time off-Alternating system	holidays receive their normal pay plus holiday pay.

Description         General Government         Hotel Tax Fund         2016 GO Refunding         Total Hotel Tax Fund P & I         LEDC         2015 Tax & Revenue         100.00%         Total LEDC Fund P & I         2015 Capital Projects Fund         2015 Tax & Revenue	Paid Debt 2018	2019 40,000 40,000 48,044 48,044	2020 40,000 40,000 48,103 48,103	<b>2021</b> 40,000 40,000 48,152	<b>2022</b> 40,000 40,000	<b>2023</b> 40,000 40,000	2024 40,000 40,000	2025 2025 40,000 40,000	<b>2026</b> 40,000	<b>2027</b> 40,000	<b>2028</b> 40,000	2029	2030	2031	2032	2033	2034	2035	<b>TOTAL</b> <b>DEBT</b> 400,000
General Government Hotel Tax Fund 2016 GO Refunding Total Hotel Tax Fund P & I LEDC 2015 Tax & Revenue 100.00% Total LEDC Fund P & I 2015 Capital Projects Fund	6 48,093	40,000 40,000 48,044	40,000 40,000 48,103	40,000	40,000	40,000	40,000	40,000				2029	2030	2031	2032	2033	2034	2035	DEBT
Hotel Tax Fund 2016 GO Refunding Total Hotel Tax Fund P & I LEDC 2015 Tax & Revenue 100.00% Total LEDC Fund P & I 2015 Capital Projects Fund	6 48,093	40,000	40,000	40,000	40,000				40,000	40,000	40,000								400,000
2016 GO Refunding         Total Hotel Tax Fund P & I         LEDC         2015 Tax & Revenue         100.00%         Total LEDC Fund P & I         2015 Capital Projects Fund	6 48,093	40,000	40,000	40,000	40,000				40,000	40,000	40,000								400,000
2016 GO Refunding         Total Hotel Tax Fund P & I         LEDC         2015 Tax & Revenue         100.00%         Total LEDC Fund P & I         2015 Capital Projects Fund	6 48,093	40,000	40,000	40,000	40,000				40,000	40,000	40,000								400,000
LEDC 2015 Tax & Revenue 100.00% Total LEDC Fund P & I 2015 Capital Projects Fund	6 48,093	48,044	48,103			40,000	40,000	40.000											
2015 Tax & Revenue 100.00% Total LEDC Fund P & I 2015 Capital Projects Fund		- ,-	-,	48,152				40,000	40,000	40,000	40,000	-	-	-	-	-	-	-	400,000
Total LEDC Fund P & I 2015 Capital Projects Fund		- ,-	-,	48,152															
2015 Capital Projects Fund	48,093	48,044	48,103		63,645	63,670	63,513	63,543	63,555	63,643	63,687	65,647	65,544	65,575	65,482	65,579	65,538	65,676	1,048,596
				48,152	63,645	63,670	63,513	63,543	63,555	63,643	63,687	65,647	65,544	65,575	65,482	65,579	65,538	65,676	1,048,596
2015 Tax & Revenue		1																	
																			-
Total 2015 Capital Projects Fund	d Fund P & I -	-	-	-	-	-	-	-	-	-	-	-	-	-	-	-	-	-	-
Drainage																			
2015 Tax & Revenue	100,000	100,000	100,000	100,000	100,000	100,000	100,000	100,000	100,000	100,000	100,000	100,000	100,000	100,000	100,000	100,000	100,000	100,000	1,700,000
Total Drainage Fund P & I	100,000	100,000	100,000	100,000	100,000	100,000	100,000	100,000	100,000	100,000	100,000	100,000	100,000	100,000	100,000	100,000	100,000	100,000	- 1,700,000
General Fund																			
2015 Tax & Revenue																			-
Total General Fund P & I	-	-	-	-	-	-	-	-	-	-	-	-	-	-	-	-	-	-	-
Debt Service Fund																			
2006 Tax & Rev CO's 100.00%	6 47,175	50,535	48,690	46,845															146,070
2006-A Tax & Rev CO's 93.00%	6 267,890	267,803	267,332	271,128															- 806,264
2015 Tax & Revenue TRNSF	186,594	186,302	186,653	186,945	279,275	279,421	278,487	278,662	278,735	279,261	279,523	291,203	290,590	290,773	290,222	290,798	290,554	291,374	- 4,548,778
2015 Tax & Revenue 12.00%	6 117,779	117,659	117,803	117,923	155,867	155,927	155,543	155,615	155,645	155,861	155,969	160,769	160,517	160,592	160,365	160,602	160,502	160,831	- 2,567,990
2016 GO Refunding 74.84%	6 171,056	346,930	361,150	353,161	656,899	666,927	661,698	666,974	673,111	670,566	678,350	-	-	-	-	-	-	-	- 5,735,766
Total Debt Service Fund P & I	790,494	969.229	981.628	976.002	1.092.041	1.102.275	1,095,728	1.101.251	1.107.491	1.105.688	1.113.842	451.972	451.107	451.365	450.587	451,400	451.056	452.205	- 13.804.868
					1	1 - 1 -		1 - 1 -	1 - 1 -	1	1 11	- 1-							
Total General Government	938,587	1,157,273	1,169,731	1,164,154	1,295,686	1,305,945	1,299,241	1,304,794	1,311,046	1,309,331	1,317,529	617,619	616,651	616,940	616,069	616,979	616,594	617,881	16,953,464

									Future D	ebt Paymen	ts as of 9/30	/18									
																					TOTAL
Description		Paid Debt	2018	2019	2020	2021	2022	2023	2024	2025	2026	2027	2028	2029	2030	2031	2032	2033	2034	2035	DEBT
Proprietary																					
Electric Fund																					
2013 SIB Loan	30.81%		71,151	71,152	71,151	71,151	71,151	71,151	71,151	71,152	71,151	71,151	71,151	71,151	71,151	71,151	71,151	71,152			1,067,268
Total Electric Fund P 8	1	-	71,151	71,152	71,151	71.151	71.151	71,151	71.151	71,152	71,151	71,151	71,151	71.151	71,151	71.151	71.151	71,152	-	-	- 1,067,268
Water Fund																					
2006A Tax & Rev CO's	7.00%		20,164	20,157	20,122	20,408															60,687
2015 Tax & Revenue	49.60%		486,818	486,322	486,917	487,413	644,248	644,496	642,909	643,207	643,331	644,223	644,670	664,510	663,468	663,778	662,842	663,822	663,406	664,800	10,614,362
2016 GO Refunding	21.81%		49,849	101,103	105,247	102,919	191,435	194,357	192,833	194,371	196,159	195,418	197,686	-	-	-	-	-	-	-	1,671,528
2013 SIB Loan	35.80%		82,676	82,676	82,676	82,676	82,676	82,676	82,676	82,676	82,676	82,676	82,676	82,676	82,676	82,676	82,676	82,676			1,240,140
Total Water Fund P & I		-	639,507	690,258	694,962	693,416	918,359	921,529	918,418	920,254	922,166	922,317	925,032	747,186	746,144	746,454	745,518	746,498	663,406	664,800	13,586,717
Sewer Fund 2015 Tax & Revenue	4.30%		42,204	42,161	42,213	42,256	55,852	55,874	55,736	55,752	55,773	55,850	55,889	57,609	57,518	57,545	57,464	57,549	57,513	57,643	920,197
2016 GO Refunding	3.35%		7,657	15,529	16,166	15,808	29,404	29,853	29,619	29,855	30,130	30,016	30,364	-	-	-	-	-	-	-	256,744
2013 SIB Loan	33.39%		77,102	77,103	77,102	77,102	77,103	77,102	77,102	77,103	77,102	77,102	77,103	77,102	77,102	77,103	77,102	77,102			1,156,537
Total Sewer Fund P &			126,963	134,793	135,481	135,166	162,359	162,829	162,457	162,710	163,005	162,968	163,356	134,711	134,620	134,648	134,566	134,651	57,513	57,643	2,333,478
Total Proprietary Fund	P & I	-	837,621	896,203	901,594	899,733	1,151,869	1,155,510	1,152,026	1,154,116	1,156,323	1,156,436	1,159,539	953,049	951,915	952,253	951,236	952,301	720,919	722,443	16,987,463
Grand Total			1,776,208	2,053,476	2,071,326	2,063,887	2,447,555	2,461,455	2,451,267	2,458,910	2,467,369	2,465,767	2,477,068	1,570,668	1,568,566	1,569,193	1,567,305	1,569,280	1,337,513	1,340,324	33,940,927

14.124,839.000       TOTAL PROJECT COST         \$2,968,024.00       1       DRANING IMPROVEMENTS CONTRACT         1       1. Merginter (Mchina Street & Richland)         Drive       Surveying Proposal       17 days       Sur 13/23/15       Tue 4/21/15         Surveying Proposal       120 days       Wed 4/22/15       Mon 3/23/15       Tue 4/21/15         Bid Ad/NTP       60 days       Wed 4/22/15       Mon 7/20/15       Sur 9/19/15         S1.999,200.00       2       DRAINAGE IMPROVEMENTS CONTRACT       Surveying Proposal       17 days       Surveying Proposal       10 days         S1.999,200.00       2       DRAINAGE IMPROVEMENTS CONTRACT       Surveying Proposal       17 days       Surveying Proposal       17 days         Surveying Proposal       17 days       Surveying Proposal       17 days       Surveying Proposal       17 days         Surveying Proposal       17 days       Surveying Proposal       17 days       Surveying Proposal       17 days         Surveying Proposal       12 days       Mon 3/23/15       Sun 3/2/15       Sun 3/2/15       Sun 3/2/15         Saya4,038.00       3       DRAINAGE IMPROVEMENTS CONTRACT       Surveying Proposal       15 days       Sun 13/2/15       Sun 3/2/15         Saya4,038.00       3							City of Lockhart 2015 BOND PROGRAM		
31,224,3830.00         TOTAL PROJECT COST           \$2,068,024.00         1         DRANING IMPROVEMENTS CONTRACT 1. Messauling/Wichits Street & Richland Drive           Surveying Proposal         17 days         Fri 3/6/15         Sun 3/22/15           Surveying Proposal         10 days         Mon 3/23/15         Tue 4/21/15           Engineering Design         90 days         Wed 4/22/15         Mon 7/20/15           Bid Ad/NTP         60 days         Tue 7/21/15         Firi 9/18/15           Construction         130 days         Sat 9/19/15         Wed 3/16/16           Surveying Proposal         17 days         Fri 3/6/15         Sun 3/2/15           Surveying Proposal         17 days         Fri 3/6/15         Sun 3/2/15           Surveying Proposal         17 days         Fri 3/6/15         Sun 3/2/15           Surveying Proposal         17 days         Surveying Proposal         17 days           Surveying Proposal         120 days         Mon 9/22/15         Mon 9/21/15           Bid Ad/NTP         50 days         Sun 8/2/15         Sun 8/2/15           Surveying Proposal         15 days         Sun 8/2/15         Sun 3/2/15           Surveying Proposal         15 days         Sun 11/2/15         Sun 11/2/15           Surveyi		Notes	Task Name	Duration	Start	Finish		2016	2017
S2,068,024.00         1         DRAINING IMPROVEMENTS CONTRACT 1 - Mesquite//Wichits Street & Richland Drive         Surveying Proposal         17 days         Fri 3/6/15         Sun 3/22/15           Surveying Proposal         120 days         Wed 4/22/15         Wed 8/49/15         Wed 8/49/15           Surveying Proposal         120 days         Wed 4/22/15         Wed 8/49/15         Wed 8/49/15           Surveying Proposal         120 days         Wed 4/22/15         Wed 8/49/15         Wed 8/49/16           Surveying Proposal         17 days         Fri 3/6/15         Sun 3/22/15         Wed 3/45/16           Surveying Proposal         17 days         Surveying Proposal         17 days         Surveying Proposal         17 days           Surveying Proposal         17 days         Sun 3/22/15         Sun 3/22/15         Sun 3/22/15           Surveying Proposal         17 days         Sun 5/2/15         Wed 3/45/16           Surveying Proposal         120 days         Mon 5/25/15         Wed 3/45/16           Surveying Proposal         120 days         Sun 8/21/15         Sun 8/15/15           Surveying Proposal         15 days         Sun 8/15/15         Sun 8/15/15           Surveying Proposal         15 days         Sun 11/11/15         Sun 11/21/15           Surveyin		-					FebMarAprMayJun Jul AugSepOctNov	DecJan FebMarAprMayJun Jul AugSepOct	NovDecJanFebMarAprMayJun Jul AugSepOctNovDec
1 - Mesquite/Wichits Street & Richland Drive         Surveying Proposal         17 days         Fri 3/6/15         Sun 3/22/15           Surveying Proposal         120 days         Med 3/22/15         Tue 4/21/15         Wed 4/22/15         Wed 4/22/15           Bid Ad/NTP         50 days         Wed 4/22/15         Wed 4/22/15         Wed 4/22/15         Wed 3/25/16           S1,999,200.00         2         DRAINAGE IMPROVEMENTS CONTRACT 2 - Century Oak/Market Street, & Adv/Comal Streets         Surveying Proposal         17 days         Fri 3/6/15         Sun 3/22/15           Surveying Proposal         17 days         Fri 3/6/15         Sun 3/22/15         Wed 3/25/15         Wed 3/25/15           Surveying Proposal         17 days         Fri 3/6/15         Sun 3/22/15         Wed 3/25/15           Surveying Proposal         150 days         Sat 9/19/15         Wed 3/25/15         Wed 3/25/15           Bid Ad/NTP         50 days         Sur 8/2/15         Sun 8/2/15         Wed 9/20/15           Surveying Proposal         15 days         Sun 8/2/15         Sun 8/2/15         Wed 9/20/15           Surveying Proposal         15 days         Sun 11/21/15         Sun 11/21/15         Sun 11/21/15           Surveying Proposal         15 days         Sun 11/21/15         Sun 11/21/15         Sun 11/21/1	4,890.00		TOTAL PROJECT COST						
Survey         30 days         Mon 3/23/15         Tue 4/21/15           Acquisition         120 days         Wed 4/22/15         Wed 8/19/15           Bid Ad/NTP         60 days         Wed 4/22/15         Mon 7/20/15           S1,999,200.00         2         DRAINAGE IMPROVEMENTS CONTRACT 2-Century Obsig/Market Street, & Acquisition         180 days         Sat 9/19/15         Wed 3/16/16           Surveying Proposal         17 days         Fri 3/6/15         Sun 3/22/15         Mon 7/20/15           Surveying Proposal         17 days         Sat 9/19/15         Sun 5/24/15         Mon 7/22/15           Surveying Proposal         120 days         Mon 5/25/15         Sun 5/24/15         Mon 9/21/15           Surveying Proposal         120 days         Mon 5/25/15         Mon 9/21/15         Mon 9/21/15           Surveying Proposal         15 days         Sun 8/2/15         Sun 8/21/15         Mon 3/28/16           Surveying Proposal         15 days         Sun 8/21/15         Mon 3/28/16         Sat 5/28/16         Sat 5/27/17           Surveying Proposal         15 days         Sun 11/15/15         Sun 11/21/15         Mon 3/22/16           Surveying Proposal         15 days         Sun 11/15/15         Sun 11/15/15         Sun 11/15/15           Surveying Proposal<	68,024.00	1	1 - Mesquite/Wichita Street & Richland						
Acquisition       120 days       Wed 4/22/15       Wed 8/19/15         Engineering Design       90 days       Wed 4/22/15       Mon 7/20/15         S1,99,200.00       2       DRAINAGE IMPROVEMENTS CONTRACT       Sure 7/21/15       Fri 9/18/15         S1,99,200.00       2       DRAINAGE IMPROVEMENTS CONTRACT       Sure 7/21/15       Sure 7/21/15       Sure 7/21/15         Survey       30 days       Sat 4/25/15       Sun 5/24/15       Sun 5/24/15         Survey       30 days       Sat 4/25/15       Sun 5/24/15         Bid Ad/NTP       60 days       Mon 5/25/15       Mon 9/21/15         Bid Ad/NTP       60 days       Sat 11/21/15       Wed 3/28/16         Construction       180 days       Sat 11/21/15       Wed 9/30/15         Bid Ad/NTP       60 days       Thu 9/21/15       Mon 8/28/16         Surveying Proposal       15 days       Sun 8/21/15       Sun 8/16/15         Surveying Proposal       15 days       Sun 8/21/15       Sun 3/22/16         Surveying Proposal       15 days       Sun 11/15/15       Sun 11/15/15         Surveying Proposal       15 days       Sun 11/15/15       Sun 11/15/15         Surveying Proposal       15 days       Sun 11/15/15       Sun 11/15/15			Surveying Proposal	17 days	Fri 3/6/15	Sun 3/22/15			
Acquisition       120 days       Wed 4/22/15       Wed 8/19/15         Bid Ad/NTP       60 days       Tue 7/21/15       Mon 7/20/15         S1,99,200.00       2       DRAINAGE IMPROVEMENTS CONTRACT       Survey			Survey	30 days	Mon 3/23/15	Tue 4/21/15	-		
Engineering Design       90 days       Wed 4/22/15       Mon 7/20/15         Bid Ad/NTP       60 days       Tue 7/21/15       Fr! 9/18/15         S1,999,200.00       2       DRAINAGE IMPROVEMENTS CONTRACT       Wed 4/22/15       Wed 3/16/16         S1,999,200.00       2       DRAINAGE IMPROVEMENTS CONTRACT       Wed 4/22/15       Sun 3/22/15         Surveying Proposal       17 days       Fri 3/6/15       Sun 3/22/15         Surveying Proposal       15 days       Mon 5/25/15       Mon 5/24/15         Bid Ad/NTP       60 days       Sat 4/27/15       Sun 5/24/15         Bid Ad/NTP       60 days       Tue 9/22/15       Fri 11/20/15         Bid Ad/NTP       60 days       Tue 9/22/15       Fri 11/20/15         Say394,038.00       3       DRAINAGE IMPROVEMENTS CONTRACT       Surveying Proposal       15 days         Surveying Proposal       15 days       Sun 8/2/15       Mon 3/28/16       Sat 5/27/17          Say34,038.00       4       DRAINAGE IMPROVEMENTS CONTRACT       Surveying Proposal       15 days       Sun 8/2/15       Mon 3/28/16         Say34,038.00       4       DRAINAGE IMPROVEMENTS CONTRACT       Surveying Proposal       15 days       Sur 11/21/15       Mon 3/28/16         Say34,030.00       4<			Acquisition	120 days	Wed 4/22/15		a contract of the second se		
Bid Ad/NTP Construction         60 days 180 days         Tue 7/21/15 Sut 9/19/15         Fri 9/18/15 Wed 3/16/16           51,999,200.00         2         DRAINAGE IMPROVEMENTS CONTRACT 2 - Century Osks/Market Street, & Ash/Comal Streets         Survey         30 days         Sat 4/25/15         Sun 3/22/15           Survey         30 days         Sat 4/25/15         Sun 5/24/15         Sun 5/24/15           Acquisition         150 days         Mon 5/25/15         Fri 11/20/15           Bid Ad/NTP         60 days         Tue 9/22/15         Fri 11/20/15           Surveying Proposal         120 days         Sun 8/21/15         Wed 5/18/16           Surveying Proposal         15 days         Sun 8/17/15         Wed 9/30/15           Surveying Proposal         15 days         Sun 8/17/15         Wed 9/30/15           Surveying Proposal         15 days         Sun 8/17/15         Wed 9/30/15           Surveying Proposal         15 days         Sun 11/11/15         Sun 11/12/16           Surveying Proposal         15 days         Sun 11/12/15         Sun 11/12/16           Surveying Proposal         15 days         Sun 11/12/15         Sun 11/12/15           Saza,400.00         4         DRAINAGE IMPROVEMENTS CONTRACT 4 - Medina & USI38 Project         Sun 11/12/15         Sun 11/22/15 <td></td> <td></td> <td>Engineering Design</td> <td>90 days</td> <td></td> <td></td> <td></td> <td></td> <td></td>			Engineering Design	90 days					
Construction         180 days         Sat 9/19/15         Wed 3/16/16           S1,99,200.00         2         DRAINAGE IMPROVEMENTS CONTRACT 2 - Century Oaks/Market Street, & Ash/Comal Streets         Fri 3/6/15         Sun 3/22/15           Survey         30 days         Sat 4/25/15         Sun 5/24/15           Acquisition         150 days         Mon 5/25/15         Wed 10/21/15           Bid Ad/NTP         60 days         Tue 9/22/15         Fri 11/20/15           Sarveying Proposal         15 days         Sun 8/21/15         Wed 5/18/16           S3,394,038.00         3         DRAINAGE IMPROVEMENTS CONTRACT 3 - Downtown Improvements Project         Sun 8/21/15         Wed 5/18/16           Sarveying Proposal         15 days         Sun 8/21/15         Sun 8/16/15           Sarveying Proposal         15 days         Sun 8/16/15         Mon 3/28/16           Bid Ad/NTP         60 days         Tue 3/29/16         Fri 5/27/16           Sarveying Proposal         15 days         Sun 11/15/15         Sun 11/15/15           Surveying Proposal         15 days         Sun 11/15/15         Sun 11/15/15           Surveying Proposal         15 days         Sun 11/15/15         Sun 11/15/15           Surveying Proposal         15 days         Sun 11/12/15         Sun 11/21/1			Bid Ad/NTP				P COMPACT AND A		
\$1,999,200.00       2       DRAINAGE IMPROVEMENTS CONTRACT 2 - Century Oaks/Market Street, & ARI/Comal Street, & ARI/Comal Street, & ARI/Comal Street, & Acquisition       17 days       Fri 3/6/15       Sun 3/22/15         Survey ing Proposal       17 days       Sat 4/25/15       Sun 5/24/15         Survey ing Proposal       150 days       Mon 5/25/15       Wed 10/21/15         Bid Ad/NTP       60 days       Tue 9/22/15       Fri 11/20/15         Construction       180 days       Sat 11/21/15       Wed 5/18/16         Surveying Proposal       15 days       Mon 8/17/15       Wed 9/30/15         Bid Ad/NTP       60 days       Tue 3/29/16       Fri 5/27/16         Surveying Proposal       15 days       Sun 8/2/15       Mon 3/28/16         Surveying Proposal       15 days       Sun 8/2/15       Mon 3/28/16         Surveying Proposal       15 days       Sun 11/1/15       Sun 11/15/15         Surveying Proposal       15 days       Sun 11/12/15       Sut 11/22/15         Surveying Proposal       15 days       Sun 11/12/15       Sut 11/22/15         Surveying Proposal       15 days       Sut 11/22/15       Sut 12/21/16         Survey       7 days       Mon 11/23/15       Sut 12/21/16         Survey       7 days       Mon 11/23			Construction						
Survey         30 days         Sat 4/25/15         Sun 5/24/15           Acquisition         150 days         Mon 5/25/15         Wed 10/21/15           Engineering Design         120 days         Mon 5/25/15         Mon 9/21/15           Bid Ad/NTP         60 days         Tue 9/22/15         Fri 11/20/15           Sa,394,038.00         3         DRAINAGE IMPROVEMENTS CONTRACT         Survey/ing Proposal         15 days         Sut 11/21/15         Wed 5/18/16           Survey         45 days         Mon 8/17/15         Wed 9/30/15         Engineering Design         180 days         Tue 3/29/16         Fri 5/27/16           Survey         45 days         Mon 8/17/15         Wed 9/30/15         Mon 3/28/16         Sat 5/27/17           S323,400.00         4         DRAINAGE IMPROVEMENTS CONTRACT         4- Medina & US183 Project         Survey         7 days         Mon 11/25/15         Sun 11/15/15           Surveying Proposal         15 days         Sun 11/23/15         Sun 11/22/16         Sun 11/22/15         Sur 11/22/16           Surveying Proposal         15 days         Sun 11/23/15         Sun 11/22/16         Mon 3/21/16           Survey         7 days         Mon 11/23/15         Sun 11/22/16         Sun 6/19/16           S1,764,0000.00         5 </td <td>99,200.00</td> <td>2</td> <td>2 - Century Oaks/Market Street, &amp;</td> <td></td> <td></td> <td></td> <td></td> <td></td> <td></td>	99,200.00	2	2 - Century Oaks/Market Street, &						
Acquisition       150 days       Mon 5/25/15       Wed 10/21/15         Engineering Design       120 days       Mon 5/25/15       Mon 9/21/15         Bid Ad/NTP       60 days       Tue 9/22/15       Fri 11/20/15         S3,394,038.00       3       DRAINAGE IMPROVEMENTS CONTRACT 3 - Downtown Improvements Project       Sun 8/16/15         Survey       3       DRAINAGE IMPROVEMENTS CONTRACT 3 - Downtown Improvements Project       Sun 8/2/15       Sun 8/16/15         Survey       45 days       Mon 3/27/15       Wed 9/30/15         Engineering Design       180 days       Thu 10/1/15       Mon 3/28/16         Bid Ad/NTP       60 days       Tue 3/29/16       Fri 5/27/16         S323,400.00       4       DRAINAGE IMPROVEMENTS CONTRACT 4 - Medina & US183 Project       Sun 11/15/15       Sun 11/15/15         Survey       7 days       Mon 11/23/15       Sat 2/20/16       Fri 5/27/16         Sid Ad/NTP       60 days       Mon 11/23/15       Sat 2/20/16       Fri 1/22/15         Acquisition       90 days       Mon 11/23/15       Sat 2/20/16       Fri 1/22/16         Sid Ad/NTP       60 days       Fri 1/22/16       Mon 3/21/16       Fri 2/216         Survey/ing Proposal       15 days       Sat 1/16/16       Sun 1/31/16      <			Surveying Proposal	17 days	Fri 3/6/15	Sun 3/22/15			
Engineering Design Bid Ad/NTP         120 days 60 days         Mon 5/25/15 Tue 9/22/15         Mon 9/21/15 Fri 11/20/15           \$3,394,038.00         3         DRAINAGE IMPROVEMENTS CONTRACT 3 - Downtown Improvements Project         Sat 11/21/15         Wed 5/18/16           \$3,394,038.00         3         DRAINAGE IMPROVEMENTS CONTRACT 3 - Downtown Improvements Project         Survey 45 days         Sun 8/2/15         Sun 8/16/15           Survey         45 days         Mon 9/21/15         Wed 9/30/15         Engineering Design         180 days           Bid Ad/NTP         60 days         Tue 3/29/16         Fri 5/27/16         Sat 5/27/17           \$323,400.00         4         DRAINAGE IMPROVEMENTS CONTRACT 4 - Medina & USI38 Project         Sun 11/15/15         Sun 11/15/15           Surveying Proposal         15 days         Sun 11/12/15         Sun 11/12/15         Sun 11/12/15           Surveying Proposal         15 days         Sun 11/12/15         Sun 11/12/15         Sun 11/12/15           Surveying Proposal         15 days         Mon 11/23/15         Thu 1/21/16         Sun 6/19/16           Surveying Proposal         15 days         Sun 11/12/15         Sun 6/19/16         Sun 6/19/16           51,764,000.00         5         FM 2001 ELEVATED TANK PROJECT         Survey ing Proposal         15 days         Sun 1/			Survey	30 days	Sat 4/25/15	Sun 5/24/15	annua-		
Bid Ad/NTP Construction60 days 180 daysTue 9/22/15 Sat 11/21/15Fri 11/20/15 Wed 5/18/16\$3,394,038.003DRAINAGE IMPROVEMENTS CONTRACT 3 - Downtown Improvements ProjectSurveying Proposal Engineering Design15 days 180 daysSun 8/2/15 Mon 8/17/15Sun 8/16/15 Wed 9/30/15 Mon 3/28/16 Fri 5/27/16 Sat 5/28/16\$323,400.004DRAINAGE IMPROVEMENTS CONTRACT 4 - Medina & US183 ProjectSun 10/1/15 Sourcey 6 daysMon 3/28/16 Fri 5/27/16 Sat 5/28/16\$323,400.004DRAINAGE IMPROVEMENTS CONTRACT 4 - Medina & US183 ProjectSun 11/1/15 Sun 11/15/15 Survey 7 days Mon 11/23/15Sun 11/15/15 Sun 11/22/15 Sat 5/20/16\$10 Ad/NTP Engineering Design15 days 9 daysSun 11/23/15 Thu 12/21/16 Survey Mon 3/21/16 Sun 5/11/22/16Sun 11/21/16 Sun 5/11/22/16 Sun 6/19/16\$1,764,000.005FM 2001 ELEVATED TANK PROJECT Surreying Proposal Survey 15 daysSat 1/2/16 Sun 1/37/16 Sun 1/37/16 Sun 1/37/16Sat 1/2/16 Sun 1/37/16 Sun 1/37/16\$1,764,000.005FM 2001 ELEVATED TANK PROJECTSat 1/2/16 Survey 15 daysSat 1/2/16 Sun 1/37/16 Sun 1/37/16			Acquisition	150 days	Mon 5/25/15	Wed 10/21/15			
Bid Ad/NTP Construction60 days 180 daysTue 9/22/15 Sat 11/21/15Fri 11/20/15 Wed 5/18/16\$3,394,038.003DRAINAGE IMPROVEMENTS CONTRACT 3 - Downtown Improvements ProjectSurveying Proposal Engineering Design15 days 80 daysSun 8/2/15 Mon 3/17/15Sun 8/15/15 Wed 9/30/15 Mon 3/28/16 Fri 5/27/16 Sat 5/28/16\$323,400.004DRAINAGE IMPROVEMENTS CONTRACT 4 - Medina & US183 ProjectSun 10/1/15 80 days Sat 5/28/16Sun 11/21/15 Sun 11/15/15 Sun 11/15/15 Sun 11/15/15 Surveying Proposal Surveying Proposal 15 daysSun 11/1/15 Sun 11/15/15 Sun 11/15/15 Surveying Proposal 90 daysSun 11/1/15 Mon 3/28/16 Fri 5/27/16\$323,400.004DRAINAGE IMPROVEMENTS CONTRACT 4 - Medina & US183 ProjectSun 11/1/15 Sun 11/15/15 Surveying Proposal 90 daysSun 11/15/15 Mon 11/23/15 Mon 11/23/15\$1,764,000.005FM 2001 ELEVATED TANK PROJECT Surreying Proposal Construction 90 daysTue 3/22/16 Mon 3/21/16 Sun 1/17/16Sun 1/31/16 Sun 1/31/16 Sun 1/31/16\$1,764,000.005FM 2001 ELEVATED TANK PROJECT Acquisition15 days 90 daysSat 1/2/16 Mon 3/21/16\$1,764,000.005FM 2001 ELEVATED TANK PROJECT Acquisition15 days 90 daysSat 1/2/16 Mon 5/30/16			Engineering Design	120 days	Mon 5/25/15		ALTER OF THE OWNER.		
Construction180 daysSat 11/21/15Wed 5/18/16\$3,394,038.003DRAINAGE IMPROVEMENTS CONTRACT 3 - Downtown Improvements ProjectSun 8/2/15Sun 8/16/15Survey45 daysSun 8/2/15Sun 8/16/15Survey45 daysMon 8/17/15Wed 9/30/15Engineering Design180 daysThu 10/1/15Mon 3/28/16Bid Ad/NTP60 daysTue 3/29/16Fri 5/27/16Construction365 daysSat 5/28/16Sat 5/27/17\$323,400.004DRAINAGE IMPROVEMENTS CONTRACT 4 - Medina & US183 ProjectSun 11/1/15Sun 11/15/15Surveying Proposal15 daysSun 11/1/15Sun 11/12/15Surveying Proposal15 daysSun 11/23/15Sat 2/20/16Engineering Design60 daysMon 11/23/15Thu 1/21/16Bid Ad/NTP60 daysMon 11/23/15Thu 1/21/16Surveying Proposal15 daysSun 11/12/15Sat 5/20/16Engineering Design60 daysMon 11/23/15Thu 1/21/16Bid Ad/NTP60 daysFri 1/22/16Mon 3/21/16Construction90 daysTue 3/22/16Sat 1/16/16S1,764,000.005FM 2001 ELEVATED TANK PROJECTSat 1/2/16Sat 1/2/16Surveying Proposal15 daysSun 1/17/16Sun 1/31/16Survey15 daysSun 1/17/16Sun 1/31/16Survey15 daysSun 1/17/16Mon 5/30/16			Bid Ad/NTP						
\$3,394,038.00       3       DRAINAGE IMPROVEMENTS CONTRACT         3 - Downtown Improvements Project         Surveying Proposal       15 days       Sun 8/2/15       Sun 8/16/15         Survey       45 days       Mon 8/17/15       Wed 9/30/15         Engineering Design       180 days       Thu 10/1/15       Mon 3/28/16         Bid Ad/NTP       60 days       Tue 3/29/16       Fri 5/27/16         Construction       365 days       Sat 5/28/16       Sat 5/27/17         \$323,400.00       4       DRAINAGE IMPROVEMENTS CONTRACT       4 - Medina & US183 Project         Surveying Proposal       15 days       Sun 11/1/15       Sun 11/15/15         Surveying Proposal       15 days       Mon 11/23/15       Sut 2/20/16         Engineering Design       60 days       Mon 11/23/15       St 2/20/16         Engineering Design       60 days       Mon 11/23/15       St 2/20/16         Bid Ad/NTP       60 days       Mon 11/23/15       Sun 3/21/16         Construction       90 days       Tue 3/22/16       Sun 6/19/16         \$1,764,000.00       5       FM 2001 ELEVATED TANK PROJECT       Sat 1/2/16       Sat 1/16/16         Survey       15 days       Sun 1/17/16       Sun 1/31/16       Acquisition       12			Construction				l l		
Survey         45 days         Mon 8/17/15         Wed 9/30/15           Engineering Design         180 days         Thu 10/1/15         Mon 3/28/16           Bid Ad/NTP         60 days         Tue 3/29/16         Fri 5/27/16           Construction         365 days         Sat 5/28/16         Sat 5/27/17           \$323,400.00         4         DRAINAGE IMPROVEMENTS CONTRACT 4 - Medina & US183 Project         Sun 11/1/15         Sun 11/15/15           Surveying Proposal         15 days         Sun 11/15/15         Sun 11/22/15           Acquisition         90 days         Mon 3/21/16         Sat 5/20/16           Engineering Design         60 days         Fri 1/22/15         Mon 3/21/16           Bid Ad/NTP         60 days         Fri 1/22/16         Mon 3/21/16           Construction         90 days         Tue 3/22/16         Sun 6/19/16           \$1,764,000.00         5         FM 2001 ELEVATED TANK PROJECT         Sat 1/2/16         Sat 1/2/16           Survey         15 days         Sun 1/17/16         Sun 1/31/16         Acquisition         120 days         Mon 5/30/16	394,038.00	3		π	1				
Engineering Design       180 days       Thu 10/1/15       Mon 3/28/16         Bid Ad/NTP       60 days       Tue 3/29/16       Fri 5/27/16         Construction       365 days       Sat 5/28/16       Sat 5/27/17         \$323,400.00       4       DRAINAGE IMPROVEMENTS CONTRACT 4 - Medina & USIB3 Project       Sun 11/1/15       Sun 11/15/15         Surveying Proposal       15 days       Sun 11/15/15       Sun 11/22/15         Acquisition       90 days       Mon 11/23/15       Sat 2/20/16         Engineering Design       60 days       Fri 1/22/16       Mon 3/21/16         Bid Ad/NTP       60 days       Fri 1/22/15       Sun 11/21/16         Bid Ad/NTP       60 days       Fri 1/22/16       Mon 3/21/16         Construction       90 days       Tue 3/22/16       Sun 6/19/16         \$1,764,000.00       5       FM 2001 ELEVATED TANK PROJECT       Sat 1/2/16       Sat 1/2/16         Survey       15 days       Sun 1/17/16       Sun 1/31/16       Acquisition       120 days         Acquisition       120 days       Mon 2/1/16       Mon 5/30/16       1			Surveying Proposal	15 days	Sun 8/2/15	Sun 8/16/15	(102-) 		
Bid Ad/NTP         60 days         Tue 3/29/16         Fri S/27/16           Construction         365 days         Sat 5/28/16         Sat 5/27/17           \$323,400.00         4         DRAINAGE IMPROVEMENTS CONTRACT 4 - Medina & US183 Project         Sun 11/1/15         Sun 11/15/15           Surveying Proposal         15 days         Sun 11/15         Sun 11/22/15           Survey         7 days         Mon 11/16/15         Sun 11/22/15           Acquisition         90 days         Mon 11/23/15         Sat 2/20/16           Engineering Design         60 days         Mon 11/23/15         Thu 1/21/16           Bid Ad/NTP         60 days         Fri 1/22/16         Mon 3/21/16           Construction         90 days         Tue 3/22/16         Sun 6/19/16           \$1,764,000.00         5         FM 2001 ELEVATED TANK PROJECT         Sat 1/2/16         Sat 1/2/16           Surveying Proposal         15 days         Sat 1/2/16         Sat 1/16/16         Surveying Proposal         15 days         Sun 1/31/16           Acquisition         120 days         Mon 2/1/16         Mon 5/30/16         Imen 5/30/16         Imen 5/30/16         Imen 5/30/16			Survey	45 days	Mon 8/17/15	Wed 9/30/15	Dimension .		
Construction365 daysSat 5/28/16Sat 5/27/17\$323,400.004DRAINAGE IMPROVEMENTS CONTRACT 4 - Medina & US183 ProjectSun 11/1/15Sun 11/15/15Surveying Proposal15 daysSun 11/1/15Sun 11/15/15Survey7 daysMon 11/16/15Sun 11/22/15Acquisition90 daysMon 11/23/15Thu 1/21/16Bid Ad/NTP60 daysFri 1/22/16Mon 3/21/16Construction90 daysTue 3/22/16Sun 6/19/16\$1,764,000.005FM 2001 ELEVATED TANK PROJECTSat 1/2/16Survey15 daysSat 1/2/16Sat 1/16/16Survey15 daysSun 1/17/16Sun 1/31/16Acquisition120 daysMon 2/1/16Mon 5/30/16			Engineering Design	180 days	Thu 10/1/15	Mon 3/28/16	-		
Construction365 daysSat 5/28/16Sat 5/27/17\$323,400.004DRAINAGE IMPROVEMENTS CONTRACT 4 - Medina & USIB3 ProjectSun 11/1/15Sun 11/15/15Surveying Proposal15 daysSun 11/1/15Sun 11/15/15Survey7 daysMon 11/16/15Sun 11/22/15Acquisition90 daysMon 11/23/15Sat 2/20/16Bid Ad/NTP60 daysMon 11/22/15Mon 3/21/16Construction90 daysTue 3/22/16Sun 6/9/16\$1,764,000.005FM 2001 ELEVATED TANK PROJECTSat 1/2/16Survey15 daysSat 1/2/16Sat 1/16/16Survey15 daysSun 1/17/16Sun 1/31/16Acquisition120 daysMon 2/1/16Mon 5/30/16			Bid Ad/NTP	60 days	Tue 3/29/16	Fri 5/27/16		Manual Action of the Action of	
\$323,400.00       4       DRAINAGE IMPROVEMENTS CONTRACT         4 - Medina & US183 Project       Surveying Proposal       15 days       Sun 11/15       Sun 11/15/15         Survey       7 days       Mon 11/16/15       Sun 11/22/15         Acquisition       90 days       Mon 11/23/15       Sat 2/20/16         Engineering Design       60 days       Mon 11/22/15       Thu 1/21/16         Bid Ad/NTP       60 days       Fri 1/22/16       Mon 3/21/16         Construction       90 days       Tue 3/22/16       Sun 6/19/16         \$1,764,000.00       5       FM 2001 ELEVATED TANK PROJECT       Surevying Proposal       15 days       Sat 1/2/16         Survey       15 days       Sun 1/17/16       Sun 1/31/16       Acquisition       120 days       Mon 5/30/16			Construction	365 days	Sat 5/28/16				Winner Charles and the Annual State of the State of the State of the
Survey         7 days         Mon 11/16/15         Sun 11/22/15           Acquisition         90 days         Mon 11/23/15         Sat 2/20/16           Engineering Design         60 days         Mon 11/23/15         Thu 1/21/16           Bid Ad/NTP         60 days         Fri 1/22/16         Mon 3/21/16           Construction         90 days         Tue 3/22/16         Sun 6/19/16           \$1,764,000.00         5         FM 2001 ELEVATED TANK PROJECT         Sat 1/2/16         Sat 1/16/16           Surveying Proposal         15 days         Sat 1/2/16         Sat 1/16/16         Surveying 15 days         Sun 1/31/16           Acquisition         120 days         Mon 2/1/16         Mon 5/30/16         Image: Sat 1/2/16	323,400.00	4	4 - Medina & US183 Project	π					
Acquisition         90 days         Mon 11/23/15         Sat 2/20/16           Engineering Design         60 days         Mon 11/23/15         Thu 1/21/16           Bid Ad/NTP         60 days         Fri 1/22/16         Mon 3/21/16           Construction         90 days         Tue 3/22/16         Sun 6/19/16           \$1,764,000.00         5         FM 2001 ELEVATED TANK PROJECT         Sat 1/2/16         Sat 1/2/16           Surveying Proposal         15 days         Sat 1/2/16         Sat 1/16/16         Surveying 15 days         Sun 1/31/16           Acquisition         120 days         Mon 2/1/16         Mon 5/30/16         Image: Sat 1/2/16         Sat 1/2/16							1007		
Engineering Design         60 days         Mon 11/23/15         Thu 1/21/16           Bid Ad/NTP         60 days         Fri 1/22/16         Mon 3/21/16           Construction         90 days         Tue 3/22/16         Sun 6/19/16           \$1,764,000.00         5         FM 2001 ELEVATED TANK PROJECT         Surevying Proposal         15 days         Sat 1/2/16         Sat 1/16/16           Survey         15 days         Sun 1/17/16         Sun 1/31/16         Acquisition         120 days         Mon 5/20/16					Mon 11/16/15	Sun 11/22/15	t,		
Bid Ad/NTP         60 days         Fri 1/22/16         Mon 3/21/16           Construction         90 days         Tue 3/22/16         Sun 6/19/16           \$1,764,000.00         5         FM 2001 ELEVATED TANK PROJECT         Surevying Proposal         15 days         Sat 1/2/16         Sat 1/16/16           Survey         15 days         Sun 1/17/16         Sun 1/31/16         Acquisition         120 days         Mon 5/30/16			Acquisition	90 days	Mon 11/23/15	Sat 2/20/16	_ <u>*</u>		
Construction         90 days         Tue 3/22/16         Sun 6/19/16           \$1,764,000.00         5         FM 2001 ELEVATED TANK PROJECT         Surevying Proposal         15 days         Sat 1/2/16         Sat 1/16/16           Survey         15 days         Sun 1/17/16         Sun 1/31/16         Acquisition         120 days         Mon 2/1/16         Mon 5/30/16         Image: Construction of the second seco			Engineering Design	60 days	Mon 11/23/15	Thu 1/21/16	*		
\$1,764,000.00         5         FM 2001 ELEVATED TANK PROJECT         Sat 1/2/16         Sat 1/16/16           Survey         15 days         Sat 1/2/16         Sat 1/16/16           Survey         15 days         Sun 1/17/16         Sun 1/31/16           Acquisition         120 days         Mon 2/1/16         Mon 5/30/16			Bid Ad/NTP	60 days	Fri 1/22/16	Mon 3/21/16		The second se	
Surveying Proposal         15 days         Sat 1/2/16         Sat 1/16/16           Survey         15 days         Sun 1/17/16         Sun 1/31/16           Acquisition         120 days         Mon 2/1/16         Mon 5/30/16			Construction	90 days	Tue 3/22/16	Sun 6/19/16		The second se	
Survey         15 days         Sun 1/17/16         Sun 1/31/16           Acquisition         120 days         Mon 2/1/16         Mon 5/30/16	64,000.00	5	FM 2001 ELEVATED TANK PROJECT				2		
Acquisition 120 days Mon 2/1/16 Mon 5/30/16			Surevying Proposal	15 days	Sat 1/2/16	Sat 1/16/16		(1)-	
Acquisition 120 days Mon 2/1/16 Mon 5/30/16			Survey	15 days	Sun 1/17/16	Sun 1/31/16		*	
			Acquisition	120 days				+	
Engineering Design 90 days Mon 2/1/16 Sat 4/30/16			Engineering Design	90 days	Mon 2/1/16	Sat 4/30/16	·		
Bid Ad/NTP 60 days Sun 5/1/16 Wed 6/29/16								+	

st Note	es Task Name	Duration	Start	Finish	2015 2016 2017
	Construction	365 days	Thu 6/30/16	Thu 6/29/17	FebMarAprMayJun Jul AugSepOctNovDecJanFebMarAprMayJun Jul AugSepOctNovDecJanFebMarAprMayJun Jul AugSepOctN
\$1,355,516.00 6	SH130 WATER MAN PROJECT - City	Line		-119	
	Rd. to Existing Tank, SH 130 @ Hwy 142, Borchert/Mockingbird, Contro Valves, FM 2001				
	Surevying Proposal	15 days	Mon 1/18/16	Mon 2/1/16	
	Survey	30 days	Tue 2/2/16	Wed 3/2/16	-
	Acquisition	150 days	Thu 3/3/16	Sat 7/30/16	And the second se
	Engineering Design	120 days	Thu 3/3/16	Thu 6/30/16	a second s
	Bid Ad/NTP	60 days	Fri 7/1/16	Mon 8/29/16	ALTERNITION-
	Construction	300 days	Fri 9/2/16	Wed 6/28/17	
\$470,400.00 7	SH130 PUMP STATION PROJECT		- and the second		
	Survey	7 days	Mon 4/25/16	Sun 5/1/16	3
	Engineering Design	90 days	Mon 5/2/16	Sat 7/30/16	the second se
	Bid Ad/NTP	60 days	Sun 7/31/16	Wed 9/28/16	The second se
	Construction	270 days	Sun 10/2/16	Wed 6/28/17	+
\$859,186.00 8	SH130/TOWN BRANCH SEWER PRO	JECT			
	Surveying Proposal	15 days	Fri 5/20/16	Fri 6/3/16	
	Survey	30 days	Sat 6/4/16	Sun 7/3/16	anno-
	Acquisition	120 days	Mon 7/4/16	Mon 10/31/16	
	Engineering Design	90 days	Mon 7/4/16	Sat 10/1/16	the second se
	Bid Ad/NTP	60 days	Sun 10/2/16	Wed 11/30/15	Terror and the second s
	Construction	240 days	Mon 12/5/16	Tue 8/1/17	
\$1,891,126.00 9	WATER TRANSMISSION MAIN PROJ				
	Water Plant Transmission Main, N to FM 20 West Transmission Main	alk.			
	Surveying Proposal	17 days	Wed 11/16/16	Fri 12/2/16	
	Survey	30 days	Sat 12/3/16	Sun 1/1/17	Honey,
	Acquisition	120 days	Mon 1/2/17	Mon 5/1/17	
	Engineering Design	90 days	Mon 1/2/17	Sat 4/1/17	Non-sector sector se
	Bid Ad/NTP	60 days	Sun 4/2/17	Wed 5/31/17	
	Construction	180 days	Mon 6/5/17	Fri 12/1/17	